

RIVER CORRIDOR
PUBLIC LAND ASSESSMENT TOOL

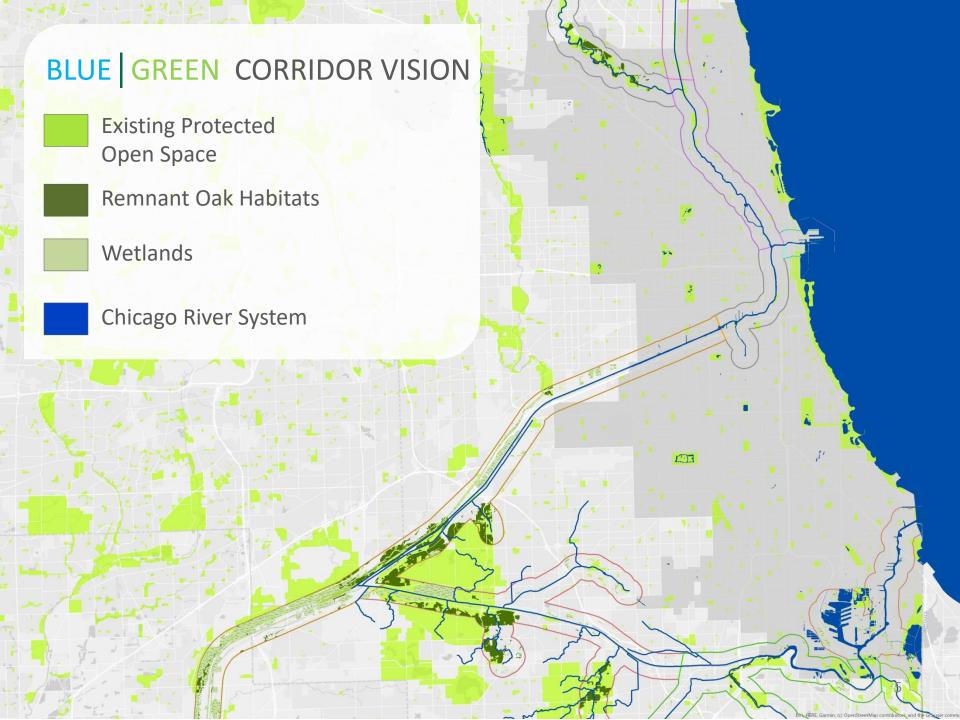


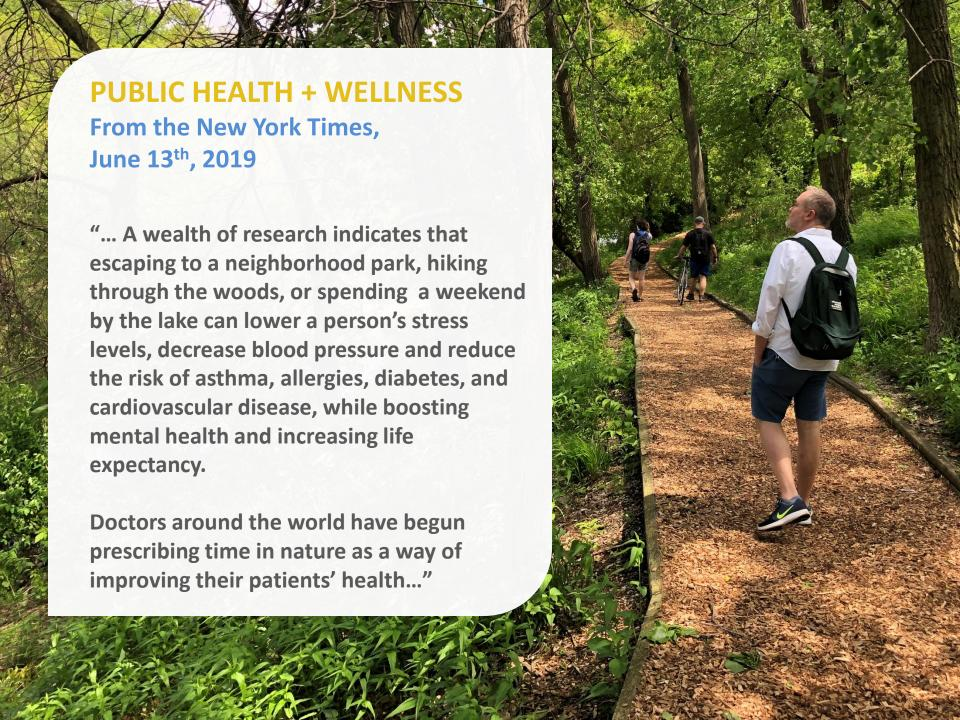


# THE PLA SUPPORTS OUR BROADER BLUE GREEN CORRIDOR VISION

In the face of climate change and pressure from a rapidly urbanizing context, the protection and enhancement of a blue/green corridor is essential to the future health of the region. The core principles of the corridor are to:

- 1. Expand recreational access for people.
- 2. Improve and increase habitat for native wildlife.
- 3. Allow for the unobstructed movement of wildlife.





#### WHAT DATA WAS USED TO FORM THE PLA?

LAND CHARACTER
(PARCELS, LAND USE,
PROPERTY OWNERSHIP)

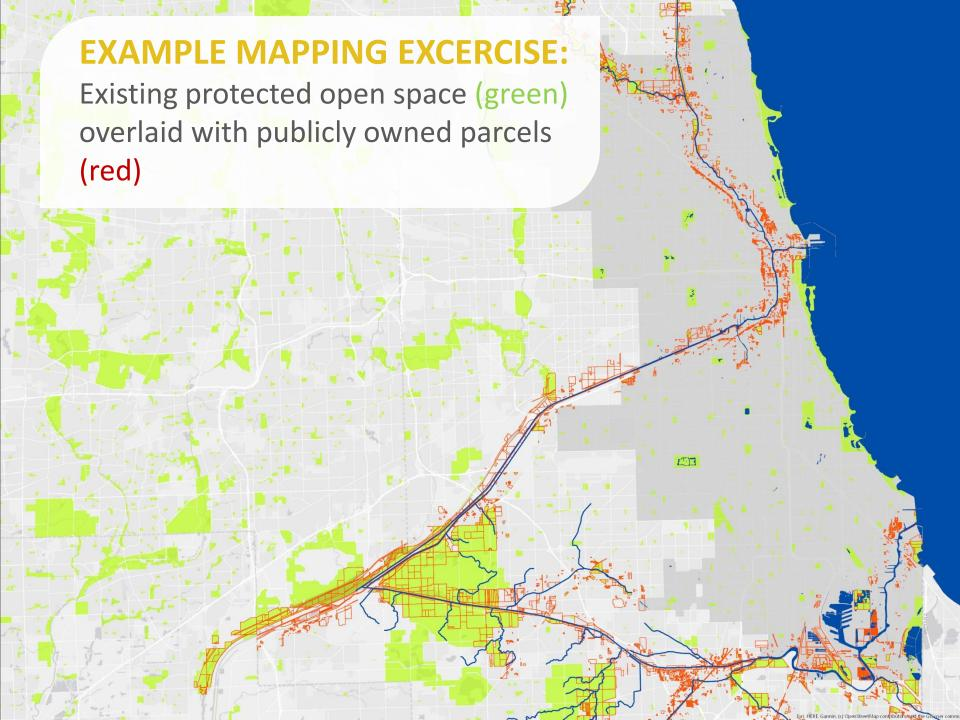
## PUBLIC LAND ASSESSMENT MAP

#### **ENVIRONMENT**

(FEMA, SOILS, TREE COVER, SHORELINE TYPE, CHICAGO WILDERNESS)

**RECREATION + ACCESS** 

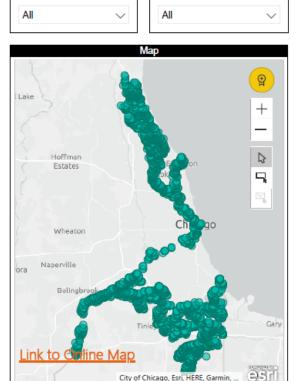
(TRAILS, WATERWAY LAUNCHES, AMENITIES)



#### **PLA DASHBOARD – PROVIDES RIVER STATISTICS:**

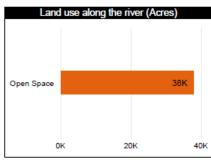


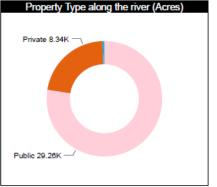




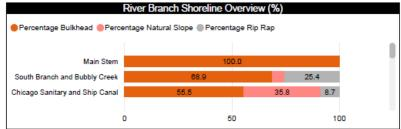
City of Chicago, Esri, HERE, Garmin, .

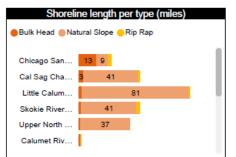






Additional Parcel Details					
Owner	Pin No.	Type of Soil	Easement	Drainage	^
04-05-43 LLC	1,608,100,004.00	Unclassified	N/A	N/A	
ABACA WILLOW HILLS	2,305,400,003.00	Unclassified	N/A	N/A	
ALESSANDRO MELZI & MIHAELA TIGU	1,627,204,005.00	Unclassified	N/A	N/A	
ALLEY	2,811,214,043.00	Unclassified	N/A	N/A	~
ALLEY	2,811,214,044.00	Unclassified	N/A	N/A	,







Parcel Area (Acres)
07 770 07
37,778.87
•

River Branch

Total Shoreline Length (miles) 297.74

Property Type

Existing Trail Length (miles) 196.82

Planned Trail Length (miles) 80.81

Programmed Trail Length (miles) 1.35

Unknown Trail Length (miles) 1.80

#### PLA DASHBOARD EXAMPLE RIVER STATISTICS:

48% of the 536 miles of shoreline is publicly owned

75% of the 536 miles of shoreline has a natural edge

Over 37,000 acres of open space are located within a 1/2 mile of the Chicago River system

76% of which is public land

140 miles of this public property has a natural river edge

# EXAMPLE ON THE GROUND PROJECT BASED ON PLA:

MAPPING CRITICAL UN-PROTECTED HABITAT

**SANDY SOILS** 

FOR TURTLE NESTING

NATURAL

RIVER EDGE

OPEN SPACE SCALE





#### **PATNERSHIPS - WE WANT TO WORK WITH YOU!**

### COMING SOON to chicagoriver.org

