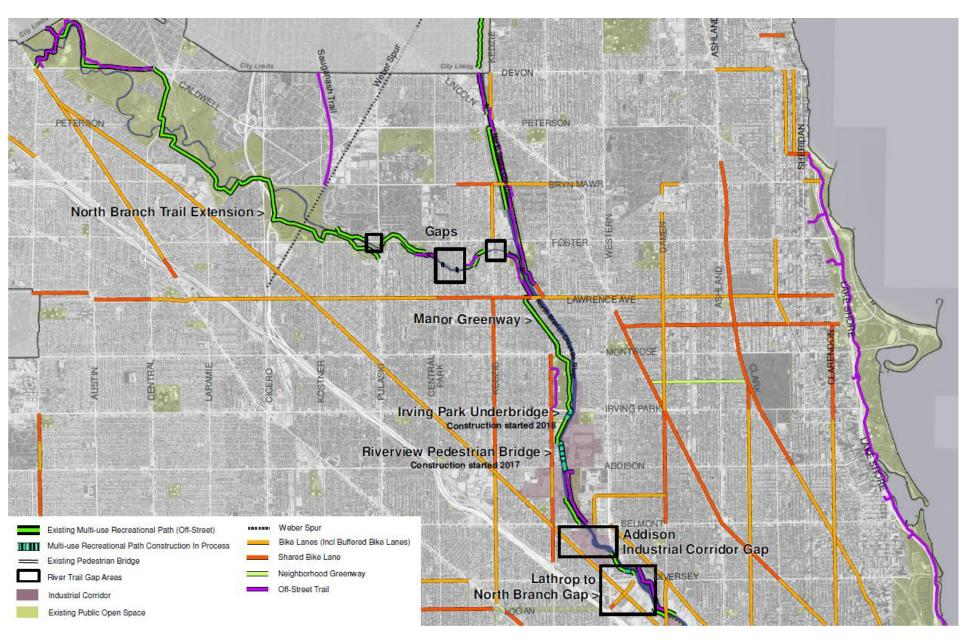
River and Ecology: Trails

North Branch/North Shore Channel: Reach 1



• 2019 IDOT Statewide Planning Grant Chicago River Edge Access Study

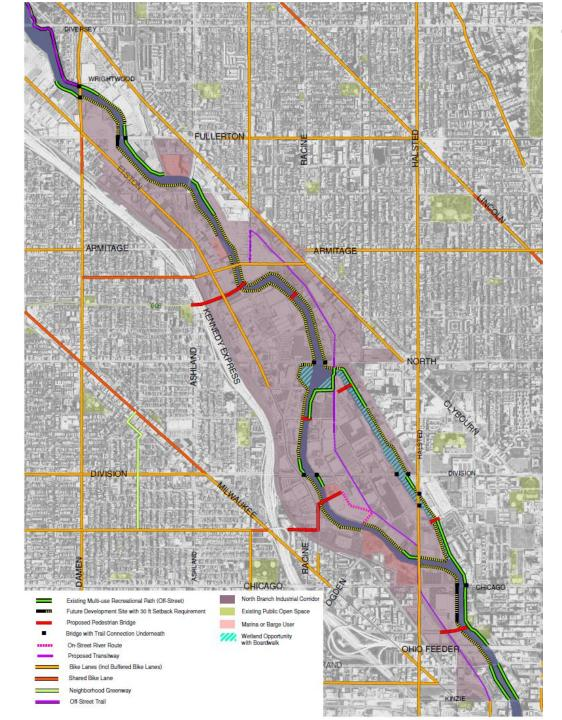
(Active Transportation Alliance) up to date inventory, overview, and categorization of current bridge and river edge conditions to support trail access to and along the Chicago River. This will result in a recommended program for future trail projects or additional planning studies.

Belmont Ave to Lathrop Homes

(Active Transportation Alliance) walk audit and assessment of trail connection

Alderman Samantha Nugent

Interest to establish a trail connection on North Branch in Albany Park



Chicago River: Reach 2

• Wild Mile

Implementation plan to reclaim North Branch Canal for nature and for the community







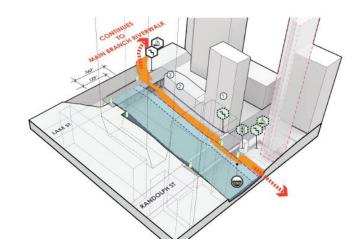
Chicago River Main Branch: Reach 3

• Upper Wacker Drive / Riverwalk

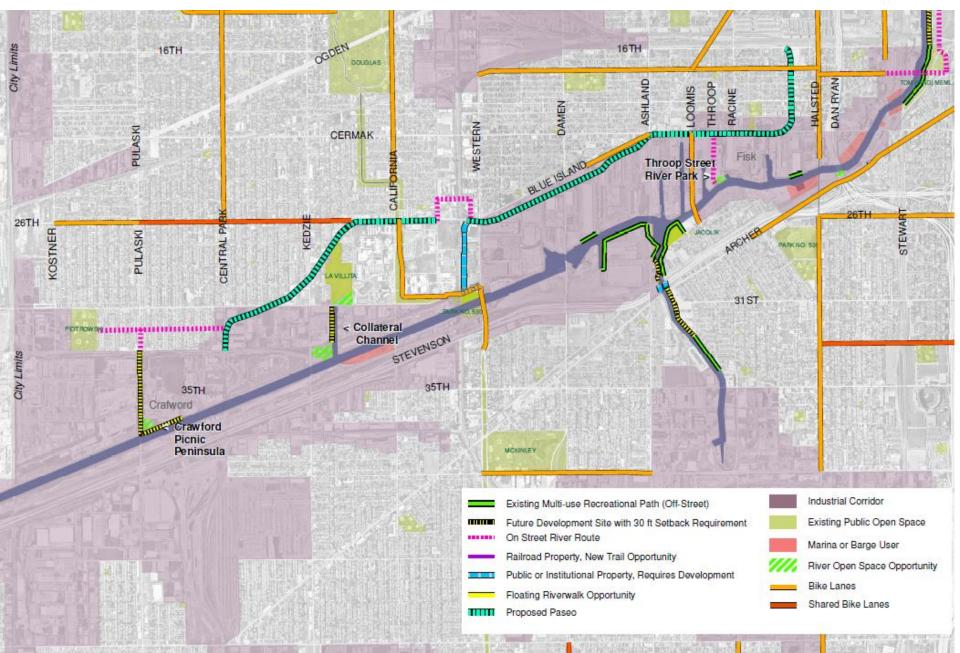
(Active Transportation Alliance) developing concepts for riverwalk on-street connections in the Loop



CDOT Riverwalk Extension Study



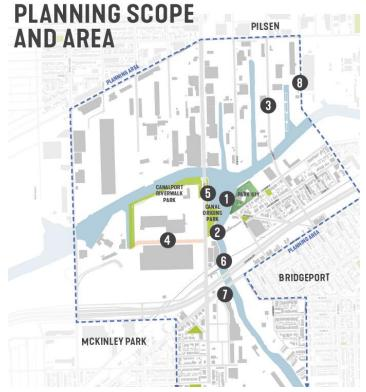
South Branch/Sanitary & Ship Canal: Reach 4



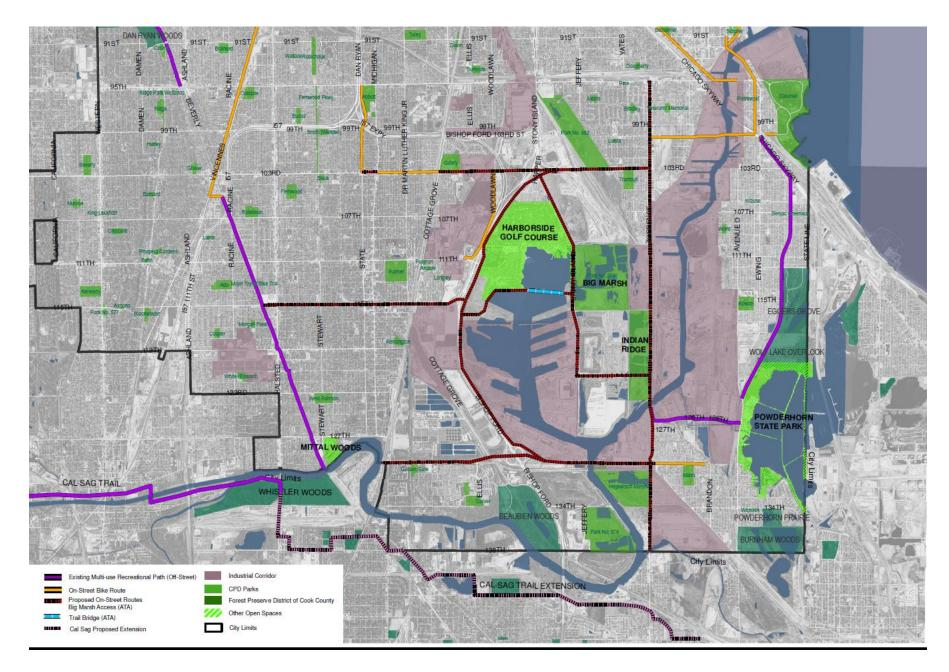
• 2019 IDOT Statewide Planning Grant

Access Improvements to South Branch Parks

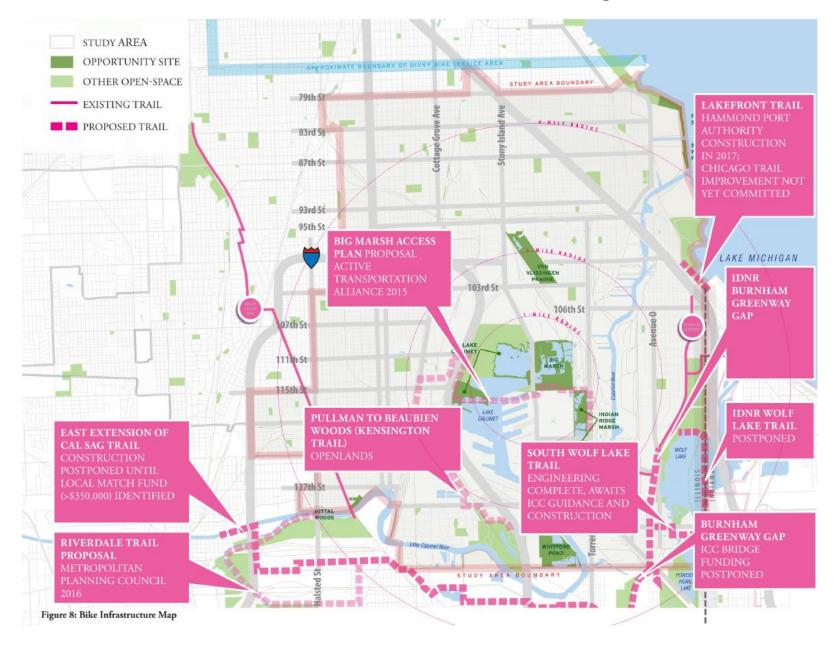
(South Branch PAC) implementation plan for a range of access improvements that connect local parks and its adjacent neighborhoods.



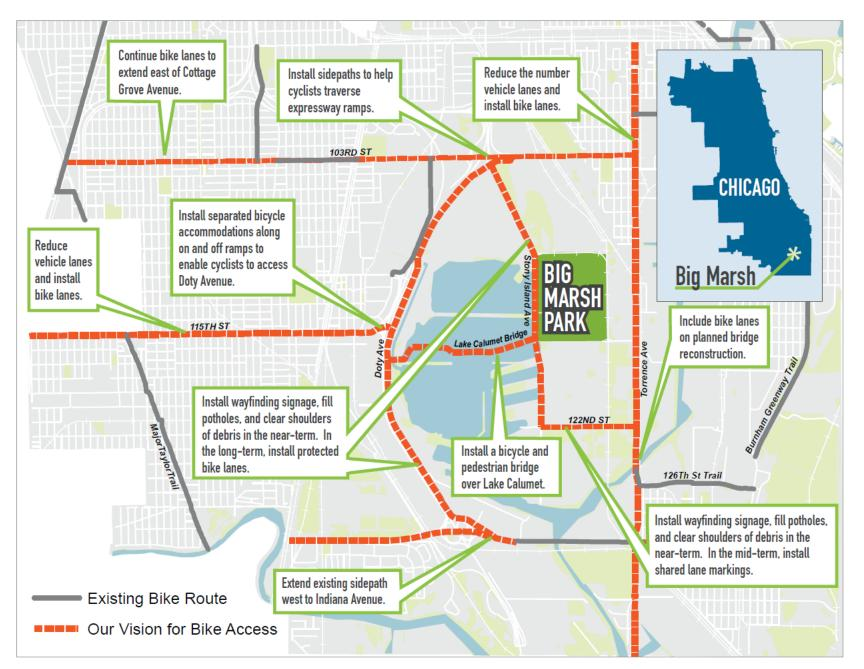
Calumet: Reach 5



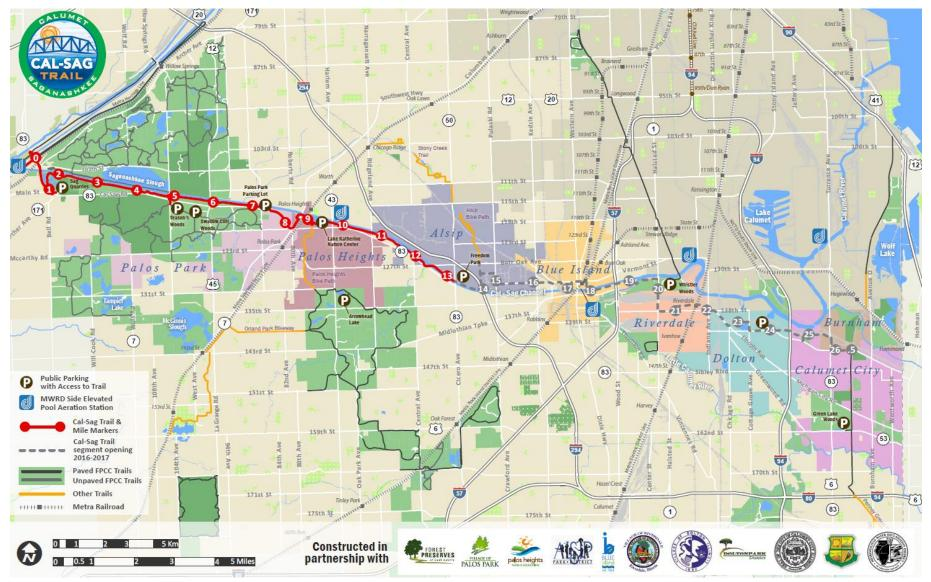
Southeast Chicago Area Wide Plan, 2017




Big Marsh Access Action Plan, Active Transportation Alliance, 2015

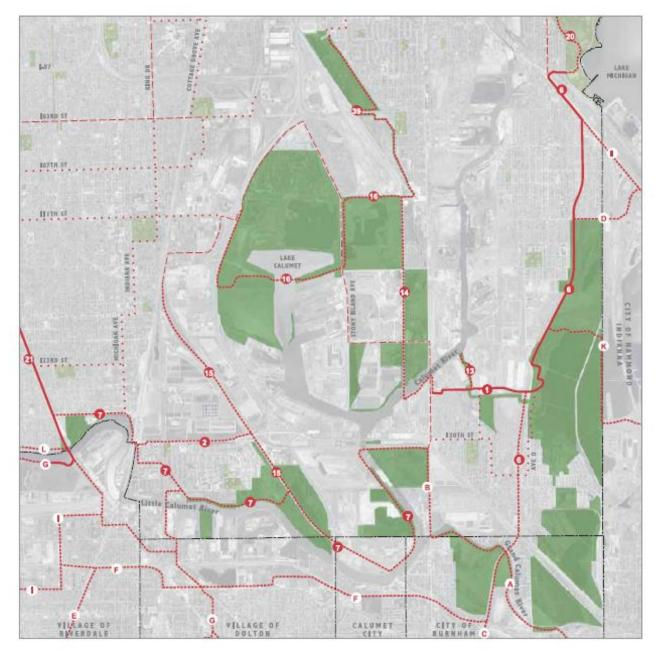


Cal Sag Bike Trail





Calumet Open Space Reserve Maps







Proposed Trail



5 Miles