# 5<sup>th</sup> Ward Community Meeting

Updates from CDOT on Proposed Transportation Changes in Support of the Obama Presidential Center

May 7th, 2018





## Proposed Roadway Closures

South Shore Drive





where Midway meets Stony

#### Improvement Overview

South Shore Drive

111 2 11 C 19 167 SIZE IL CUTAT COM Improve LSD, Hayes & intersections to Construct underpass to Children's accommodate Hospital ā improve neighborhood Widen 59th Street diverted traffic and access to Lakefront Sard Street Beach Inlet Bridge provide underpasses 1000 IN D. W. FILLEN and signals to cross ELEASTER STREAMER TRANSPORT Hayes CLEV-MILLY Lake Shore Drive Improve intersection Construct underpass to Driving Ram Richards Drive 57th Street Beach improve operations on Jeffery Improve Stony Island THE PATTO S. P. CHARLES MET. balancing needs for people Reconfigure Cornell and Stony 65<sup>th</sup> Jackson Park Golf Course walking, driving, taking Museum o to 67<sup>th</sup> to accommodate closure of ience and TEREDERE STUDIES 10.0 transit, biking, and parking 57th separate northbound Cornell Obam Cornell Driv Fr Tuble Presidentia Center Reconfigure traffic flow and South Side YMCA improve safety in the area a-Electr

# Pedestrian and Bike Improvements



#### Legend

Existing Signalized Crossing

New/Improved Signalized Crossing

# Pedestrian and Bike Improvements



#### Legend

Existing Signalized Crossing

New/Improved Signalized Crossing

> New Pedestrian Refuge Island

New Curb Extensions

# Pedestrian and Bike Improvements



#### Legend

Existing Signalized Crossing

New/Improved Signalized Crossing

> New Pedestrian Refuge Island

New Curb Extensions

 $\sim$ 

Existing Trail

 $\langle = \rangle$ 

Existing Underpass

New or Improved Trail

Proposed Underpass

# **S. Hayes Drive** S. Stony Island Avenue to S. Lake Shore Drive

Statue of the Republic ("The Golden Lady")

Hayes Drive

Jackson Park Golf Course

Õ

Hyde Park

Academ High School

FRIE FM DE

FREEPRAR D 8

63rd Street

South Side YMCA sland

Stony

Richards Drive

Lake Shore Drive

# Contracting

- Planning work led by a 50/50 joint venture with a local African American-owned engineering firm; 60% M/WBE
- Construction contracts will include aggressive goals
  - State and local funds: exceed 26% MBE and 6% WBE
  - Federal funds: exceed State's goals of 22.7% DBE
- Host community-based networking for primes and local subs
- Support for local subcontractors to achieve M/W/DBE certification
- Mandatory construction pre-bid meetings for primes

# Workforce

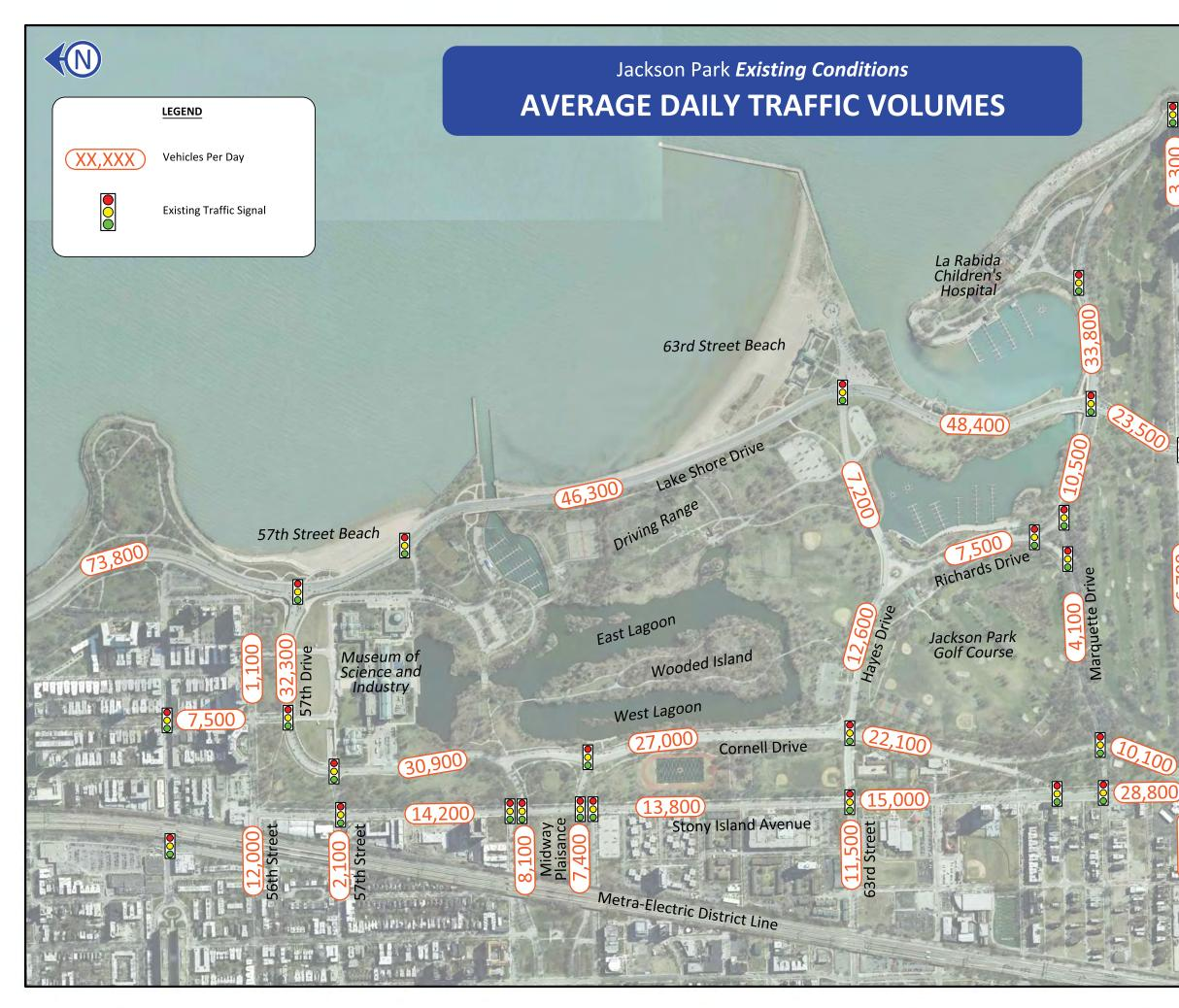
- Proposed workforce requirements, dependent on funding sources
  - State and local funds: 50% of total hours worked by persons on the construction site to be performed by city residents, and at least 15% by project-area residents
  - Federal funds: at least 20% of individuals hired from socioeconomically disadvantaged areas as defined by census tract
- Chicago Cook Workforce Partnership to assist with referrals to training and job placement opportunities
  - Establish an intake center within the 5th Ward
  - Resource and opportunity fairs to reach potential applicants
- Require prime contractor(s) to host multiple hiring events
- Coordination with the Obama Foundation to maximize opportunities
- Active monitoring of contractor compliance; failures penalized

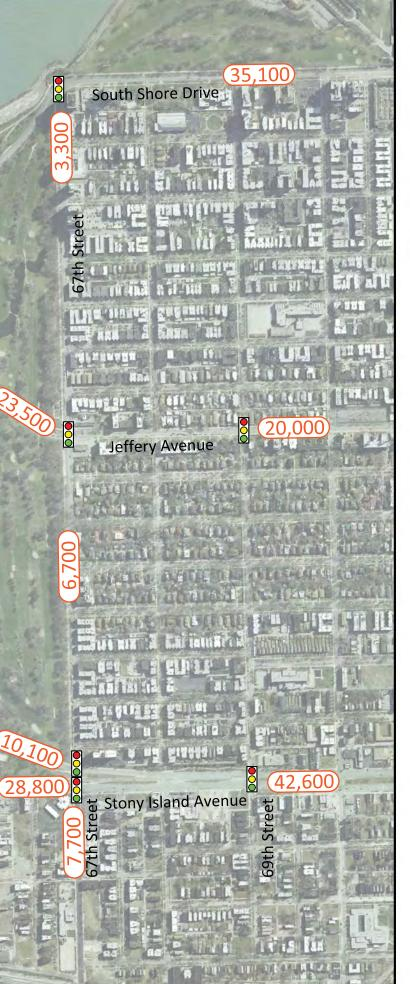
# For more information please visit:

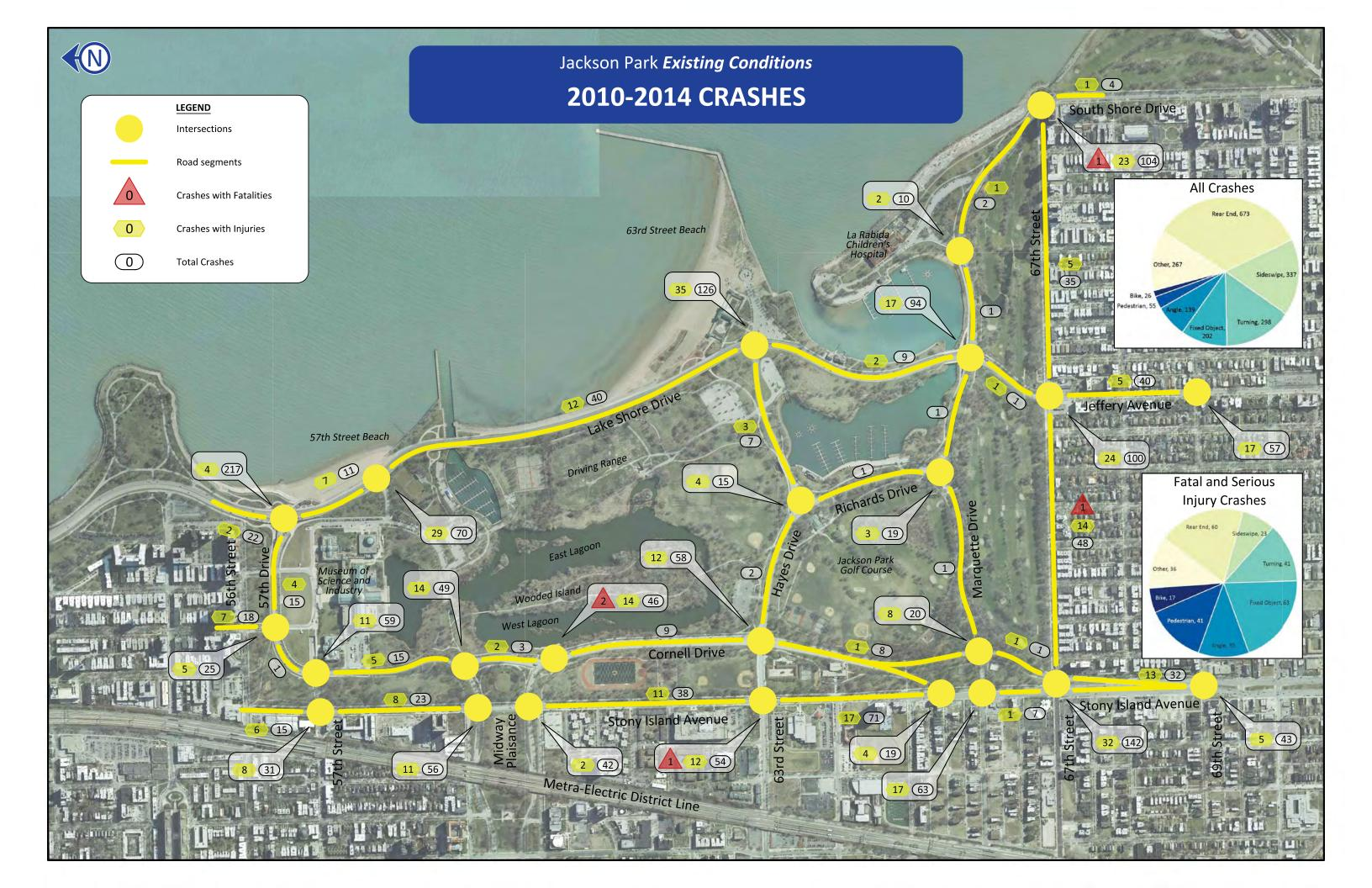
www.cityofchicago.org/opc

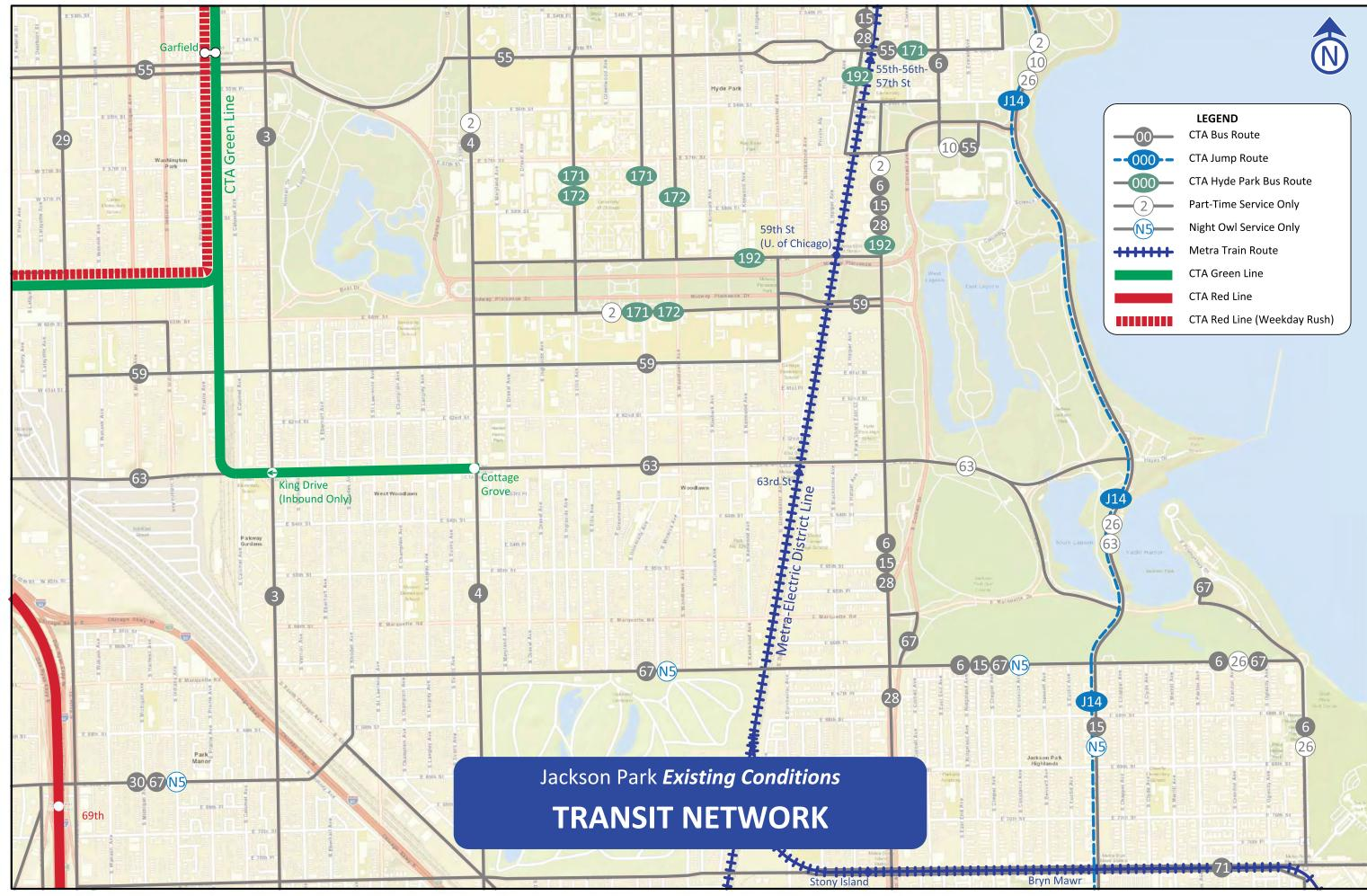
\*Photos provided in presentation are by C\*NECT



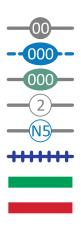


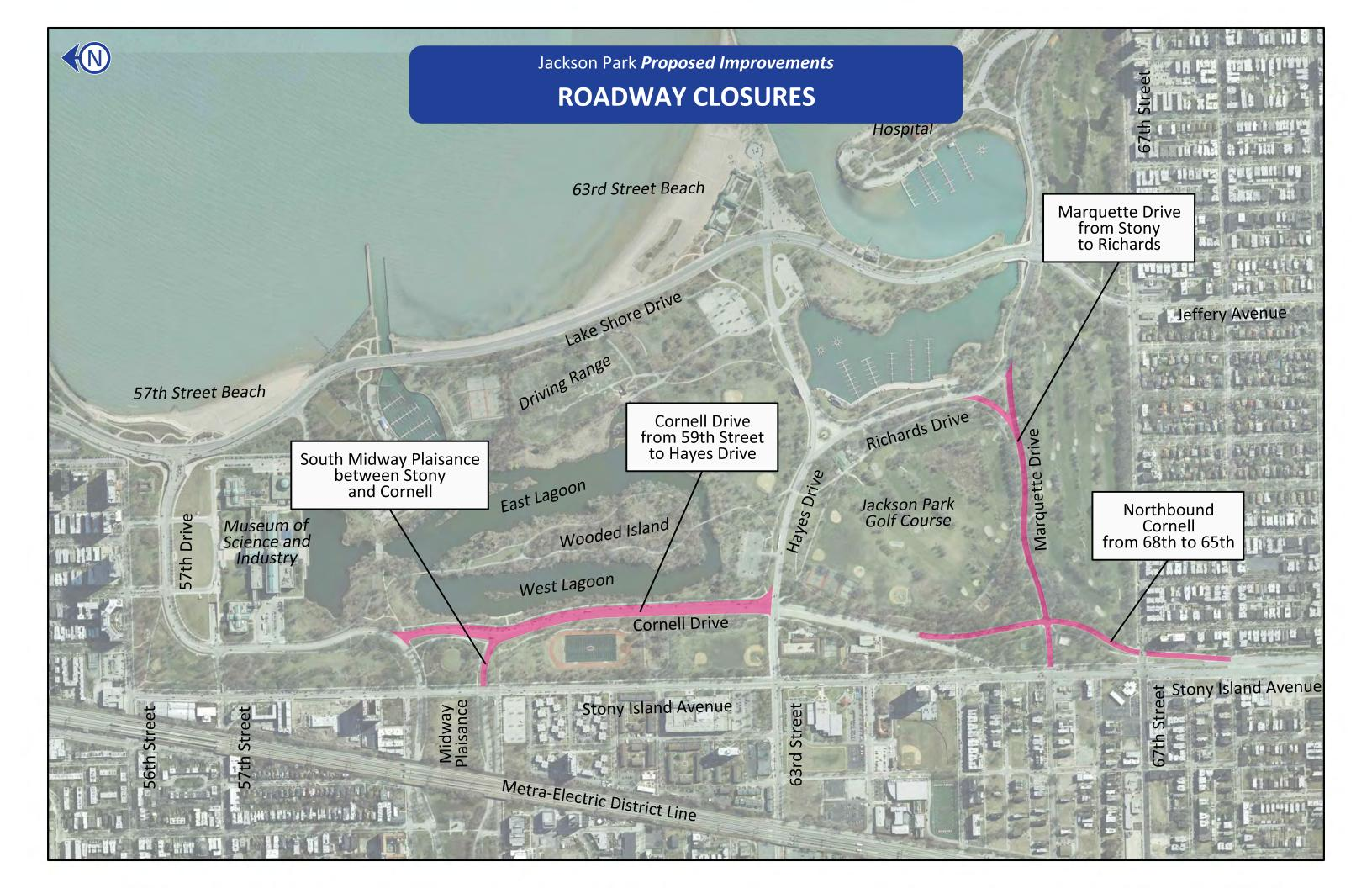




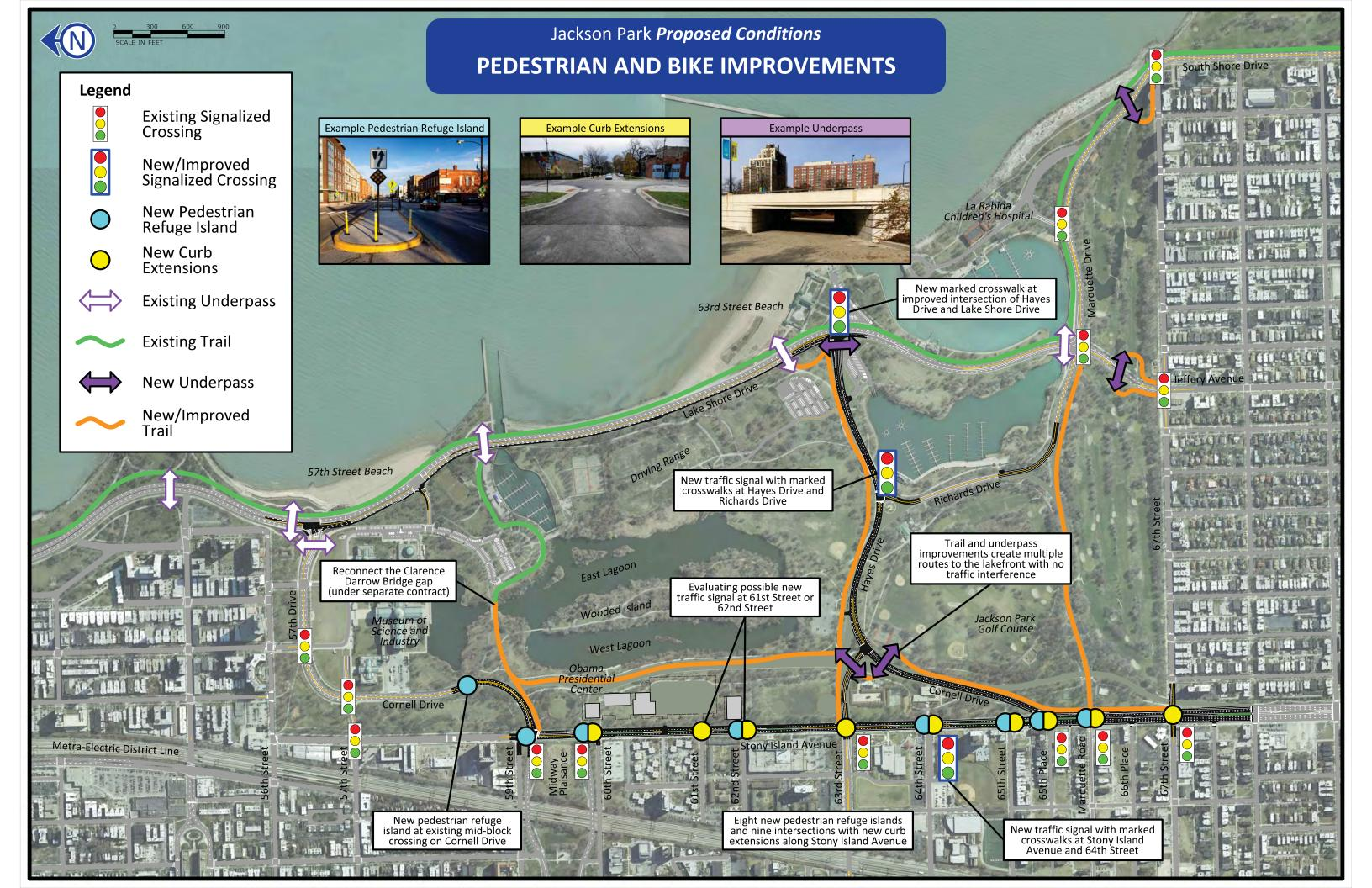














## Jackson Park **Proposed Conditions NET PARKLAND FROM CHANGES TO TRANSPORTATION USE**

and the second	all contractions
Legend	
Roadway to OPC Site	+3.7 Ac
Roadway to Park Use	+8.0 Ac
Parkland to Road Use	-6.0 Ac
Museum/Athletic Buildings	-1.0 Ac
Net Parkland Gain	+4.7 Ac

Laskskask's sesser E. IseHall

HAR HAR SAN

- TTREE

Metra-Electric District Line

IN P

IT

19

57th Street Beach

Museum of Science and

dustry

**OPC Site Boundary** 

57th Drive

63rd Street Beach

Lake Shore Drive

East Lagoon

West Lagoon

Wooded Island

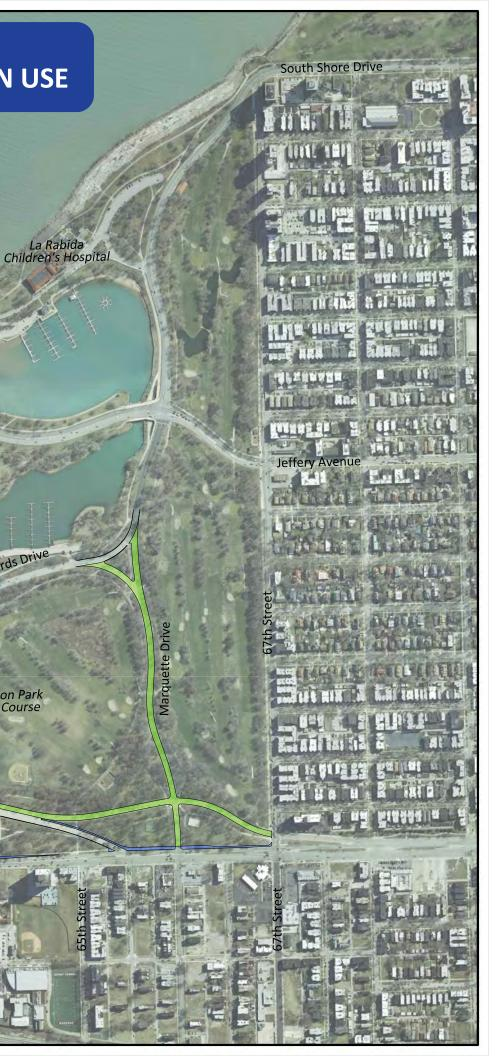
**Cornell Drive** 

Jackson Park Golf Course

Richards Drive

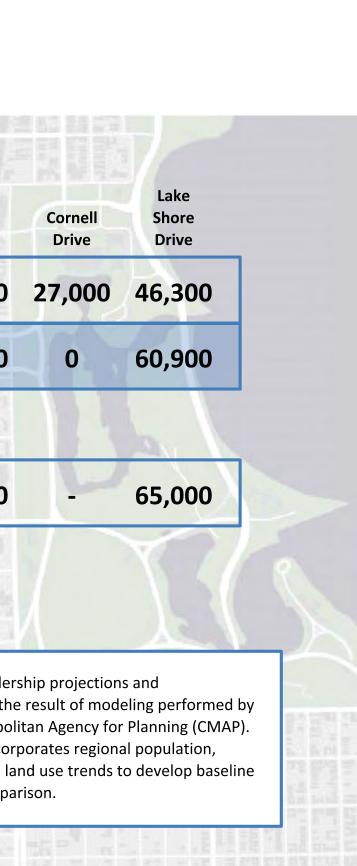






### Jackson Park *Proposed Conditions* PROJECTED TRAFFIC REDISTRIBUTION OF CORNELL DRIVE FROM 63<sup>®</sup> TO 60<sup>™</sup>

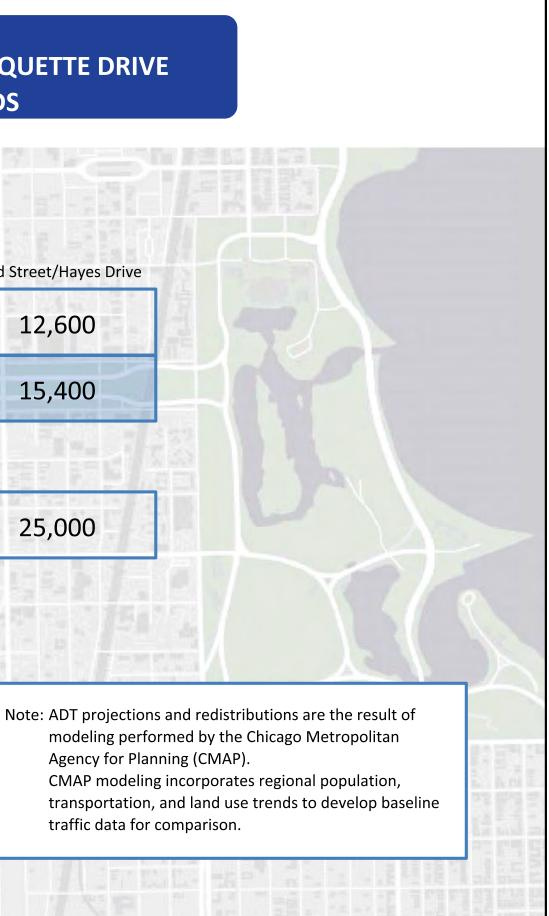
Dan Byan			Cottage		-St k
Dan Ryan Expressway	State Street	Dr. MLK Jr. Drive	Grove	Woodlawn Avenue	Stony Island Avenue
314,600	4,300	11,100	18,400	3,500	13,800
318,100	4,800	11,800	19,600	4,200	19,200
- 3	18,000	12,400	25,000	10,000	30,000
raffic					
CTA Red Line	Metra Electric District Line			Note: AD	T and Transit Rider
137,500	122,400			rec the	distributions are the Chicago Metropol 1AP modeling incor
151,500	118,600			tra	nsportation, and la ffic data for compa
	314,600 318,100 	314,600 4,300 318,100 4,800 - 18,000 raffic CTA Red Line Metra Electric District Line 137,500 122,400	314,600 4,300 11,100 318,100 4,800 11,800 - 18,000 12,400 raffic CTA Red Line Metra Electric District Line 137,500 122,400	314,600 4,300 11,100 18,400   318,100 4,800 11,800 19,600   - 18,000 12,400 25,000   raffic   CTA Red Line Metra Electric District Line   137,500 122,400 122,400	314,600 4,300 11,100 18,400 3,500   318,100 4,800 11,800 19,600 4,200   - 18,000 12,400 25,000 10,000   raffic   CTA Red Line Metra Electric District Line   137,500 122,400 Note: AD red the CM red



## Jackson Park **Proposed Conditions** PROJECTED TRAFFIC REDISTRIBUTION OF MARQUETTE DRIVE FROM STONY ISLAND TO RICHARDS

2016 Existing ADT	4,100	6,700	12,600
2040 Projected ADT with Improvements	0	8,700	15,400
with Improvements		0,700	13,400
Life.		T 27 44	
Maximum Capacity			

Agency for Planning (CMAP). traffic data for comparison.





# Jackson Park *Proposed Conditions* **RUSH HOUR TRAVEL TIMES**







#### Northbound 67th/Stony to 56th/Stony

Morning: 1.3 minutes faster Evening: 0.3 minutes faster

#### Southbound 56th/Stony to 67th/Stony

Morning: 0.5 minutes faster Evening: 2.0 minutes faster

#### LEGEND

**Existing Travel Route** 

Future Travel Route

63rd Street Beach

La Rabida Children's Hospital

67th Street



# Jackson Park **Proposed Conditions RUSH HOUR TRAVEL TIMES**







#### Northbound Midway/Stony to 57th/LSD

Morning: 1.4 minutes faster Evening: 1.1 minutes faster

#### Southbound Midway/Stony to 67th/Stony

No Change Morning: 0.8 minutes faster Evening:

#### LEGEND

**Existing Travel Route** 

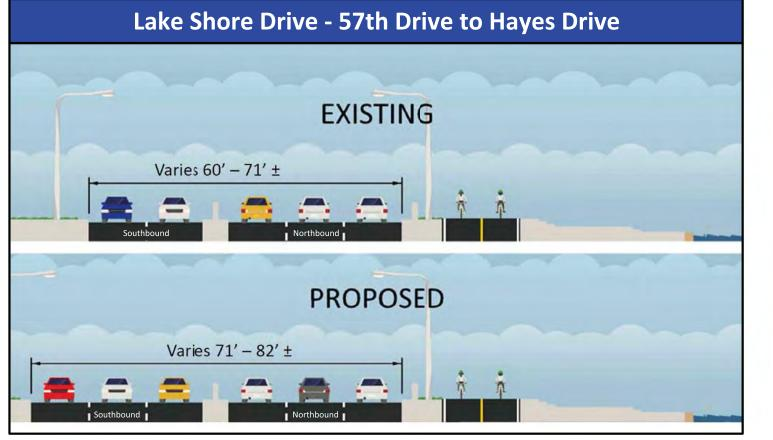
Future Travel Route

63rd Street Beach



67th Street ore Drive

## Jackson Park **Proposed Conditions TYPICAL CROSS SECTIONS**









# 38' ± 11 **Cornell Drive**