# **1998 Annual Report**

# Bryn Mawr/Broadway Redevelopment Project Area



# Pursuant to Mayor's Executive Order 97-2

JUNE 30, 1999



City of Chicago Richard M. Daley, Mayor

Department of Planning and Development

Christopher R. Hill Commissioner

121 North LaSalle Street Chicago, Illinois 60602 (312) 744-4190 (312) 744-2271 (FAX) http://www.ci.chi.il.us June 30, 1999

The Honorable Mayor Richard M. Daley, Members of the City Council, and Citizens of the City of Chicago City of Chicago 121 N. LaSalle Street Chicago, Illinois 60602

Ladies and Gentlemen:

The attached information for the Bryn Mawr/Broadway Redevelopment Project Area, along with 63 other individual reports, is presented pursuant to the Mayoral Executive Order 97-2 (Executive Order) regarding annual reporting on the City's tax increment financing (TIF) districts. The City's TIF program has been used to finance neighborhood and downtown improvements, leverage private investment, and create and retain jobs throughout Chicago.

Pursuant to the Executive Order, the Annual Report, presented in the form of the attached, will be filed with the City Clerk for transmittal to the City Council and be distributed in accordance with the Executive Order.

Sincerely,

Christopher R. Hill Commissioner Department of Planning and Development

hatall

Walter K. Knorr Chief Financial Officer





# **URENST & YOUNG LLP**

 Suite 400
 111 North Canal Chicago, Illinois 60606 ■ Phone: 312 879 2000

June 30, 1999

Mr. Christopher R. Hill Commissioner Department of Planning and Development 121 N. LaSalle St. Chicago, Illinois 60602

Commissioner Hill:

Enclosed is the required annual report for the Bryn Mawr/Broadway Redevelopment Project Area, which we compiled at the direction of the Department of Planning and Development pursuant to the Mayor's Executive Order 97-2. The contents are based on information provided to us by the Chicago Departments of Planning and Development, Finance, and Law Department. We have not audited, verified, or applied agreed upon procedures to the data contained in this report. Therefore, we express no opinion on its accuracy or completeness.

The report includes the City's data methodology and interpretation of Executive Order 97-2 in addition to required information. The tables in this report use the same lettering system as the Executive Order in order to allow the reader to locate needed information quickly.

It has been a pleasure to work with representatives from the Department of Planning and Development and other City departments.

Very truly yours, Ernet + Young LLP

Ernst & Young LLP

-

Second Contract

1

#### TABLE OF CONTENTS

# ANNUAL REPORT - BRYN MAWR/BROADWAY REDEVELOPMENT PROJECT AREA IN COMPLIANCE WITH SECTION (4) OF THE MAYOR'S EXECUTIVE ORDER 97-2

PURPOSE OF REPORT	1
METHODOLOGY	1
(a) GENERAL DESCRIPTION	7
(b) DATE OF DESIGNATION AND TERMINATION	8
(c) COPY OF REDEVELOPMENT PLAN	8
(d) DESCRIPTION OF INTERGOVERNMENTAL AND REDEVELOPMENT AGREEMENTS	8
(e) DESCRIPTION OF TIF PROJECT(S)	9
(f) DESCRIPTION OF TIF DEBT INSTRUMENTS	10
(g) DESCRIPTION OF CITY CONTRACTS	11
(h) SUMMARY OF PRIVATE AND PUBLIC INVESTMENT ACTIVITY	12
(i) DESCRIPTION OF PROPERTY TRANSACTIONS	13
(j) FINANCIAL SUMMARY PREPARED BY THE CITY COMPTROLLER	14
(k) DESCRIPTION OF TAX RECEIPTS AND ASSESSMENT INCREMENTS	15
(I) CERTAIN CONTRACTS OF TIF CONSULTANTS	16
(m) COMPLIANCE STATEMENT PREPARED BY AN INDEPENDENT PUBLIC ACCOUNTANT	17
ATTACHMENT - REDEVELOPMENT PLAN	18

#### Purpose of Report:

The purpose of the Annual Report for the Bryn Mawr/Broadway Redevelopment Project Area (Report) is to provide information regarding the City of Chicago (City) tax increment financing (TIF) districts in existence on December 31, 1998, as required by the Mayor's Executive Order 97-2 (Executive Order). This Report covers the Bryn Mawr/Broadway Redevelopment Project Area (Project Area).

### Methodology:

In the process of providing information about the Project Area, care was taken to follow the organization of the Executive Order to allow the reader to locate needed information in an efficient manner. The Report reflects only TIF economic activity during 1998, also referred to in this report as "the prior calendar year." As outlined below, several assumptions were made concerning certain required information.

### (a) General Description

The general boundaries of the Project Area are described and illustrated in a map. However, in order to provide ease of reading, only major boundary streets are identified. For exact boundaries, the interested reader should consult the legal description of the Project Area boundaries found in the Redevelopment Plan (Attachment).

### (b) Date of Designation and Termination

For purposes of this Report, the date of termination is assumed to occur 23 years from the date of designation, the maximum duration currently allowed under the Tax Increment Allocation Redevelopment Act.

### (c) Copy of Redevelopment Plan

The Redevelopment Plan, as amended (if applicable), for the Project Area is provided as the Attachment at the end of the Report.

### (d) Description of Intergovernmental and Redevelopment Agreements

Table D describes agreements related to the Project Area which are either intergovernmental agreements between the City and another public entity or redevelopment agreements between the City and private sector entities interested in redeveloping all or a portion of the Project Area. The date of recording of agreements executed by the City in 1998 and filed with the Cook County Recorder of Deeds is included in Table D (if applicable).

### (e) Description of TIF Projects

Table E describes each TIF project in the Project Area that has already received approval by the Community Development Commission, and which received TIF financing during 1998. Those projects in discussion, pre-proposal stage with a developer, or being reviewed by Community Development Commission staff are not "projects" for purposes of the Report. The amount budgeted for project costs and the estimated timetable were obtained from the Project Area's intergovernmental or redevelopment agreements, if such agreements exist. Table E specifically notes:

- 1) the nature of the project;
- 2) the budgeted project cost and the amount of TIF assistance allocated to the project;
- 3) the estimated timetable and a statement of any change in the estimate during the prior calendar year;
- 4) total City tax increment project expenditures during the prior calendar year and total City tax increment project expenditures to date;
- 5) a description of all TIF financing, including type, date, terms, amount, project recipient, and purpose of project financing.

### (f) Description of all TIF Debt Instruments

Table F describes all TIF debt instruments related to the Project Area in 1998. It should be noted that debt instruments issued without a security pledge of incremental taxes or direct payments from incremental taxes for principal and interest are not included in Table F, as such instruments do not qualify as TIF debt instruments as defined by the Executive Order. Table F includes:

- 1) the principal dollar amount of TIF debt instruments;
- 2) the date, dollar amount, interest rate, and security of each sale of TIF debt instruments and type of instrument sold;
- 3) the underwriters and trustees of each sale;
- 4) the amount of interest paid from tax increment during the prior calendar year (1998);
- 5) the amount of principal paid from tax increment during the prior calendar year (1998).

#### (g) Description of City Contracts

Table G provides a description of City contracts related to the Project Area, executed or in effect during 1998 and paid with incremental tax revenues. In addition, the date, names of all contracting parties, purpose, amount of compensation, and percentage of compensation paid is included in the table. Table G does not apply to any contract or contract expenditure reported under (e)(5) of Section 4 of the Executive Order.

City contracts related to the Project Area are defined as those contracts paid from TIF funds, not related to a specific TIF project, and not elsewhere reported. Items include, but are not limited to, payments for work done to acquire, dispose of, or lease property within a Project Area, or payments to appraisers, surveyors, consultants, marketing agents, and other professionals. These services may affect more than one project in a Project Area and are not otherwise reported. Table G does not report such noncontractual cost items as Recorder of Deeds filing fees, postage, telephone service, etc. City contracts include term agreements which are city-wide, multi-year contracts that provide goods or services for various City departments.

#### (h) Summary of Private and Public Investment Activity

Table H describes each TIF project in the Project Area that has been executed through an intergovernmental or redevelopment agreement in 1998, or that has been approved by the Community Development Commission in 1998.

To the extent this information is available to the Commissioner of Planning and Development on a completed project basis, the table provides a summary of private investment activity, job creation, and job retention within the Project Area and a summary for each TIF project within the Project Area.

Table H contains the final ratio of private/public investment for each TIF project. The private investment activity reported includes data from the intergovernmental or redevelopment agreement(s) and any additional data available to the Commissioner of Planning and Development. Other private investment activity is estimated based on the best information available to the Commissioner of Planning and Development.

### (i) Description of Property Transactions

Information regarding property transactions is provided in Table I to the extent the City took or divested title to real property or was a lessor or lessee of real property within the Project Area. Specifically, the Executive Order requires descriptions of the following property transactions occurring within the Project Area during 1998:

- every property acquisition by the City through expenditure of TIF funds, including the location, type and size of property, name of the transferor, date of transaction, the compensation paid, and a statement whether the property was acquired by purchase or by eminent domain;
- 2) every property transfer by the City as part of the redevelopment plan for the Project Area, including the location, type and size of property, name of the transferee, date of transaction, and the compensation paid;
- 3) every lease of real property to the City if the rental payments are to be made from TIF funds. Information shall include the location, type and size of property, name of lessor, date of transaction, duration of lease, purpose of rental, and the rental amount;

- 4) every lease of real property by the City to any other person as part of the redevelopment plan for the Project Area. Information shall include the location, type and size of property, name of lessor, date of transaction, duration of lease, purpose of rental, and the rental amount.
- (j) Financial Summary Prepared by the City Comptroller

Section (j) provides a 1998 financial summary for the Project Area audited by an independent certified public accounting firm. These statements were prepared in accordance with generally accepted accounting principles. These statements include:

- 1) the balance in the fund for the Project Area at the beginning of the prior calendar year;
- 2) cash receipts by source and transfers deposited into the fund during the prior calendar year;
- 3) transfer credits into the fund for the Project Area during the prior calendar year;
- 4) expenditures and transfers from the fund, by statutory category, for the Project Area during the prior calendar year;
- 5) the balance in the fund for the Project Area at the conclusion of the prior calendar year.

(k) Description of Tax Receipts and Assessment Increments

Table K provides the required statement of tax receipts and assessment increments for the Project Area as outlined in the Executive Order. The amount of incremental property tax equals the incremental EAV from the prior year multiplied by the applicable property tax rates. Actual receipts may vary due to delinquencies, sale of prior years' taxes, and payment of delinquencies. See the financial report for actual receipts. Table K provides the following information:

1) for a sales tax Project Area, the municipal sales tax increment and state sales tax increment deposited in the fund during the prior calendar year;

- 2) for a utility tax Project Area, the municipal utility tax increment and the net state utility tax increment amount deposited in the special allocation fund during the prior calendar year;
- 3) for a property tax Project Area, (A) the total initial equalized assessed value of property within the Project Area as of the date of designation of the area, and (B) the total equalized assessed value of property within the Project Area as of the most recent property tax year;
- 4) the dollar amount of property taxes on property within the Project Area attributable to the difference between items (3)(A) and (3)(B) above.

All terms used in Table K relating to increment amounts and equalized assessed value (EAV) are construed as in Section 9 of the Illinois Tax Increment Allocation and Redevelopment Act or the Illinois Industrial Jobs Recovery Law. Unless otherwise noted, the EAV and property tax information were obtained from the Cook County Clerk's Office. All sales tax information was obtained from the City of Chicago.

### (l) Certain Contracts of TIF Consultants

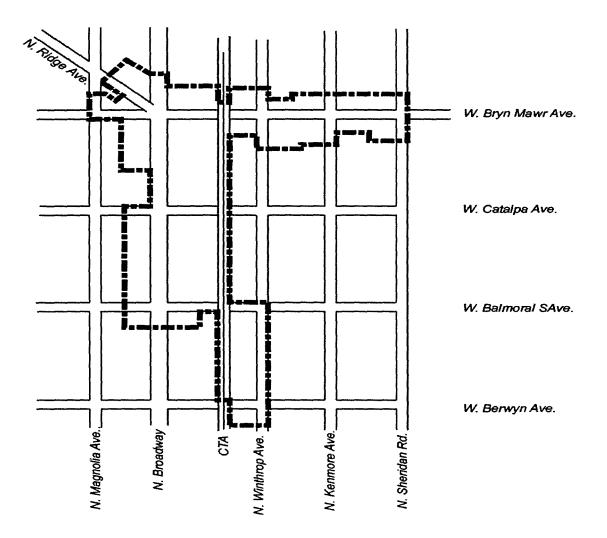
Table L provides information about contracts, if any, between the TIF consultant who was paid by the City for assisting to establish the Project Area and paid by any entity that has received or is currently receiving payments financed by tax increment revenues from the Project Area. The contents of Table L are based on responses to a mail survey. This survey was sent to every consultant who has prepared at least one redevelopment plan for the establishment of a redevelopment project area within the City in 1998. The Executive Order specifically applies to contracts that the City's tax increment advisors or consultants, if any, have entered into with any entity that has received or is receiving payments financed by tax revenues produced by the same Project Area.

(m) Compliance Statement Prepared by an Independent Public Accountant

As part of the audit procedures performed by independent accountants, certain compliance tests were performed related to the Project Area. Included in the Annual Report is an audit opinion indicating compliance or non-compliance with the Illinois Tax Increment Allocation Redevelopment Act or the Illinois Industrial Jobs Recovery Law, as appropriate. Section (m) provides this statement.

#### (a) GENERAL DESCRIPTION

The Project Area generally consists of properties on both sides of Bryn Mawr Avenue from Sheridan Road to the west side of Magnolia Avenue, Broadway from just south of Balmoral Avenue to just north of Bryn Mawr Avenue, and residential properties on the west side of Winthrop Avenue from just south of Berwyn Avenue to Balmoral Avenue. The map below illustrates the location and general boundaries of the Project Area. For precise boundaries, please consult the legal description in the Redevelopment Plan (Attachment).



### (b) DATE OF DESIGNATION AND TERMINATION

The Project Area was designated by the Chicago City Council on December 11, 1996. The Project Area may be terminated no later than December 11, 2019.

### (c) COPY OF REDEVELOPMENT PLAN

The Redevelopment Plan for the Project Area, as amended (if applicable), is contained in this Report (Attachment).

### (d) DESCRIPTION OF INTERGOVERNMENTAL AND REDEVELOPMENT AGREEMENTS

During 1998, no new agreements were executed in the Project Area.

### (e) DESCRIPTION OF TIF PROJECT(S)

And and a second se

During 1998, there were no tax increment project expenditures within the Project Area.

### (f) DESCRIPTION OF TIF DEBT INSTRUMENTS

#### TABLE F

#### DESCRIPTION OF TIF DEBT INSTRUMENTS RELATED TO THE PROJECT AREA - TERMS

NAME OF DEBT <u>INSTRUMENT</u>	<u>DATE</u>	I <u>PRINCIPAL</u>	NTEREST <u>RATE</u>	SECURITY	<u>TYPE</u>	UNDERWRITERS	<u>TRUSTEES</u>	INTEREST PAID DURING <u>1998</u>	PRINCIPAL PAID DURING <u>1998</u>
City of Chicago Bryn Mawr/Broadway Redevelopment Project Subordinate Tax Increment Allocation Note Taxable Series 1997	7/31/97	\$1,800,000	8.40%	Incremental Tax Revenue	Subordinate Tax Increment Allocation Note	N.A. (1)	Seaway Bank	\$139,020	\$0

-------

and the second s

(1) N.A. -not applicable.

### (g) DESCRIPTION OF CITY CONTRACTS

-----

#### TABLE G DESCRIPTION OF CITY CONTRACTS RELATED TO THE PROJECT AREA

CONTRACTING PARTIES WITH THE <u>CITY OF CHICAGO</u>	DATE OF <u>EXECUTION</u>	PURPOSE	AMOUNT OF COMPENSATION <u>PAID IN 1998</u>	PERCENT OF COMPENSATION <u>PAID TO DATE</u>
Bryn Mawr-Belle Shore LLP	1998	Rehabilitation	\$529,079	35%
Bansley & Kiener	1998	Studies/Plan/Admin.	\$1,500	100%
Ernst & Young	1998	Studies/Plan/Admin.	\$7,692	100%
City TIF Program Administration	1998	Studies/Plan/Admin.	\$4,780	100%

.

A car and the first of the second second

Supervised and a local design of the second s

and the second second

-----

### (h) SUMMARY OF PRIVATE AND PUBLIC INVESTMENT ACTIVITY

During 1998, there was no information available regarding public or private investment activity in the Project Area.

-----

Construction of Construction

### (i) DESCRIPTION OF PROPERTY TRANSACTIONS

During 1998, the City did not take or divest title to real property within the Project Area. Additionally, the City was not a lessor or lessee of real property within the Project Area during 1998.

Concernment ( Support

(j) FINANCIAL SUMMARY PREPARED BY THE CITY COMPTROLLER

### DECEMBER 31, 1998 AND 1997

### FINANCIAL REPORT

### CITY OF CHICAGO, ILLINOIS BRYN MAWR-BROADWAY REDEVELOPMENT PROJECT

### CITY OF CHICAGO, ILLINOIS

-----

-----

-

1

#### BRYN MAWR-BROADWAY REDEVELOPMENT PROJECT

### CONTENTS

Page

INDEPENDENT AUDITOR'S REPORT ON THE FINANCIAL STATEMENTS, REQUIRED AND SUPPLEMENTARY INFORMATION	1-2
Combined balance sheets Combined statements of revenues, expenditures and	3
changes in fund balance - governmental funds Notes to combined financial statements	4 5-7
REQUIRED SUPPLEMENTARY INFORMATION (UNAUDITED)	
Year 2000 readiness disclosure	8-9
SUPPLEMENTARY INFORMATION	
Schedule of cash activities Schedule of expenditures by statutory code	10 11

#### BANSLEY AND KIENER, L.L.P. Certified Public Accountants

IZS SOUTH WACKER DRIVE CHICAGO, ILLINOIS 60606-4496 AREA CODE 312 263-2700

#### INDEPENDENT AUDITOR'S REPORT

The Honorable Richard M. Daley, Mayor Members of the City Council City of Chicago, Illinois

We have audited the accompanying combined balance sheet of the Bryn Mawr-Broadway Redevelopment Project of the City of Chicago, Illinois, as of December 31, 1998, and the related combined statements of revenues, expenditures and changes in fund balance - governmental funds for the years ended December 31, 1998 and 1997. These combined financial statements are the responsibility of the City of Chicago's management. Our responsibility is to express an opinion on these combined financial statements based on our audit. We previously audited and reported upon the balance sheet as of December 31, 1997, totals of which are included for comparative purposes only.

We conducted our audits in accordance with generally accepted auditing standards. Those standards require that we plan and perform the audit to obtain reasonable assurance about whether the combined financial statements are free of material misstatement. An audit includes examining, on a test basis, evidence supporting the amounts and disclosures in the financial statements. An audit also includes assessing the accounting principles used and significant estimates made by management, as well as evaluating the overall financial statement presentation. We believe that our audits provide a reasonable basis for our opinion.

In our opinion, the combined financial statements referred to above present fairly, in all material respects, the financial position of the Bryn Mawr-Broadway Redevelopment Project of the City of Chicago, Illinois, as of December 31, 1998, and the results of its governmental funds operations and changes in fund balance for the years ended December 31, 1998 and 1997 in conformity with generally accepted accounting principles.

As explained in Note 1 to the financial statements, in 1998 the Bryn Mawr-Broadway Redevelopment Project of the City of Chicago, Illinois changed its method of accounting for investments. The year 2000 information on pages 8 and 9 is not a required part of the financial statements, but is supplementary information required by the Governmental Accounting Standards Board, and we did not audit and do not express an opinion on such information. Further, we were unable to apply to the information certain procedures prescribed by professional standards because of the unprecedented nature of the year 2000 issue and its effects, and the fact that authoritative measurement criteria regarding the status of remediation efforts have not been established. In addition, we do not provide assurance that the City of Chicago is or will become year 2000 compliant, that the City of Chicago's year 2000 remediation efforts will be successful in whole or in part, or that parties with which the City of Chicago does business are or will become year 2000 compliant.

Our audits were conducted for the purpose of forming an opinion on the combined financial statements taken as a whole. The schedule of cash activities on page 10 and the schedule of expenditures by statutory code on page 11, which are also the responsibility of the City of Chicago's management, are presented for purposes of additional analysis and are not a required part of the combined financial statements of Bryn Mawr-Broadway Redevelopment Project of the City of Chicago, Illinois. Such additional information has been subjected to the auditing procedures applied in the audits of the combined financial statements and, in our opinion, is fairly stated in all material respects when considered in relation to the combined financial statements taken as a whole.

Bensley and Kiener, L.L.P.

Certified Public Accountants

May 21, 1999

a sub-section of

-

1

1

ī

COMBINED BALANCE SHEETS DECEMBER 31, 1998 (With Comparative Totals for 1997)

<u>assets</u>	Governmental Funds	General Long-term Debt Account <u>Group</u>	Total 1998	Total 1997
Cash and investments	\$2,062,291	\$ -	\$2,062,291	\$2,201,280
Property taxes receivable	250,959	-	250,959	100,000
Accrued interest receivable	15,254	-	15,254	11,101
Amount available for debt service	-	447,830	447,830	528,386
Amount to be provided for retirement of general long-term debt		1,242,170	1,242,170	1,271,614
Total assets	<u>\$2,328,504</u>	<u>\$1,690,000</u>	<u>\$4,018,504</u>	<u>\$4,112,381</u>
LIABILITIES AND FUND BALANCE				
Vouchers payable	\$-	\$ -	\$ -	\$6
Other accrued liabilities	28,387	-	28,387	28,387
Accrued interest payable	75,600	-	75,600	63,420
Due to other City funds	4,780	-	4,780	1,236
Deferred revenue	250,959	-	250,959	99,994
Notes payable (Note 2)	110,000	1,690,000	1,800,000	1,800,000
Total liabilities	469,726	1,690,000	2,159,726	1,993,043
Fund balance Reserved for debt service Unreserved, undesignated	447,830 _1,410,948	-	447,830 <u>1,410,948</u>	
Total fund balance	1,858,778		<u>1,858,778</u>	2,119,338
Total liabilities and fund balance	<u>\$2.328.504</u>	<u>\$1,690,000</u>	<u>\$4,018,504</u>	<u>\$4,112,381</u>

The accompanying notes are an integral part of the combined financial statements.

1

í

h-----

#### COMBINED STATEMENTS OF REVENUES, EXPENDITURES AND CHANGES IN FUND BALANCE - GOVERNMENTAL FUNDS YEARS ENDED DECEMBER 31, 1998 AND 1997

-	1998	1997
Revenues Property tax Interest	\$ 141,208 	
Total revenues	246,598	74,437
Expenditures Capital projects Debt service	543,051	1,051,236
Principal retirement Interest	110,000 151,200	63,420
Total expenditures	804,251	1,114,656
Revenues under expenditures	(557,653)	(1,040,219)
Other financing sources Operating transfers in (Note 3) Proceeds of debt	297,093	1,359,557 1,800,000
Total other financing sources	297,093	3,159,557
Revenues and other financing sources over (under) expenditures	(260,560)	2,119,338
Fund balance, beginning of year	2,119,338	
Fund balance, end of year	<u>\$1,858,778</u>	<u>\$ 2.119.338</u>

The accompanying notes are an integral part of the combined financial statements.

#### NOTES TO COMBINED FINANCIAL STATEMENTS

Note 1 - Summary of Significant Accounting Policies

Description of Project

The Bryn Mawr-Broadway Tax Increment Redevelopment Project Area (Project) was established in December 1996. This area has been established to finance improvements, leverage private investment and create and retain jobs. Reimbursements, if any, are made to the developer for project costs, as public improvements are completed and pass City inspection.

Principal and interest on the bonds will be paid from incremental property taxes generated by the redevelopment district.

Basis of Accounting

The Project is accounted for within the capital project, debt service and special revenue funds of the City. The Bonds Payable are recorded in the City's General Long-term Debt Account Group. The report is presented herein on a combined basis.

The financial statements are prepared on the modified accrual basis of accounting and current financial resources measurement focus with only current assets and liabilities included on the balance sheet. Under the modified accrual basis of accounting, revenues are recorded when susceptible to accrual, i.e., both measurable and available to finance expenditures of the current period. Available means collectible within the current period or soon enough thereafter to be used to pay liabilities of the current period. Expenditures are recorded when the liability is incurred.

Fixed assets are not capitalized in the general operating funds but, instead, are charged as current expenditures when purchased. The General Fixed Asset Account Group of the City includes the capital assets, if any, of the Project.

Management's Use of Estimates

The preparation of financial statements in conformity with generally accepted accounting principles requires management to make estimates and assumptions that affect the reported amounts of assets and liabilities and disclosure of contingent assets and liabilities at the date of the financial statements and the reported amounts of revenues and expenses during the reporting period. Actual results could differ from those estimates.

#### NOTES TO COMBINED FINANCIAL STATEMENTS (Continued)

#### Note 1 - Summary of Significant Accounting Policies (Continued)

Illinois Tax Increment Redevelopment Allocation Act Compliance

The Project's expenditures include reimbursements for various eligible costs as described in subsection (q) of Section 11-74.4-3 of the Illinois Tax Increment Redevelopment Allocation Act and the Redevelopment Agreement relating specifically to the Project. Eligible costs include but are not limited to survey, property assembly, rehabilitation, public infrastructure, financing and relocation costs.

Cash and Investments

The note proceeds and incremental taxes associated with the Bryn Mawr-Broadway Tax Increment Financing District are deposited with the City Treasurer or in a separate trust account. Eligible project expenditures are approved by the Department of Planning and Development in accordance with the project budget and paid from the trust account. Eligible project expenditures may be paid from bond proceeds or incremental taxes in excess of next year's annual debt service, after fully funding of all other funds and accounts.

Cash belonging to the City is generally deposited with the City Treasurer as required by the Municipal Code of Chicago. The City Comptroller issues warrants for authorized City expenditures which represent a claim for payment when presented to the City Treasurer. Payment for all City warrants clearing is made by checks drawn on the City's various operating bank accounts.

The City Treasurer and City Comptroller share responsibility for investing in authorized investments. Interest earned on pooled investments is allocated to participating funds based upon their average combined cash and investment balances.

On January 1, 1998, the City adopted GASB Statement No. 31, "Accounting and Financial Reporting for Certain Investments and for External Investment Pools." Accordingly, the City values its investments at fair value, or amortized cost.

#### Property Taxes

Property taxes are susceptible to accrual and recognized as a receivable in the year levied. Revenue recognition is deferred unless the taxes are received within 60 days subsequent to year-end.

NOTES TO COMBINED FINANCIAL STATEMENTS (Continued)

Note 2 - Notes Payable

In July, 1997, the City issued \$1,800,000 of Bryn Mawr Broadway subordinate tax increment allocation notes, taxable series. The notes have an interest rate of 8.4 percent until July 31, 2002, at which time the notes will be reset to 2.25 percent above the average yield of five year U.S. Treasury Notes. The notes maturity dates range from January 1, 1999 to January 1, 2009. The aggregate maturities of the notes (principal portion only) are as follows:

1999	\$	
2000	70	,000
2001	75	5,000
2002	40	),000
2003	110	,000
Thereafter	_1,395	5,000
	\$1,690	.000

The principal listed above for each year include amounts payable January 1 of the following year.

In addition to the above notes, the Project has agreed to reimburse up to 30 percent of the annual interest to the developer on certain obligations incurred by the developer.

During 1998 and 1997, in accordance with state statutes, the Project received \$297,093 and \$1,359,557, respectively, from the contiguous Edgewater Redevelopment Project for the payment of project costs and debt service.

Note 3 - Operating Transfers In

REQUIRED SUPPLEMENTARY INFORMATION (UNAUDITED)

#### YEAR 2000 READINESS DISCLOSURE (UNAUDITED)

The City's operations, like those of many other business entities, may be impacted by the inability of certain computer programs and electronic systems with embedded microprocessor chips to recognize calendar dates beyond the year 1999. Unless such programs and microprocessors are modified or replaced prior to the year 2000, they may not function properly after 1999.

The City formed an executive committee in May 1998, to oversee possible City-wide year 2000 impacts. The Department of Business and Information Services has been charged with managing the City's year 2000 project. The year 2000 issue is covered within the scope of the City's year 2000 project. The year 2000 project is divided into stages as follows:

Awareness Stage - Establishing a budget and project plan for dealing with the year 2000 issue.

Assessment Stage - Identifying the mission critical systems, equipment and individual components for which year 2000 compliance is needed.

Remediation Stage - Making changes to systems and equipment.

**Validation/testing Stage** - Validating and testing the changes that were made during the remediation stage.

The City committed approximately \$28.2 million and \$32.0 million in 1998 and 1999, respectively, for the repair and replacement of year 2000 compromised systems. As of December 31, 1998, the City entered into contracts for approximately \$17.7 million for the test plan development, audit stages and upgrade of certain software programs.

#### Mission Critical Applications

The City has identified one computer application, the Chicago Accounting and Purchasing System, as critical to conducting the operations for year 2000 compliance. As of December 31, 1998, the City completed the awareness and assessment stages, and the remediation stage was in process for the above mission critical component. This mission critical component is still subject to the validation/testing stage. The City-wide completion of all stages is scheduled for September 1999.

#### Embedded Systems

The awareness stage, including an inventory of embedded systems has been completed. Baseline assessment of mission critical functions involving embedded systems was substantially completed by the end of the first quarter of 1999. The City has retained outside consultants to manage and implement completion of this aspect of the year 2000 project by the end of September 1999.

#### YEAR 2000 READINESS DISCLOSURE (UNAUDITED) (Continued)

#### Other Considerations

The City also initiated an assessment of mission critical vendors, which is being performed by a consultant with oversight from the executive committee to plan for continuity in the City's supply chain. Contingency planning for mission critical systems and other elements of the year 2000 project is scheduled to be completed by the end of September 1999.

The above description of the stages of work to address the year 2000 issues is not a guarantee those systems will be year 2000 compliant. Although the City is currently on schedule to meet its objectives for year 2000 compliance, there is no assurance that compliance will be achieved in a timely manner. Further, if the City successfully addresses its year 2000 issues, there is no assurance that any other entity or governmental agency (including governmental organizations or entities that provide essential infrastructure) with which the City electronically interacts will be year 2000 compliant. At this time, the City can not determine the potential impact of such noncompliance on the business and financial condition or the results of its operations.

### SUPPLEMENTARY INFORMATION

### SCHEDULE OF CASH ACTIVITIES YEARS ENDED DECEMBER 31, 1998 AND 1997

Cash flows from operating activities Property taxes received Payments for capital projects Interest received Net cash used in operating activities	<u>   1998</u> \$  141,214 (539,513) <u>   101,237</u> <u>   (297,062</u> )	
Cash flows from financing sources Debt service Interest paid Operating transfers in Proceeds from debt Net cash provided by financing activities	(139,020) 297,093  158,073	(63,420) 1,359,557 <u>1,800,000</u> <u>3,096,137</u>
Increase (decrease) in cash and investments	(138,989)	2,201,280
Cash and investments, beginning of year	2,201,280	
Cash and investments, end of year	<u>\$2,062,291</u>	<u>\$ 2,201,280</u>
Reconciliation of expenditures over revenues to net cash used in operating activities Expenditures over revenues Adjustments to reconcile expenditures over revenues to net cash used in operating	\$ (557,653)	\$(1,040,219)
activities Financing activities	139,020	63,420
Changes in assets - (increase) Property tax receivable Accrued interest receivable Changes in liabilities - increase (decrease)	(150,959) (4,153)	
Vouchers payable Other accrued liabilities Accrued interest payable Due to other City funds Deferred revenue Notes payable	(6) 12,180 3,544 150,965 <u>110,000</u> \$ (297,062)	6 28,387 63,420 1,236 99,994 
	<u>2 162/1002</u> )	$\sqrt{\sqrt{\sqrt{\sqrt{\sqrt{\sqrt{\sqrt{\sqrt{\sqrt{\sqrt{\sqrt{\sqrt{\sqrt{\sqrt{\sqrt{\sqrt{\sqrt{\sqrt{\sqrt$

#### SCHEDULE OF EXPENDITURES BY STATUTORY CODE

Code Description		1997
Costs of studies, surveys, development of plans and specifications implementation and administration of the redevelopment plan including but not limited to staff and professional service costs for architectural, engineering, legal, and marketing		\$ 1,236
Costs of property assembly, including but not limited to acquisition of land and other property, real or personal, or rights or interests therein, demolition of buildings, and the clearing and buildings, and the clearing and grading of land	-	1,050,000
Costs of rehabilitation, reconstruction or repair or remodeling of existing public or private buildings and fixtures	529,079	-
Costs of financing, including but not limited to all necessary and incidental expenses related to the issuance of obligations and which may include payment of obligations issued hereunder accruing during the estimated period of construction of any redevelopment project for which such obligations are issued and for not exceeding 36 months thereafter and including reasonable		
reserves related thereto	261,200	63,420
	<u>\$804,251</u>	<u>\$1,114,656</u>

-11-

### (k) DESCRIPTION OF TAX RECEIPTS AND ASSESSMENT INCREMENTS

### TABLE K DESCRIPTION OF TAX RECEIPTS AND ASSESSMENT INCREMENTS

YEAR	MUNICIPAL SALES TAX <u>INCREMENT</u>	STATE SALES TAX <u>INCREMENT</u>	MUNICIPAL UTILITY TAX <u>INCREMENT</u>	NET STATE UTILITY TAX <u>INCREMENT</u>	INITIAL <u>Eav</u>	TOTAL 1997 <u>EAV</u>	TOTAL INCREMENTAL PROPERTY <u>TAXES 1997</u>
1998	N.A. (1)	N.A. (1)	N.A. (1)	N.A. (1)	\$17,682,409	\$18,749,808	\$154,640

(1) N.A. - not applicable.

### (I) CERTAIN CONTRACTS OF TIF CONSULTANTS

During 1998, no TIF consultant was paid by the City for assisting to establish the Project Area and paid by any entity that has received or is currently receiving payments financed by tax increment revenues from the Project Area.

(m) COMPLIANCE STATEMENT PREPARED BY AN INDEPENDENT PUBLIC ACCOUNTANT

BERNARD J SULLIVAN C PA RICHARD J OUINN C PA FRANK S GADZALA C PA PAUL A MERKEL C PA JOHN W SANEW III C PA JOHN W SANEW III C PA THOMAS A CERVIN. C PA STEPHEN R PANFIL. C PA MICHAEL D HUELS. C PA ROBERT J MARSCHALK C PA THOMAS J. CAPLICE. C PA ROBERT J. HANNIGAN, C PA. GERARD J PATER, C PA VINCENT M. GUZALDO. C PA TIMOTHY J. QUINN, C PA

Bansley and Kiener, L.L.P.

Certified Public Accountants

Established 1922

125 SOUTH WACKER DRIVE CHICAGO, ILLINOIS 60606-4496 312/263-2700 FAX: 312/263-6935

#### INDEPENDENT AUDITOR'S REPORT

The Honorable Richard M. Daley, Mayor Members of the City Council City of Chicago, Illinois

We have audited, in accordance with generally accepted auditing standards, the combined balance sheet of Bryn Mawr-Broadway Redevelopment Project of the City of Chicago, Illinois as of December 31, 1998, and the related combined statement of revenues, expenditures and changes in fund balance for the year then ended, and have issued our report thereon dated May 21, 1999.

In connection with our audit, nothing came to our attention that caused us to believe that the Project failed to comply with the regulatory provisions in Subsection (q) of Section 11-74.4-3 of the Illinois Tax Increment Allocation Redevelopment Act and Subsection (o) of Section 11-74.6-10 of the Illinois Industrial Jobs Recovery Law as they relate to the eligibility for costs incurred incidental to the implementation of the Bryn Mawr-Broadway Redevelopment Project of the City of Chicago, Illinois.

This report is intended for the information of the City of Chicago's management. However, this report is a matter of public record, and its distribution is not limited.

Bandley and Kiener, L.L.P.

Certified Public Accountants

May 21, 1999

## Bryn Mawr/Broadway Redevelopment Project Area 1998 Annual Report

# ATTACHMENT REDEVELOPMENT PLAN

# Bryn Mawr/Broadway Redevelopment Project Area

# Tax Incremental Financing Program Redevelopment Plan and Project

City of Chicago Richard M. Daley, Mayor

July 8, 1996

Prepared by:

 ${}^{P}F_{A}$  Public Finance Associates



## TABLE OF CONTENTS

Executive Summary	
Introduction	
Project Area Background and Description	3
Map 1: Bryn Mawr - Broadway RPA	4
History of Area	5
Existing Conditions and Land Use	6
Redevelopment Needs of the Area	8
Map 2: Existing Land Use	9
Conservation Area Conditions Existing in the RPA	. 11
Conservation Area Factors	. 11
Conclusion	. 14
Redevelopment Plan and Project	. 15
Goals, Objectives and Strategies	. 15
Redevelopment Plan Elements	. 16
Map 3: RPA Future Land Use	. 19
Map 4: Potential Acquisition Property	. 20
Financial Plan	. 21
Eligibility Costs	. 21
Estimated Redevelopment Project Costs	. 22
Table 1: Estimated TIF Eligible Costs	. 23
Phasing and Scheduling for Redevelopment	
Sources of Funds to Pay Costs	. 24
Issuance Obligations	. 25
Most Recent Equalized Assessed Valuation of Properties in the	
Redevelopment Project Area	. 25
Anticipated Equalized Assessed Valuation	. 25
Required Findings and Tests	. 27
Lack of Growth and Private Investment	. 27
Table 2: Bryn Mawr - Broadway Building Permit Analysis	. 28
But For	
Conformance to Plans of the Municipality	. 28
Dates of Completion	. 29
Financial Impact of the Redevelopment Project	. 29
Demand on Taxing Districts	. 29
Program to Address Financial and Service Impact	. 31
Provisions for Amending Plan	. 32
Affirmative Action Plan	. 33

Appendix 1: Boundary and Legal Description (Manhard Consulting) Appendix 2: Summary of EAV (by PINs)

# 1. Executive Summary

The proposed Bryn Mawr - Broadway Redevelopment Project Area (RPA) consists of properties on both sides of Bryn Mawr Avenue from Sheridan Road to the west side of Magnolia; Broadway from just south of Balmoral to just north of Bryn Mawr; and residential properties on the west side of Winthrop from just south of Berwyn to Balmoral.

The proposed RPA is characterized by mixed-use commercial and residential areas with a wide variety of neighborhood revitalization and redevelopment needs. Further, a review of building permit data indicates that there has been negligible investment in growth and development of the area since at least 1991. Between 1991 and 1995, building permits issued for the proposed RPA totaled just \$725,261. Of this total, 29.48% (\$213,800) was required to address cited building code violations. The total investment is less than 1.5% of the estimated market value (\$54,656,568) of the property in the area. At this rate of investment, it would take over 100 years for reinvestment to equal property values at this time.

The proposed RPA was found to meet the requirements of the state law for designation as a tax incremental financing district under the provisions for a conservation area. This conclusion was based upon several physical features and conditions prominently found throughout the area that the act is designed to ameliorate. The area met the requirements for age with 80 of 93 structures exceeding 35 years of age. Six additional eligibility factors were observed as being significantly present and reasonably distributed on the 15 blocks throughout the proposed RPA. These factors include depreciation of physical maintenance, obsolescence, excessive vacancies, excessive land coverage, deleterious land use and layout, and lack of community planning.

The scope of these needs will be addressed through the following objectives:

- Rehabilitate and upgrade existing housing in the RPA which supports the retention of a diverse population base in the neighborhood.
- Revitalize Bryn Mawr between Sheridan Road and Magnolia as a neighborhood-oriented mixed-use business, residential and service district.
- Encourage the enhanced development of Broadway as a mixed-use district meeting contemporary physical development requirements consistent with the urban character of the neighborhood.
- Enhance the sense of common identity in Edgewater by tying together the many subcommunities with streetscaping and urban design projects.

The strategies to be employed include targeting anchor buildings and opportunity sites for rehabilitation, encouraging private sector activities, investing in public improvements, acquiring land to support private efforts, and leveraging other funds by use of public revenues.

#### Bryn Mawr/Broadway Redevelopment Project Area

The proposed RPA lies immediately north of the existing Edgewater TIF. Funds will be shared between these two districts to maximize their complementary revitalization and redevelopment objectives. The proposed redevelopment plan and project provides for total expenditures of \$17,400,000. The comprehensive revitalization of the Bryn Mawr - Broadway corridor will create an attractive and stable commercial district in the Edgewater community and lend to the important City objectives of eliminating blight, stemming retail base erosion, enhancing the tax base, enhancing and stabilizing existing retail districts, facilitating economic development, and creating new employment opportunities for minority and female City residents.

Among the key, early projects in the RPA are the extensive rehabilitation of the two apartment hotel buildings located within the Bryn Mawr Avenue historic district. Analysis of the financial feasibility of these projects indicates a financing gap that can only be filled with tax incremental financing assistance. But for the creation of the tax incremental financing district, this and other necessary redevelopment projects cannot occur.

This plan and project summarize the analysis and findings of the consultant's work, which, unless otherwise noted, is solely the responsibility of *S.B. Friedman & Co.* and Public Finance Associates and does not necessarily reflect the views and opinions of potential developers or the City of Chicago. However, the City of Chicago is entitled to rely on the findings and conclusions of this plan in designating the Bryn Mawr - Broadway district as a redevelopment project area under the Act.

# 2. Introduction

In March 1996, S. B. Friedman & Company and Public Finance Associates were engaged to conduct a study of certain properties in the Edgewater neighborhood of the City of Chicago to determine whether such properties would qualify for status as a "blighted area" or a "conservation area" under the Illinois Tax Increment Allocation Redevelopment Act, Illinois Compiled Statutes, 65 ILCS 5/11-74.4-1 et. seq. (the Act). This Redevelopment Plan and Project (Plan) is the central document for the proposed redevelopment plan area (RPA) for a tax increment finance (TIF) district. This document is supported by a document outlining the eligibility factors that qualify the RPA for designation as a TIF District.

## Project Area Background & Description

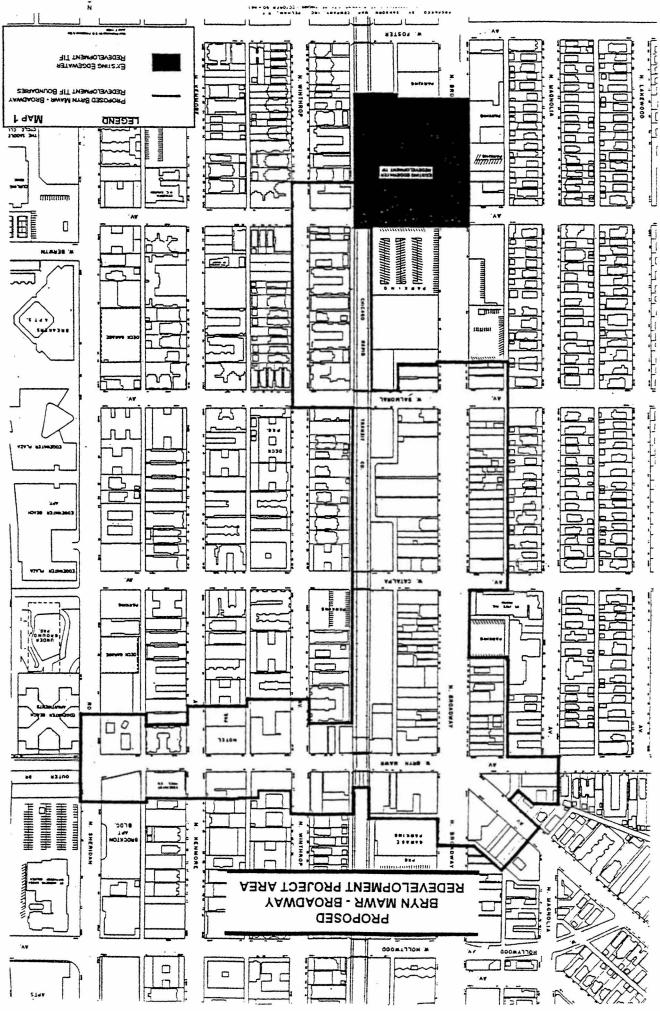
The RPA is located in the vicinity of the intersection of Bryn Mawr and Broadway Avenues in the Edgewater community of the City of Chicago, which is located in Cook County, Illinois. Map 1 shows the approximate boundaries of the proposed district. Appendix 1 contains the official boundaries and legal description of the district.

The RPA includes the commercial portions of all or some of 15 city blocks generally described as:

- **Broadway.** Both sides of Broadway extending from just south of Balmoral (approximately 5350 north) to just north of Bryn Mawr (approximately 5622 north), excluding the Jewel Food Store property,
- Bryn Mawr. Both sides of Bryn Mawr extending from near Magnolia (approximately 1218 West) on the west to Sheridan Road (approximately 1021 West) on the east,
- Ridge. Selected parcels along Ridge from the Broadway/Bryn Mawr intersection to approximately 5623 north,
- **Catalpa.** Both sides of Catalpa from the alley immediately west of Broadway to the elevated CTA tracks on the east,
- **Balmoral.** North side of Balmoral from the alley immediately west of Broadway east to Winthrop, and the south side of Balmoral from the alley west of Broadway to the alley east of Broadway,
- **Berwyn.** Both sides of Berwyn from the elevated CTA tracks to eastern edge of the right-ofway along at Winthrop,
- Winthrop. The west-side of Winthrop including the street right-of-way from 5250 North Winthrop to the north edge of the right-of-way along Balmoral (approximately 5400 North Winthrop), and
- **CTA.** The entire right-of-way of the CTA elevated line from Berwyn to the northern edge of Bryn Mawr station.

All properties were examined for qualification factors consistent with the "conservation area" requirements of the Act as well as for development and redevelopment potential. Based upon these criteria, the selected properties have been deemed suitable for TIF District status and are considered to be the RPA.

3



Ň

<u>المعالم المحالمة الم</u>

#### History of Area

Edgewater was founded in 1886 by John Lewis Cochran after he purchased an area of Lake Michigan shoreline stretching from Bryn Mawr to Foster and Broadway (then Evanston Avenue) to Sheridan Road (then on the lakeshore). The community was expanded north to Devon in 1888, west to Clark in 1890, and north to Norwood in 1893. The proposed RPA encompasses the heart of this new community called Edgewater. Cochran developed the area as a planned community and installed infrastructure to support the development, including streets, sewers, sidewalks, streetscaping (trees), and electricity. Edgewater was aggressively marketed to the rising middle class and soon attracted businessmen, bankers, architects, doctors, and other professionals who built large graceful homes on large shaded lots along the many tree-lined streets found throughout the neighborhood.

Following this initial growth phase, amenities were added to Edgewater that substantially enhanced the area for new development. These amenities included new rail stations for the Milwaukee and St. Paul railroad at Bryn Mawr and Granville. The Guild Hall (no longer standing) was built as the cultural center of the community. By 1900, four major churches, including two in the RPA (Edgewater Presbyterian Church and St. Ita's Parish), were established. Several schools were also built during the period to serve a growing multi-ethnic immigrant population. This gave rise to higher density residential development which accommodated a wide variety of lifestyles and incomes.

Around the turn of the century major changes began to take shape which would dramatically increase the population size and density of Edgewater. In 1889, residents elected to become part of the City of Chicago. In 1908, the North Shore Electric Line was extended north to Howard from Wilson, connecting the area directly to downtown Chicago shopping and employment. The area was in a building boom which was mostly uncontrolled because the building covenants and restrictions that had shaped the community had expired. While many developers constructed quality buildings in the area, the lack of adequate controls led to the replacement of single-family homes by higher density multi-family structures.

In the early part of the twentieth century, Edgewater experienced an accelerated pace of new investment that transformed the area from a predominately single-family residential district to a mixed single- and multi-family residential and commercial district. Prominent structures such as The Edgewater Beach Hotel -- then located directly on the lakefront -- were built in the 1910s and 1920s. These were soon followed by several standard apartment buildings and apartment hotels, including the Bryn Mawr and Belle Shore -- which attracted young singles and couples who sought furnished rooms and convenience-driven services such as laundry and grocery delivery. In this same time period, movie theaters such as the Bryn Mawr Theater were built to meet demand for "talkies" and silent films. Several other major venues such as the Eleven-Eleven Club, the Armory and the Temple Theater were built during this period.

The Great Depression brought a halt to private development in the area which did not recover until the 1950s. Still, there were some major changes. Lake Shore Drive was extended to Foster in 1933

#### Bryn Mawr/Broadway Redevelopment Project Area

by the Works Progress Administration (WPA). Edgewater Hospital opened in 1929, Mundelein College in 1930, St. Gertrude's Church in 1932, and St. Gregory High School in 1937. Public infrastructure was improved using WPA and other public works funds. While the depression took a major toll on many local businesses, many were able to survive by providing necessities and good service to the community. Nonetheless, substantial private investment did not occur again in the area until after the Second World War.

The postwar period brought dramatic change for the neighborhood. New immigrants from Japan, Korea, Greece, Mexico, Puerto Rico, the Phillippines, and China replaced the predominately European residents in Edgewater of earlier years, bringing with them a renewed vitality to the area. However, the population of the area continued to decline from a high in the 1940s of around 55,000 to less than 48,000 by 1960. By the 1960s, urban decay began to become a major issue as the community faced a deteriorating and aging housing stock. Several community organizations including the Edgewater Clergy and Rabbi Association and the newly formed Edgewater Community Council worked to funnel limited resources to address housing and social needs.

The disinvestment and out-migration patterns that began in the 1960s have become manifested in larger problems that impact the entire Edgewater community. The disinvestment and population decline have left the community with many large and prominent structures that are often underutilized, partially or fully vacant, and in need of structural repair and replacement. Among the buildings in need of rehabilitation are the residential hotels and vacant commercial spaces found throughout the proposed RPA. While some of these spaces can be modernized, many are functionally and economically obsolete and are now targets for redevelopment. The commercial block-face of Broadway is disrupted in areas because of vacant lots which have become parking and storage areas for neighboring businesses. Finally, the public infrastructure in many parts of the proposed RPA has deteriorated substantially or is obsolete and must be updated to assist in the area-wide redevelopment strategy discussed in this document.

Community groups that were created to address the emergent problems in Edgewater continue to pursue a number of redevelopment and community preservation initiatives. This includes the creation of the Bryn Mawr Historic District listing in the National Register of Historic Places to preserve and provide incentives for the rehabilitation of the many historic buildings along Bryn Mawr. The historic district designation was coordinated by a collaboration of neighborhood groups and concerned citizens called the Bryn Mawr Task Force. The designation was received on April 20, 1995 and encompasses the north and south sides of Bryn Mawr between Sheridan Road and Broadway.

As discussed below, the current prevailing conditions in the community require further attention. The strategies embodied in the plan are designed to address these conditions and complement other redevelopment initiatives occurring in the community, as well as attracting new private investment.

#### Existing Conditions and Land Use

The RPA is characterized by the following land use patterns and physical conditions:

#### Bryn Mawr/Broadway Redevelopment Project Area

**Private Land and Improvements.** Approximately 93 buildings are situated on 100 indexed parcels, and include the following observations based upon a street, sidewalk and alley survey:

- 14 private residences containing no commercial space, including 5 single-family homes and 9 multi-unit apartment/condominium buildings
- 35 buildings that combine business/commercial space with residential uses, including two residential hotel buildings
  - approximately 15 have some or all of their commercial space
  - currently vacant and available for use
  - two large residential hotel buildings which are deteriorated and hinder the development of the proposed RPA
- 41 buildings are commercial business properties
  - 8 are completely vacant, with no business activity on the site
    - 4 are to be only partially utilized, and
    - tax exempt buildings include a church and CTA facilities; one park property is also exempt

**Public Land/Rights-of-Way.** Portions of Broadway, Ridge, Bryn Mawr, Kenmore, Winthrop, Catalpa, Balmoral, and Berwyn Avenues are included in the RPA. Also included are sidewalks, utility easements, alleys, and CTA lines within the designated area.

Most of the residential uses are located along Winthrop, however two residential hotel buildings are located on Bryn Mawr. Commercial space is concentrated along Bryn Mawr, Ridge and Broadway, with limited commercial along Catalpa, Balmoral and Berwyn from just west of Broadway to the CTA line.

Generally, the land use patterns found in the community follow a rational distribution, however, there are instances of incompatible land use patterns occurring along Broadway and Bryn Mawr. Many of the disparate land use patterns are found along Broadway where commercial, retail, auto repair, institutional, recreational, and residential uses exist side-by-side. Land use along Bryn Mawr is not as diverse as along Broadway, but there are areas where land uses are incompatible. Specifically, along Bryn Mawr west of Broadway, an abandoned industrial building sits amid several residential structures.

Aggravating the land use patterns in the proposed RPA are additional area physical features which constrain business operations, limit customer parking areas, and restrict access for product delivery to businesses along Bryn Mawr and Broadway. Additionally, the lot depths found along Broadway and Bryn Mawr create numerous problems associated with operating businesses in this area.

Broadway is a wide thoroughfare where a number of different traffic patterns conflict. These include through drivers going to destinations outside of the proposed RPA, customers and area residents attempting to find parking or exiting the neighborhood, and delivery vehicles double parking or using limited alley space to drop off store products. The east side of the street is characterized by lot depths of 250' with large structures next to small structures, creating a disjointed patchwork of

commercial and multi-family residential land uses. The alley behind the east-side of the street is poorly configured to handle truck delivery and conflicting store or residential parking needs that may be required for any redevelopment activity.

The comparatively shallow lot depths of 125' on the west-side of the street are not sufficient for modern commercial uses. The west side of the street also has the majority of vacant land found in the proposed RPA. However, the lot depths are inadequate for the development of new commercial facilities. This problem is further exacerbated by the narrow alley which cannot accommodate product delivery nor customer parking. The issue of off-street parking and delivery areas is further affected by the fact that many of the buildings along Broadway occupy between 85 and 100% of their respective lots. These physical impediments make any redevelopment effort difficult and very expensive.

Many of the problems identified along Broadway are shared by Bryn Mawr. However, on Bryn Mawr these problems are more acute because the street is significantly narrower (115' width for Broadway versus 65' for Bryn Mawr) and there is no alley serving the buildings along the street. Furthermore, lot depths along Bryn Mawr are not uniform and range between 100' and 150'. Bryn Mawr currently serves as a major connector to Lake Shore Drive and carries a heavy traffic load. This combination of factors creates an environment that discourages new investment.

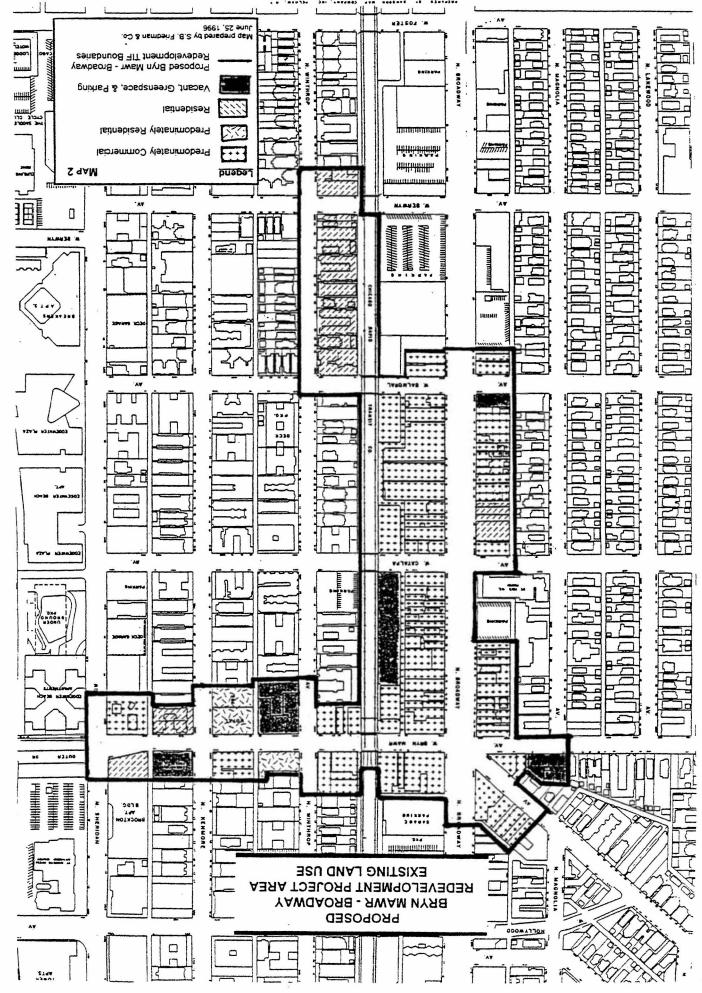
Another physical feature of the proposed RPA which detracts from its ability to compete in the marketplace is disruptions along the block face. This problem is particularly evident along Broadway. The disruptions of Broadway's block face include vacant lots, parking lots and businesses that do not rely upon nor receive pedestrian customers. The disruptions separate areas of commercial concentrations which discourages pedestrian traffic between stores, requires drivers to get on and off Broadway to reach nearby stores and impacts the overall vitality of the area. Furthermore, fragmented land ownership impedes redevelopment efforts by making it significantly more difficult to assemble large sites for new investment.

The age of the commercial structures, lack of investment by both the public and private sectors, existing land use patterns, area platting and block-face disruptions underlie the redevelopment needs of the RPA. Corresponding to the lack of property investment, and as a direct result of age, many of the proposed RPA buildings have been poorly retrofitting which has contributed to making many of these buildings inadequately configured for modern commercial uses. The misguided reconfiguration of many of these structures has made them unprofitable investments. Property owners are not able to capture enough rental income to pay for the high levels of maintenance exhibited in the area and typically required of buildings 30 years of age or older.

Map 2 shows existing land uses in the RPA.

## Redevelopment Needs of the Area

The land use and existing conditions suggest the following general redevelopment needs for the RPA:



-04 #340:301

N

- Rehabilitate or redevelop major anchor building and opportunity sites, including the apartment hotels and commercial structures.
- Develop uses that conform to current zoning and are compatible with existing residential development.
- Rationalize and adjust the transportation system, loading and parking areas to effectively and directly serve the redeveloped RPA.
- Redevelop and/or rehabilitate parcels that suffer from economic and functional obsolescence and other factors that make them unsuitable for modern market-based uses.
- Streetscape right-of-ways and improve facades to create a common identity for the RPA as part of the larger Edgewater neighborhood.
- Make improvements to RPA infrastructure including streets, sewer and water lines, sidewalks, street lighting, electrical, and telecommunication facilities.
- Create physical and other improvements to reconfigure Bryn Mawr as a local commercial street from its current high volume commuter thoroughfare supporting Lake Shore Drive.
- Stabilize and/or clean up areas where there has been little private and public investment, where there are deleterious land uses, functional/economic obsolescence, and other conditions that are detrimental to the economic vitality of the RPA. Efforts would include, but not be limited to, facade enhancement, general maintenance assistance, commercial signage, and other programs.
- Maintain and rehabilitate the CTA station and viaduct in a manner consistent with, and complementary to, the surrounding neighborhood, including station renovation and viaduct treatments.
- Provide incentives to encourage assembly of redevelopment sites attractive for contemporary development.
- Leverage limited local resources, both public and private, to attract additional public and private investment to the RPA.

The plan provides tools for the City and local community to encourage the private sector to undertake redevelopment and rehabilitation projects, as well as other improvements that serve the redevelopment interests of the local community and City. An integrated implementation strategy has been developed to address these needs and facilitate the sustainable redevelopment of the RPA. This strategy includes targeting anchor buildings for extensive rehabilitation or redevelopment activity. To support these specific projects and encourage future RPA investment, public resources, including tax increment financing, may be used to repair and modernize RPA infrastructure, create an identity for the community, and prepare sites for redevelopment. Land assembly activity may occur to consolidate vacant or blighted sites for future private sector redevelopment activities and/or to assist private developers with acquisition.

## 3. Conservation Area Conditions Existing in the RPA

#### Criteria for Designation

The Act sets forth specific eligibility criteria which must be present to a meaningful extent within the RPA at the time of its designation in order for the area to qualify for designation as a Conservation Area. These criteria are discussed in detail in the Eligibility Study for the RPA, which is a supporting document of this plan. By law, a "redevelopment project area" is:

an area designated by the municipality. . . in respect to which the municipality has made findings that there exist conditions which cause the area to be classified as a blighted area or a conservation area, or a combination of both blighted areas and conservation area.

As set forth in the Act, a "conservation area" means

...any improved area within the boundaries of a redevelopment project area located within the territorial limits of the municipality in which 50% or more of the structures in the area have an age of 35 years or more. Such an area is not yet a blighted area but because of a combination of 3 or more of the following factors: dilapidation; obsolescence; deterioration; illegal use of individual structures; presence of structures below minimum code standards; abandonment; excessive vacancies; overcrowding of structures and community facilities; lack of ventilation, light or sanitary facilities; inadequate utilities; excessive land coverage; deleterious land use or layout; depreciation of physical maintenance; lack of community planning, is detrimental to the public safety, health, morals, or welfare and such an area may become a blighted area.

#### **Conservation Area Factors**

To qualify for designation, the RPA must meet the age requirement plus any three other eligibility factors. Six factors (in addition to age) are present to a meaningful extent and are reasonably distributed throughout the RPA, including:

- Depreciation of Physical Maintenance
- Obsolescence
- Excessive Vacancies
- Excessive Land Coverage
- Deleterious Land Use/Layout
- Lack of Community Planning.

All blocks within the RPA satisfy the age requirements and display at least three additional Eligibility Factors. The following are present in the RPA:

Age. 50% or more of the structures within the RPA must be 35 years or older.

Of the approximately 93 buildings examined, 79 have been determined to be in excess of 35 years of age. This is 85% of the total buildings within the RPA.

**Depreciation of Physical Maintenance.** Depreciation of physical maintenance refers to the effects of deferred maintenance and the lack of maintenance of the buildings, surrounding parking areas, and public improvements, including alleys, walks, streets, and viaducts.

Of the 93 buildings in the RPA, 87 of these buildings or 94% of the structures exhibit some deferred maintenance of windows and window frames, doors and door frames, exterior walls, canopies, fascias, awnings, gutters, roofs and shingles, and related premises including fences surrounding or buffering property. In addition, areas of the el track infrastructure, some alleys, sidewalks, curbs and gutters, and street pavement are mostly in poor condition with irregular and patched surfaces. This Eligibility Factor is overwhelmingly present on all 14 of the City blocks examined within the RPA.

Obsolescence. There are two forms of obsolescence: functional and economic.

**Functional Obsolescence.** Buildings become functionally obsolescent when they contain characteristics or deficiencies which limit the use and marketability of such buildings after the original intended use ceases. The characteristics of functionally obsolete buildings or properties may include loss in value to a building or property resulting from initially poor physical construction, design, or layout; the improper orientation of the building on its parcel site; or the cessation of functional operations due to a loss of the intended user followed by an inability to physically modify the building for future users.

**Economic Obsolescence.** Economic obsolescence is normally a result of adverse conditions which cause some degree of market rejection and, hence, depreciation in market values. Typically, buildings classified as dilapidated and buildings which contain vacant space are characterized by problem conditions which may not be economically curable, resulting in net rental losses and/or depreciation in market value.

62 of the buildings in the RPA exhibit either functional obsolescense, economic obsolescense, or some combination of both. This factor affects 67% of the area buildings and is found on 11 of the 14 City blocks and is reasonably distributed throughout the area.

**Excessive Vacancies.** Excessive vacancies refers to the presence of buildings or sites which are unoccupied or underutilized and which have an adverse influence upon other properties within the RPA because of the frequency or the duration of vacancies. Excessive vacancies include properties which evidence no apparent effort directed toward their occupancy or utilization.

Bryn Mawr/Broadway Redevelopment Project Area

Of 93 buildings in the RPA, 27 of them have at least one commercial space vacant, sometimes more than one space.

- 41 commercial buildings located within the RPA:
  - 8 are completely vacant, with no business activity occurring on the site
  - 4 exclusively commercial buildings are partially utilized.
- 35 mixed-use commercial/residential properties
  - 15 buildings have some or all of their commercial space currently vacant and available for use

Excessive vacancies are present on 12 of the 14 blocks examined in the RPA and this eligibility factor is reasonably distributed throughout the RPA.

**Excessive Land Coverage.** Excessive land coverage refers to the over-intensive use of property and the crowding of buildings and accessory facilities onto a site that minimizes available areas for off-street parking.

Of the 93 buildings in the RPA, 66 buildings, or 71% of the total, exhibit excessive land coverage. This Eligibility Factor is present on 13 of the 14 City blocks within the RPA and is reasonably distributed throughout the area.

**Deleterious Land Use or Layout.** Deleterious land use refers to the existence of incompatible land use relationships, buildings or properties occupied by inappropriate uses that may be considered noxious, offensive or environmentally unsuitable.

Deleterious layout includes, but is not limited to, evidence of improper or obsolete platting of land; inadequate street or alley layout; and parcels of land which are inadequate in size or shape to meet contemporary development standards. It also includes evidence of improper layout or development of buildings on parcels and in relation to other buildings.

Of the 93 buildings in the RPA, 37 buildings, or 40% of the total, exhibit deleterious land uses or layout. Therefore, this Eligibility Factor is present and is reasonably distributed throughout the RPA on 10 of the 14 City blocks contained within the RPA.

Lack of Community Planning. Lack of Community Planning refers to the development or redevelopment of a specific area, neighborhood, or community without benefit of guidance or precedent; with no consideration of zoning, policy or subdivision of land; and without grass roots and community input coordinated by an appropriate City official or agency into how best to utilize the properties in the area consistent with these policies. The neighborhood was developed prior to the implementation of zoning, land use planning and community participation processes. Therefore, for the purposes of this eligibility factor, the RPA has not benefited from contemporary planning practices.

Lack of community planning is present throughout the RPA because it was developed without the benefit or guidance of overall community planning and policy. All of the

properties and buildings within the RPA evidence a lack of community planning which is present on all 14 City blocks of the RPA.

#### Conclusion

Based upon the qualification requirements of the Act, this RPA meets the eligibility criteria for designation as a Conservation Area. Six (6) of the fourteen (14) Eligibility Factors cited in the Act are present to a meaningful extent and are reasonably distributed throughout the RPA. These Eligibility Factors are Depreciation of Physical Maintenance; Obsolescence; Deleterious Land Use or Layout; Excessive Vacancies; Excessive Land Coverage; and Lack of Community Planning. In addition to these Eligibility Factors, deterioration has been documented in two buildings.

#### Goals, Objectives and Strategies

Goals, objectives and strategies are designed to address the needs of the community and to form the overall framework of the plan for the use of tax increment funds that are anticipated from the RPA. The overall goal of the RPA generally outlines the reasons why the RPA is to be created. This goal is followed by more specific objectives regarding what the plan is designed to accomplish, key strategies and projects that are important to the community. These are followed by specific projects that are important to the community.

#### Goal

The overall goal of the redevelopment plan is to provide the directions and mechanisms necessary for the self-sustaining revitalization of the RPA in a manner that supports the surrounding residential neighborhoods. This goal is to be achieved through an integrated and comprehensive strategy that utilizes both public and private resources.

#### Objectives

Four broad objectives support the broader overall goal of area-wide revitalization of the RPA and the Edgewater neighborhood. These include:

- Rehabilitate and upgrade existing housing in the RPA which supports the retention of a diverse population base in the neighborhood.
- Revitalize Bryn Mawr between Sheridan Road and Magnolia as a neighborhood-oriented mixed-use business, residential and service district.
- Encourage the enhanced development of Broadway as a mixed-use district meeting contemporary physical development requirements consistent with the urban character of the neighborhood.
- Enhance the sense of common identity in Edgewater by tying together the many subcommunities with streetscaping and urban design projects.

#### Strategies

These objectives will be implemented through five specific and integrated strategies. These are:

#### • Target Anchor Buildings and Opportunity Sites

The rehabilitation of key anchor building and redevelopment of key opportunity sites are the

highest priority projects in the RPA. Because of their size, location and prominence, these are improvements and projects that are anticipated to directly and indirectly impact more than just the project site. Once completed, these projects are expected to stimulate both physical and economic private investment and enhance the RPA and surrounding area.

## • Encourage Private Sector Activities

Through public/private partnerships, the City and local community may provide financial and other assistance to encourage the private sector to undertake redevelopment and rehabilitation projects and other improvements that are consistent with the goals of the community and this plan.

## • Public Improvements

A series of public improvements along Broadway and Bryn Mawr may be designed and implemented to help define the RPA as well as prepare sites in the RPA for anticipated private investment.

## • Selected Acquisition and Land Assembly

Selected buildings and vacant sites throughout the RPA may be acquired and assembled to attract future private investment and development. The consolidated ownership of these sites will make them easier to market to potential community developers and streamline the redevelopment process. In addition, assistance may be provided to private developers seeking to acquire land and assemble sites in order to undertake projects supportive of this plan.

## • Leveraging Funds for Other Improvements

Remaining uncommitted resources may be used to fund appropriate physical improvements and economic development activities consistent with the Act, and to leverage additional public and private resources to continue the ongoing comprehensive redevelopment of the RPA and surrounding area.

## Redevelopment Plan Elements

There are three general categories of activities that may be supported by tax increment funds under the provisions of the Act:

## Development/Redevelopment/Rehabilitation Activities, including:

Assembly of Sites, Demolition and Site Preparation Provision for Soil and Site Improvements Interest Write-down Rehabilitation Costs Provision for Relocation Costs Environmental Remediation

Public Improvements, including:

Provision or Rehabilitation of Public Improvements and Facilities Capital Costs

Administrative Support and Financing, including: Job Training and Related Educational Programs Analysis, Administration, Studies, Legal, et al. Financing Costs Payments in Lieu of Taxes

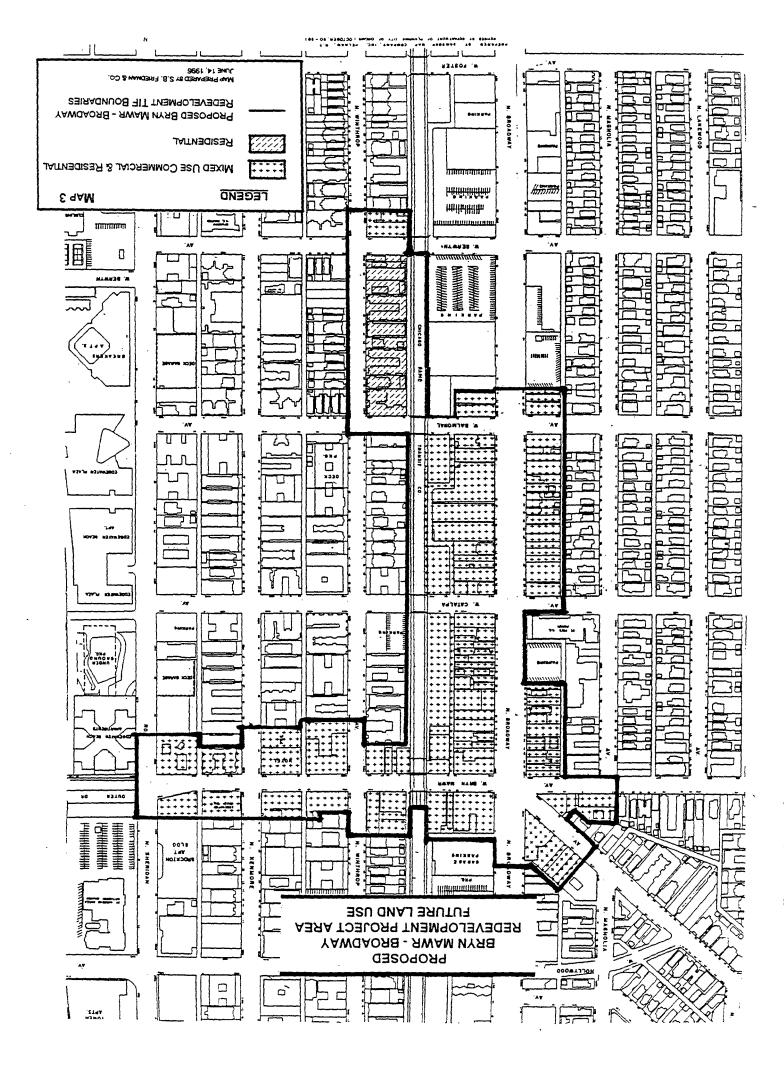
A number of key types of projects, activities and improvements were identified for the RPA. These activities are those which could be undertaken as resources become available. As community needs and market conditions change, it is likely that additional projects may be suggested throughout the life of the RPA. To the extent that these projects are consistent with the goals of this plan and the related costs are eligible under the Act, these projects may be considered for funding.

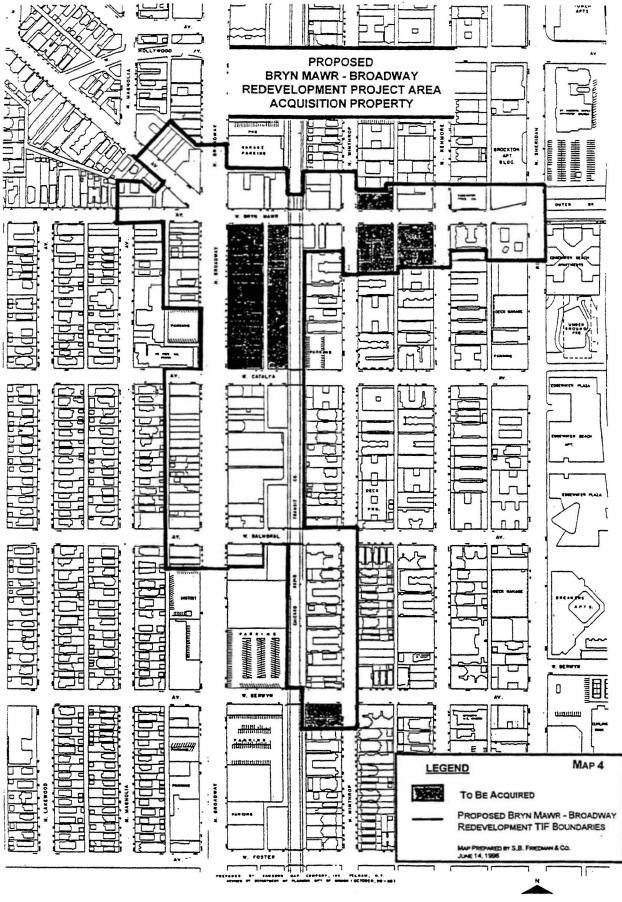
• Apartment Hotel Rehabilitation. Two existing apartment hotels within the project area have been targeted for rehabilitation. Both are prominent anchor building and contain 371 apartment units totaling over 170,000 square feet and 10 ground floor commercial spaces totaling 14,200 square feet.

Using both historic and low-income tax credits, the buildings would be redeveloped for low and moderate income residents.

It is anticipated that TIF funds will be used to cover eligible costs of the developer in order to facilitate the rehabilitation and marketing of the residential and commercial spaces in the two buildings. This assistance may be structured to include a combination of grants, direct low interest loans, pledged tax increment revenues, and other financing mechanisms allowable under the Act.

- Bryn Mawr Corridor. This corridor generally includes all of the parcels along Bryn Mawr Avenue from the east side of Sheridan to the west side of Magnolia, as well the parcels along the north side of Ridge from Broadway to Magnolia. Within this area there are several significant buildings which are in need of extensive rehabilitation. Activities to be undertaken in this corridor include, without limitation:
  - Acquisition of key buildings
  - Rehabilitation assistance including facade and commercial rehabilitation assistance
  - Rehabilitation of public infrastructure
  - Redevelopment and rehabilitation of other buildings within the area in accordance with eligible expenditures and activities.





00 30 0 100 704

# 5. Financial Plan

#### **Eligible Costs**

The Act outlines several categories of expenditures that can be funded using tax increment revenues. These expenditures -- referred to as eligible costs -- include all reasonable or necessary costs incurred or estimated to be incurred, and any such costs incidental to this plan pursuant to the Act. Such costs may include, without limitation, the following:

- 1. Costs of studies, surveys, development of plans and specifications, implementation and administration of the redevelopment plan, including but not limited to staff and professional service costs for architectural, engineering, development advisors, development managers, legal, marketing, financial, planning or other services, related hard and soft costs, and other related expenses, provided, however, that no such charges may be based on a percentage of the tax increment collected;
- 2. Property assembly costs, including but not limited to acquisition of land and other property, real or personal, or rights or interest therein, demolition of buildings, and clearing and grading of land;
- 3. Costs of rehabilitation, reconstruction or repair or remodeling of existing public or private buildings or fixtures;
- 4. Costs of the construction of public works or improvements;
- 5. Costs of job training and retraining projects;
- 6. Financing costs, including but not limited to all necessary and incidental expenses related to the issuance of obligations and which may include payment of interest on any obligations issued hereunder accruing during the estimated period of construction of any redevelopment project for which such obligations are issued and for not exceeding 36 months thereafter and including reasonable reserves related thereto;
- 7. All or a portion of a taxing district's capital costs resulting from the redevelopment project necessarily incurred or to be incurred in furtherance of the objectives of the redevelopment plan and project, to the extent the municipality by written agreement accepts and approves such costs;
- 8. Relocation costs to the extent that a municipality determines that relocation costs shall be paid or is required to make payment of relocation costs by federal or state law;
- 9. Payment in lieu of taxes;

#### Bryn Mawr/Broadway Redevelopment Project Area

- Costs of job training, advanced vocational education or career education, including but not 10. limited to courses in occupational, semi-technical or technical fields leading directly to employment, incurred by one or more taxing districts, provided that such costs (i) are related to the establishment and maintenance of additional job training, advanced vocational education or career education programs for persons employed or to be employed by employers located in the redevelopment project area; and (ii) when incurred by a taxing district or taxing districts other than the municipality, are set forth in a written agreement by or among the municipality and taxing district(s), which agreement describes the program to be undertaken, including but not limited, to the number of employees to be trained, a description of the training and services to be provided, the number and type of positions available or to be available, itemized costs of the program and sources of funds to pay for the same, and the term of the agreement. Such costs include, specifically, the payment by the community college district of costs pursuant to Sections 3-37, 3-38, 3-40 and 3-41.1 of the Public and Community College Act and by the school districts of cost pursuant to Section 10-22.20a and 10-23.3a of the School Code.
- 11. Interest costs incurred by a developer or other user related to the construction, renovation or rehabilitation of a redevelopment project provided that:
  - a. Such costs are to be paid directly from the special tax allocation fund established pursuant to the Act;
  - b. Such payments in any one year may not exceed thirty percent (30%) of the annual interest costs incurred by the user with regard to the development project during that year;
  - c. If there are not sufficient funds available in the special tax allocation fund to make the payment pursuant to this paragraph (6) then the amount so due shall accrue and be payable when sufficient funds are available in the special tax allocation fund; and
  - d. The total of such interest payments paid pursuant to the Act may not exceed thirty percent (30%) of the total of (i) cost paid or incurred by the user for the redevelopment project plus (ii) redevelopment project costs excluding any property assembly costs and any relocation costs incurred by a municipality pursuant to the Act.
- 12. Unless explicitly stated in the Act, the cost of construction of new privately owned buildings shall not be an eligible redevelopment project cost.

#### Estimated Redevelopment Project Costs

The estimated costs of this plan are shown in Table 1. To the extent that municipal obligations have been issued to pay for such costs incurred prior to, but in anticipation of, the adoption of tax increment financing, the City shall be reimbursed for such costs. The total cost provides an upper limit on expenditures (exclusive of capitalized interest, issuance costs, interest, and other financing costs). Within this limit, adjustments may be made in line items without amendment to this document/plan. Additional funding in the form of State and Federal grants, private developers'

Bryn Mawr/Broadway Redevelopment Project Area

contributions and other outside sources may be pursued by the City as a means of financing improvement and facilities which are of benefit to the general community.

# TABLE 1ESTIMATED TIF ELIGIBLE COSTS

PROJECTS/IMPROVEMENTS	ESTIMATED COSTS*
Land Acquisition	\$ 2,275,000
Site Preparation/Environmental Remediation	\$ 500,000
Demolition	\$ 500,000
Rehabilitation	\$11,000,000
Public Improvements	\$ 1,700,000
Job Training	\$ 25,000
Interest Subsidy	\$ 1,000,000
Planning, Legal, Professional	\$ 250,000
Relocation	<u>\$ 150,000</u>
TOTAL REDEVELOPMENT	
PROJECT COSTS	\$ 17,400,000

\* Exclusive of capitalized interest, issuance costs and other financing costs

All costs are 1996 dollars. In addition to the above listed costs, each issue of bonds or other securities issued to finance a phase of the project may include an amount of proceeds sufficient to pay customary and reasonable charges associated with the issuance of such obligations. Adjustments to the estimated line item costs above are expected.

Each individual project will be evaluated in light of projected private development and resulting incremental tax revenues as it is considered for public financing under the provisions of the Act. These costs <u>do not</u> include that portion of each project's total costs financed from private funds or non-TIF public resources. The totals of line items are not intended to place a total limit on the described expenditures. Adjustments may be made in line items within the total, either increasing or decreasing line item costs for redevelopment costs.

#### Phasing and Scheduling of the Redevelopment

The initiator of each project shall be required to submit a current schedule for implementation, which shall be revised as necessary. Where tax increment funds are used to pay eligible costs, expenditures by the City shall be coordinated to coincide on a reasonable basis with the actual redevelopment expenditures of the developer(s). The completion date for the RPA plan shall be no later that 23 years from the date the ordinance establishing the RPA is adopted by the City Council, unless extended or amended pursuant to the Act, as amended from time to time.

## Sources of Funds to Pay Costs

Funds necessary to pay for redevelopment project costs and/or municipal obligations which have been issued or incurred to pay for such costs are to be derived principally from tax increment revenues and/or proceeds from municipal obligations which have as a revenue source tax increment revenue. To secure the issuance of these obligation, the City may permit the utilization of guarantees, deposits, reserves, and/or other forms of security made available by private sector developers.

The tax increment revenue which will be used to fund tax increment obligations and eligible redevelopment project costs shall be the incremental real property tax revenues. Incremental real property tax revenue is attributable to the increase the current equalized assessed valuation of each taxable lot, block, tract, or parcel of real property in the redevelopment project area over and above the certified initial equalized assessed value of each such property. Without the use of such incremental revenues, the redevelopment project area is not likely to redevelop.

Other sources of funds which may be used to pay for development costs and associated obligations issued or incurred include land disposition proceeds, state and federal grants, investment income, private investor and financial institution funds, and other sources of funds and revenues as the municipality may from time to time deem appropriate such as municipal sales tax revenues, municipal amusement taxes, and other sources.

Revenues from this redevelopment project area may be made available to support any contiguous TIF district/redevelopment project area, and revenues in this TIF district/redevelopment area may be supplemented by revenues generated by other such contiguous areas. This "sharing" may be made without modification to this document so long as the revenues made available to the contiguous area at no time exceed the Total Redevelopment Costs described on Table 1 (unless otherwise amended).

The proposed Bryn Mawr/Broadway RPA (presented in this plan) and the existing Edgewater RPA are contiguous to one another, and the City finds that the goals, objectives and financial success of said areas to be interdependent. The City further finds that it is in the best interest of the City and in the furtherance of the purposes of the Act that net revenues from each area be made available to support the other. The City therefore proposes to utilize net incremental property and sales tax revenues (as allowed by law) received from one area to pay eligible redevelopment project costs, or obligations to pay such costs, in the other area, and vice versa. The amount of revenues from Edgewater TIF area made available to support the Bryn Mawr/Broadway TIF area shall not at any time exceed the Total Project Cost described in Table 1 (unless otherwise modified).

The redevelopment plan for the existing Edgewater TIF area will be amended and modified to add appropriate and parallel language to allow for sharing of revenues between the districts.

#### Issuance of Obligations

To finance project costs, a municipality may issue general obligation bonds or obligations secured by the anticipated tax increment revenue generated within the district/redevelopment project area, or the City may permit the utilization of guarantees, deposits or other forms of security made available by private sector developers to secure such obligation. In addition, a municipality may pledge toward payment of such obligations any part or any combination of the following: (a) net revenues of all or part of any redevelopment project; (b) taxes levied and collected on any or all property in the municipality; (c) the full faith and credit of the municipality; (d) a mortgage on one or more properties located within the redevelopment project area; or, (e) any other taxes or anticipated receipts that the municipality may lawfully pledge.

All obligations issued by the City pursuant to this plan and the Act shall be retired within twentythree (23) years from the adoption of the ordinance approving the original redevelopment project area. Also, the final maturity date of any such obligations which are issued may not be later than 20 years from their respective dates of issue. One or more of a series of obligations may be sold at one or more times in order to implement this plan. The amounts payable in any year as principal and interest on all obligations issued by the City shall not exceed the amounts available, or projected to be available, from tax increment revenues and from such bond sinking funds or other sources of funds (including ad valorem taxes) as may be provided by ordinance. Obligations may be of a parity or senior/junior lien nature. Obligations issued may be serial or term maturities, and may or may not be subject to mandatory, sinking fund, or optional redemptions.

Tax increment revenues shall be used for the scheduled and/or early retirement of obligations, and for reserves, bond sinking funds and redevelopment project costs, and, to the extent that real property tax increment is not required for such purposes, shall be declared surplus and shall then become available for distribution annually to taxing districts in the project area in the manner provided by the Act.

#### Most Recent Equalized Assessed Valuation of Properties in the Redevelopment Project Area

The purpose of identifying the most recent EAV of the redevelopment project area is to provide an estimate of the initial EAV which the Cook County Clerk will certify for the purpose of annually calculating the incremental EAV and incremental property taxes of the RPA. The total 1994 EAV for the entire redevelopment area is approximately \$17,500,000. Once certified, this EAV will serve as the Initial Equalized Assessed Valuation, unless the 1995 state equalization factor is certified by the Illinois Department of Revenue prior to the adoption of the ordinances establishing the RPA in which event the total 1995 EAVs for the area shall be in the Initial EAV.

#### Anticipated Equalized Assessed Valuation

By the year 2019 when the TIF is terminated, it is estimated that the EAV for the redevelopment project area will be approximately \$33,700,000. This estimate is based on several key assumptions, including: 1) the rehabilitation of the residential hotels will be completed in 1999; 2) the impact of

inflation upon the EAV of all properties located within the RPA will be 3% per year with its cumulative impact occurring in each triennial reassessment year; 3) the most recent state multiplier of 2.1135 as applied to the 1994 assessed value will remain unchanged; and 4) for the duration of the RPA, the tax rate for the area is assumed to be 9% and stable throughout the life of the RPA.

# 6. Required Findings and Tests

#### Lack of Growth and Private Investment

The municipality is required to evaluate whether or not the area has been subject to growth and private investment and must substantiate a finding of lack of such investment prior to establishing a tax incremental financing district.

The redevelopment project area on the whole has not been subject to growth and development through investment by private enterprise. The lack of private investment is evidenced by the the lack of new development projects initiated or completed within the area. Eighty of 93 buildings, or 90% of the total, are over 35 years of age. Only 9 have been built since 1960.

An analysis of building permit data was conducted for the purposes of demonstrating "lack of private investment" in the proposed Bryn Mawr Redevelopment Project Area. The data was compiled by census tracts (0305, 0306, 0307, 0308) for the period 1991-1995. The analysis revealed that there has been \$725,261 worth of investment in the RPA over this period of time, however repairs ordered by the City of Chicago Department of Buildings (DOB) accounted for 29.48% (\$213,800) of this total. These property investments cannot be considered voluntary, nor can it be assumed that they would have occurred without the code violation orders. Accordingly, the voluntary property investments were \$511,461.

The voluntary property investments account for less than 1% of the total 1994 estimated property market value for the proposed Bryn Mawr - Broadway RPA (\$54,656,568). If we include the code violation repairs this percentage marginally increases to 1.33% of total 1994 property values.

The largest share of investment went toward building maintenance and repair activities -- both voluntary and involuntary -- which is directly related to age of structure. This pattern of investment reinforces one of the eligibility findings which asserts that a majority of the buildings are beyond 35 years of age. By adding the DOB code violation expenses and voluntary investment data, total investments in building repairs account for 67.47% (\$489,311) of the property investments in the proposed Bryn Mawr - Broadway RPA between 1991 and 1995.

Again, the types of investment are representative of the physical needs found within the TIF. For instance, the TIF Eligibility Stability indicated that many of the buildings suffer from obsolete layouts which impede their ability to compete as effective structures in the commercial real estate market. Accordingly, the second largest share of investment went toward building alteration activities (\$158,950, 21.92% of total investments). Owners typically will invest in structural alteration to make their buildings attractive to real estate markets after they are no longer competitive in their current configuration.

New construction accounted for only 4.89% (\$35,500) of the private investment share over the 1991-1995 time period. This investment went only toward the insertion of new underground storage tanks and did not include any investment in new above-ground structures.

Bryn Mawr/Broadway Redevelopment Project Area

The following table summarizes the distribution of building permit data by activity between 1991 and 1995 for the proposed RPA.

Activity	Total Expenditures	Percent of Total (1991-1995)
Structural Addition	\$35,000	4.83%
Alteration Existing Usage	\$158,950	21.92%
Alteration New Usage	\$6,500	0.90%
New Construction	\$35,500	4.89%
Repairs General	\$275,511	37.98%
Repairs Order of Building Dept.	\$213,800	29.48%
TOTAL AREA INVESTMENT (1991-1995)	\$725,261	100.0%

 TABLE 2

 BRYN MAWR - BROADWAY BUILDING PERMIT ANALYSIS

Although some rehabilitation has occurred on a limited and scattered basis, the RPA as a whole has not been subject to such growth and development. This lack of investment is evidenced by the continued existence of vacant and underutilized parcels and buildings, depreciation of physical maintenance, and other factors cited in the Eligibility Study. It is clear that private investment in revitalization and redevelopment has not occurred to overcome the conditions that currently exist.

Finding: The redevelopment project area (RPA) on the whole has not been subject to growth and development through investment by private enterprise and would not reasonably be anticipated to be developed without the adoption of the redevelopment plan.

#### But for....

The municipality is required to find that but for the designation of the TIF district and the use of tax increment financing, it is unlikely that any significant investment will occur in the proposed RPA.

The financial projections for the rehabilitation of the large residential hotels in the neighborhood were evaluated. The financial projections indicate that there is a significant gap in financing that can be filled with TIF funds. No other sources are available. Accordingly, but for creation of the TIF, these projects, which would contribute substantially to area-wide revitalization, are unlikely to occur without TIF designation for the proposed Bryn Mawr - Broadway RPA.

#### Conformance to the Plans of the Municipality

The proposed redevelopment area and plan must conform to the comprehensive plan for the municipality, conform to the strategic economic development plans or include land uses that have

been approved by the planning commission.

The proposed land use of the RPA is consistent with the zoning of the area as most recently revised and amended. Further, this plan must be reviewed and approved by the Chicago Plan Commission prior to its adoption by the City Council.

Finding: The redevelopment plan and project conform to plans for the development of the municipality as a whole and include land uses that have been approved by the planning commission of the municipality.

#### Dates of Completion

This redevelopment project shall be completed and all obligations retired by November, 2019.

#### Financial Impact of the Redevelopment Project

Without the adoption of this plan, and tax increment financing, the redevelopment project area is not reasonably expected to be redeveloped by private enterprise. There is a real prospect that blighting conditions will continue to exist and spread, and the whole area will become less attractive for the maintenance and improvement of existing buildings and sites. The possibility of the erosion of the assessed value of property which would result from the lack of a concerted effort by the City to stimulate revitalization and redevelopment could lead to a reduction of real estate tax revenue to all taxing districts.

This document describes the comprehensive redevelopment program proposed to be undertaken by the City to create an environment in which private investment can reasonably occur. The redevelopment program will be staged with various developments taking place over a period of years. If a redevelopment project is successful, various new projects will be undertaken that will assist in alleviating blighting conditions, creating new jobs and promoting rehabilitation and development in the area.

This redevelopment plan and project is expected to have short and long term financial impacts on the affected taxing districts. During the period when tax increment financing is utilized, real estate tax increment revenues (from the increases in Equalized Assessed Valuation [EAV] over and above the certified initial EAV established at the time of adoption of this document) may be used to pay eligible redevelopment project costs for the TIF district. At the end of the TIF time period, the real estate tax revenues resulting from the redevelopment of the area will be distributed to all taxing district levying taxes against property located in the district.

#### Demand on Taxing District Services

The following major taxing districts presently levy taxes on properties located within the plan area:

City of Chicago

Chicago Board of Education Chicago School Finance Authority Chicago Park District Chicago Community College District Metropolitan Water Reclamation District County of Cook Cook County Forest Preserve District

The proposed redevelopment plan involves the acquisition of vacant land and existing buildings, underutilized parcels and buildings, construction of new commercial and residential buildings, improvement/ rehabilitation of existing buildings, provision of new and/or improved public facilities and infrastructure, and other activities as outlined in this document. Based on the fully developed status of the area, its predominately commercial use, and anticipated use of the properties, the financial burden of this plan upon these taxing districts is expected to be negligible.

Non-residential development, such as retail, commercial, office, hotel, public and institutional uses, should not cause significant increases in demand for services or capital improvement on any of the above taxing districts except the Metropolitan Water Reclamation District. Replacement of vacant and under-utilized buildings and sites with active and more intensive uses is anticipated to result in additional demands on services and facilities provided by the District. However, it is expected that any increase in such demand can be handled by existing facilities, and that increased usage will be compensated through use charges. Additional costs to the City for police, fire and sanitation services are expected to be minimal since the area involved is currently developed and receives such services. In addition, to the extent that the revitalization efforts result in reduced crime and physical improvements that reduce the risk of fire, the redevelopment plan may actually result in some savings in such costs.

Depending on the market served and the capacity of existing facilities, the limited amount of residential development expected for the RPA may cause some increased demand for services or capital improvements of the following taxing bodies: Board of Education, Community College District, Chicago Park District, the Metropolitan Water Reclamation District, and the City. These costs may include, but are not limited to, the provision of additional public and open space, additional demands for police, fire, sanitary and educational services, and other similar costs.

The character of development expected as a result of the proposed redevelopment is such that impacts to these bodies should be minimal. Among the major projects is a rehabilitation of existing, occupied apartment hotels. This will not necessarily increase or decrease the total population or the resulting demand for services.

Given the preliminary nature of the proposed development plan, specific fiscal impacts cannot be accurately assessed within the scope of this plan.

## Program to Address Financial and Service Impact

As described in detail in prior sections of this report, the complete scale and amount of development in the project area cannot be predicted with complete certainty at this time and the demand for services provided by those taxing districts cannot be quantified at this time.

The City may provide public improvements and facilities to service the project area. It is likely that any potential improvements may mitigate some of the additional service and capital demands of this redevelopment plan and project.

# 7. Provision for Amending Action Plan

This Redevelopment Plan and Project document may be amended pursuant to the provisions of the Act.

# 8. Affirmative Action Plan

The City is committed to and will affirmatively implement the following principles with respect to this redevelopment plan and project.

- A. The assurance of equal opportunity in all personnel and employment actions with respect to this redevelopment plan and project, including but not limited to hiring, training, transfer, promotion, discipline, fringe benefits, salary, employment working conditions, terminations, etc. without regard to race, color, religion, sex, age, handicapped status, national origin, sexual preference, creed or ancestry.
- B. Redeveloper will meet City standards for participation of Minority Business Enterprise and Women Business Enterprise businesses as required in redevelopment agreements.
- C. The commitment to affirmative action and non-discrimination will ensure that all members of the protected groups are sought out to compete for all job openings and promotional opportunities.

-----

JULY 8, 1996

#### BRYN MAWR - BROADWAY REDEVELOPMENT PROJECT AREA LEGAL DESCRIPTION

manman constal

THAT PART OF THE SOUTH HALF OF SECTION 5 AND THE NORTH HALF OF SECTION 8, BOTH IN TOWNSHIP 40 NORTH, RANGE 14, EAST OF THE THIRD PRINCIPAL MERIDIAN, DESCRIBED AS FOLLOWS; BEGINNING AT THE INTERSECTION OF THE EAST LINE OF WINTHROP AVENUE WITH THE EASTERLY EXTENSION OF THE SOUTH LINE OF LOT 2 IN BLOCK 10 OF JOHN LEWIS COCKRAN'S SUBDIVISION, A SUBDIVISION OF THE WEST HALF OF THE NORTHEAST (RACTIONAL QUARTER OF SAID SECTION 8: THENCE WEST, ALONG SAID EASTERLY EXTENSION AND THE SOUTH LINE OF SAID LOT 2 AND ITS WESTERLY EXTENSION TO THE WEST LINE OF A 15 FOOT ALLEY ADJOINING SAID LOT 2; THENCE NORTH ALONG THE AFOREDESCRIBED WEST LINE OF A 15 FOOT ALLEY, TO THE NORTH LINE OF BERWYN AVENUE; THENCE WEST, ALONG SAID NORTH LINE OF BERWYN AVENUE TO THE SOUTHEAST CORNER OF LOT 13 IN BLOCK 9 IN SAID JOHN LEWIS COCKRAN'S SUBDIVISION; THENCE NORTH, ALONG THE EAST LINE OF SAID LOT 13 IN BLOCK 9 AND IT'S NORTHERLY EXTENSION TO THE SOUTH LINE OF BALMORAL AVENUE AT THE NORTHEAST CORNER OF LOT 28 IN SAID BLOCK 9; THENCE WEST, ALONG SAID SOUTH LINE OF BALMORAL AVENUE TO THE NORTHEAST CORNER OF LOT 26 IN SAID BLOCK 9; THENCE SOUTH ALONG THE EAST LINE OF LOT 26 AND LOT 25 IN SAID BLOCK 9, TO THE SOUTHEAST CORNER OF SAID LOT 25: THENCE WEST ALONG THE SOUTH LINE OF SAID LOT 25 TO THE SOUTHWEST CORNER THEREOF, ALSO BEING THE EAST LINE OF NORTH BROADWAY; THENCE SOUTH ALONG THE AFOREDESCRIBED EAST LINE OF NORTH BROADWAY TO THE EASTERLY EXTENSION OF THE SOUT I LINE OF LOT 4 IN BLOCK 9 IN COCKRAN'S THIRD ADDITION TO EDGEWATER, IN THE EAST HALF OF THE NORTHWEST QUARTER OF SAID SECTION 8; THENCE WEST, ALONG THE SOUTH LINE OF SAID LOT 4 IN BLOCK 9 OF COCKRAN'S THIRD ADDITION AND ITS WESTERLY EXTENSION, TC THE WEST LINE OF A 16 FOOT ALLEY ADJOINING SAID LOT 4; THENCE NORTH, ALONG THE AFOREDESCRIBED WEST LINE OF A 16 FOOT ALLEY, TO THE SOUTH LINE OF BALMORAL AVENUE; THENCE NORTH, TO THE NORTH LINE OF SAID BALMORAL AVENUE, AT THE INTERSECTION WITH THE V.'EST LINE OF A 16 FOOT WIDE ALLEY IN BLOCK 8 IN SAID COCKRAN'S THIRD ADDITION; THENCE NORTH, ALONG THE AFOREDESCRIBED WEST LINE OF A 16 FOOT ALLEY IN BLOCK 8 AND ITS NORTHERLY EXTENSION, TO THE NORTH LINE OF CATALPA AVENUE; THENCE EAST, TO THE WEST LINE OF SAID NORTH BROADWAY; THENCE NORTH, ALONG SAID WEST LINE OF NORTH BROADWAY, TO THE SOUTH LINE OF THE NORTH 10 FEET OF LOT 15 IN BLOCK 1 IN SAID COCKRAN'S THIRD ADDITION; THENCE WEST ALONG THE AFOREDESCRIBED SOUTH LINE OF THE NORTH 10 FEET OF LOT 15 IN BLOCK 1, TO THE WEST LINE OF A 16 FOOT ALLEY LOCATED IN SAID BLOCK 1 IN COCKRAN'S THIRD Engineers ADDITION; THENCE NORTH, ALONG THE AFOREDESCRIBED WEST LINE OF A 16 FOOT ALLEY LOCATED IN BLOCK 1, TO THE SOUTH LINE OF BRYN MAWR AVENUE; THENCE WEST, ALONG SAID Surveyors SOUTH LINE OF BRYN MAWR AVENUE, TO THE INTERSECTION OF THE SC UTHERLY EXTENSION OF THE WEST LINE OF LOT 7 IN TURCK'S SUBDIVISION, A RESUBDIVISION OF LOT 1 OF A SUBDIVISION OF THE EASTERLY 5.0116 ACRES SOUTH OF THE ROAD IN THE EAST HALF OF THE SOUTHWEST QUARTER OF SAID SECTION 5, SAID TURCK'S SUBDIVISION RECORDED MAY 8, 1899 AS DOCUMENT NUMBER 2814695; THENCE NORTH, ALONG THE AFOREDESCRIBED WEST LINE OF LOT 7 AND ITS SOUTHERLY EXTENSION, TO THE NORTHWEST CORNER OF SAID LOT 7; THENCE EAST, ALONG THE

Manhard Consulting, Ltd. 100 Wundlands Parkway Vernon Hills, IL 60061 847/634-5550 Fax 847/634-0095

W1002/004

Planners

1000,004



... ... ....

NORTH LINES OF SAID LOT 7, LOT 6, LOT 5 AND LOT 4 IN SAID TURCK' SUBDIVISION, TO A BEND IN SAID NORTH LINE OF SAID LOT 4; THENCE SOUTHEASTERLY, ALONG THE NORTHERLY LINES OF SAID LOT 4, LOT 3 AND LOT 2 TO THE NORTHEAST CORNER THEREOF; THENCE SOUTHEASTERLY, CONTINUING ALONG THE SOUTHEASTERLY EXTENSION OF THE AFORED ESCRIBED COURSE, 6 FEET; THENCE NORTHEASTERLY, ALONG A LINE PERPENDICULAR TO RIDGE AVENUE, TO THE SOUTHWESTERLY LINE OF RIDGE AVENUE; THENCE NORTHWESTERLY, ALONG SAID SOUTHWESTERLY LINE OF RIDGE AVENUE TO THE INTERSECTION WITH THE SOUTHWESTERLY EXTENSION OF THE NORTHWESTERLY LINE OF LOT 27 IN BLOCK 9 IN ( AIRNDUFF'S ADDITION TO EDGEWATER RECORDED APRIL 25, 1888 AS DOCUMENT NUMBER 948404; THENCE NORTHEASTERLY, ALONG THE AFOREDESCRIBED NORTHWESTERLY LINE OF LOT 27 AND ITS SOUTHWESTERLY EXTENSION AND ITS NORTHEASTERLY EXTENSION TO THE NORTHEASTERLY LINE OF A 16 FOOT WIDE ALLEY IN SAID BLOCK 9 OF CAIRNDUFF'S ADDITIOU TO EDGEWATER; THENCE SOUTHEASTERLY, ALONG THE AFOREDESCRIBED NORTHEASTERLY LINE OF A 16 FOOT WIDE ALLEY, TO A BEND IN SAID 16 FOOT ALLEY; THENCE EAST, ALONG THE NORTH LINE OF SAID 16 FOOT ALLEY IN BLOCK 9 AND ITS EASTERLY EXTENSION, TO THE EAST LINE OF SAID NORTH BROADWAY; THENCE SOUTH, ALONG SAID EAST LINE OF NORTH BROADWAY TO THE SOUTH LINE OF LOT 18 IN BLOCK 9 IN COCKRAN'S ADDITION TO EDGEWATER, RECORDED OCTOBER 6, 1887 AS DOCUMENT NUMBER 879900; THENCE EAST, ALONG THE AFOREDESCRIBED SOUTH LINE OF LOT 18 IN BLOCK 9 AND ITS EASTERLY EXTENSION, TO THE NORTHERLY EX "ENSION OF THE EAST LINE OF LOT 13 IN SAID BLOCK 9 IN COCKRAN'S ADDITION TO EDGEWATE 1; THENCE SOUTH, ALONG THE AFOREDESCRIBED EAST LINE OF LOT 13 AND ITS NORTHERLY EXTENSION, TO THE WESTERLY EXTENSION OF THE SOUTH LINE OF LOT 11 IN SAID BLOCK 9 IN COCKRAN'S ADDITION TO EDGEWATER: THENCE EAST, ALONG THE AFOREDESCRIBED WESTERLY EXTENSION OF THE SOUTH LINE OF LOT 11 IN BLOCK 9, TO A POINT ON THE WEST LINE OF A 15 FOOT WIDE ALLEY ADJOINING SAID LOT 11 IN BLOCK 9; THENCE NORTH, ALONG THE AFOREDESCRIBE ) WEST LINE OF A 15 FOOT ALLEY, TO THE INTERSECTION WITH THE WESTERLY EXTENSION OF THE NORTH LINE OF SAID LOT 10 IN SAID BLOCK 9; THENCE EAST, ALONG THE AFOREDESCRIBED NORTH LINE OF LOT 10 IN BLOCK 9 AND ITS WESTERLY EXTENSION AND EASTERLY EXTENSION, TO SAID EAST LINE OF WINTHROP AVENUE; THENCE SOUTH, ALONG THE AFOREDESCRIBED EAST LINE OF WINTHROP AVENUE, TO A POINT ON THE NORTH LINE OF THE SOUTH 18.00 FEET OF LOT 14 IN BLOCK 8 IN SAID COCKRAN'S ADDITION TO EDGEWATER; THENCE EAST, ALONG THE AFOREDESCRIBED NORTH LINE OF THE SOUTH 18 FEET OF LOT 14 IN BLOCK 8. TO THE EAST LINE OF SAID LOT 14 IN BLOCK 8. THENCE NORTH, ALONG THE AFOREDESCRIBED EAST LINE OF LCT 14 IN BLOCK 8 TO THE INTERSECTION WITH THE WESTERLY EXTENSION OF THE NORTH LINE OF LOT 11 IN BLOCK 8 IN SAID COCKRAN'S ADDITION TO EDGEWATER; THENCE EAST ALONG SP.ID NORTH LINE OF LOT 11 IN BLOCK 8, AND ITS WESTERLY EXTENSION, TO THE WEST LINE OF KENMORE AVENUE; THENCE NORTH, ALONG SAID WEST LINE OF KENMORE AVENUE, TO THE INTERSECTION WITH THE WESTERLY EXTENSION OF THE NORTH LINE OF THE SOUTH 40 FEET OF LOT 15 IN BLOCK 7 IN SAID COCKRAN'S ADDITION TO EDGEWATER; THENCE EAST ALONG THE AFC REDESCRIBED NORTH LINE OF THE SOUTH 40 FEET OF LOT 15 IN BLOCK 7 AND ITS WESTERLY EXTENSION AND EASTERLY EXTENSION, TO THE WEST LINE OF LOT 10 IN SAID BLOCK 7 IN SAID COCKRAN'S ADDITION TO EDGEWATER; THENCE SOUTH, ALONG THE AFOREDESCRIBED WEST L NE OF LOT 10 IN BLOCK 7. TO THE SOUTH LINE OF THE NORTH HALF OF SAID LOT 10 IN BLOCK 7; THENCE EAST, ALONG THE AFOREDESCRIBED SOUTH LINE OF THE NORTH HALF OF LOT 10 IN BLOCK 7 AND ITS EASTERLY EXTENSION, TO THE EAST LINE OF SHERIDAN ROAD; THENCE SOUTH, ALONG THE AFOREDESCRIBED EAST LINE OF SHERIDAN ROAD, TO THE EASTERLY EXTENSION OF THE SOUTH

MANHANE CONJULI

40041004



LEWIS COCKRAN'S SUBDIVISION; THENCE WEST, ALONG THE AFOREL'ESCRIBED SOUTH LINE OF LOT 3 IN BLOCK 1 AND ITS EASTERLY EXTENSION AND WESTERLY EXTENSION, TO EAST LINE OF LOT 22 IN SAID BLOCK 1 OF SAID JOHN LEWIS COCKRAN'S SUBDIVISION; THENCE NORTH, ALONG THE AFOREDESCRIBED EAST LINE OF SAID LOT 22, IN BLOCK 1, TO THE HOUTH LINE OF THE NORTH 8 FEET OF SAID LOT 22, IN BLOCK 1; THENCE WEST ALONG THE AFORE DESCRIBED SOUTH LINE OF THE NORTH 6 FEET OF LOT 22, IN BLOCK 1 TO THE EAST LINE OF KINMORE AVENUE; THENCE SOUTH, ALONG THE AFOREDESCRIBED EAST LINE OF KENMORE AVENUE, TO THE EASTERLY EXTENSION OF THE SOUTH LINE OF LOT 4 IN BLOCK 2 IN SAID JOHN LEWIS COCKRAN'S SUBDIVISION; THENCE WEST, ALONG THE AFOREDESCRIBED SOUTH LINE OF LOT 4 IN BLOCK 2 AND ITS EASTERLY EXTENSION AND WESTERLY EXTENSION, TO THE SOUTHEAST CORNER OF LOT 21 IN SAID BLOCK 2 IN SAID JOHN LEWIS COCKRAN'S SUBDIVISION; THENCE WEST, ALONG THE SOUTH LINE OF SAID LOT 21 IN BLOCK 2, AND ITS WESTERLY EXTENSION, TO THE WEST LINE OF WINTHROP AVENUE: THENCE NORTH, ALONG THE AFOREDESCRIBED WEST LINE OF WINTHROP AVENUE. TO THE SOUTH LINE OF THE NORTH 10 FEET OF LOT 3 IN BLOCK 3 IN SAID JOHN LEWIS COCKRAN'S SUBDIVISION; THENCE WEST, ALONG THE AFOREDESCR BED SOUTH LINE OF THE NORTH 10 FEET OF LOT 3, IN SAID BLOCK 3 AND ITS WESTERLY EXTENSION, TO THE INTERSECTION WITH THE NORTHERLY EXTENSION OF THE MOST WESTERLY LINE OF SAID LOT 3 IN BLOCK 3: THENCE SOUTH ALONG THE AFOREDESCRIBED MOST WESTERLY LINE OF LOT 3 AND THE WEST LINES OF LOTS 4 THROUGH 12 (INCLUSIVE) OF SAID BLOCK 3 TO THE NORTH LINE OF SAID CATALPA AVENUE; THENCE SOUTH, TO THE NORTHWEST CORNER OF \_OT 1 IN BLOCK 4 IN SAID JOHN LEWIS COCKRAN'S SUBDIVISION: THENCE SOUTH, ALONG THE WEST LINE OF SAID LOT 1 AND LOTS 2 THROUGH 12 (INCLUSIVE), TO THE NORTH LINE OF BALMORAL AVENUE: THENCE EAST, ALONG THE AFOREDESCRIBED NORTH LINE OF BALMORAL AVENUE, TO SAID EAST LINE OF WINTHROP AVENUE; THENCE SOUTH, ALONG THE AFOREDESCRIBED EAST LINE OF WINTHROP AVENUE, TO THE POINT OF BEGINNING, IN COOK COUNTY, ILLINOIS.

1171-1.LGL

## APPENDIX 2. SUMMARY OF EAV

•

.

PIN #	19	94 EAV	EXEMPT
14-08-200-013	\$	144,561.00	
14-08-200-012	\$	81,945.00	
14-08-200-011	\$	85,618.00	
14-08-200-010	\$	29,124.00	
14-08-200-009	\$	77,853.00	
14-08-200-008	\$	61,691.00	
14-08-200-007	\$	31,667.00	
14-08-200-006	\$	-	x
14-08-200-005	\$	57,284.00	
14-08-200-004	\$	266,840.00	
14-08-200-003	\$	78,341.00	
14-08-200-002	\$	75,775.00	
14-08-200-001	\$	441,079.00	
14-08-200-028	\$	223,665.00	
14-08-200-029	\$	26,677.00	
14-08-200-016	\$	27,095.00	
14-08-204-011	\$	180,231.00	
14-08-204-011	\$	147,776.00	
14-08-204-010	\$ \$	100,448.00	
14-08-204-002			
	\$	638,605.00	
14-08-204-008	\$	222,735.00	
4-08-204-007	\$	179,552.00	
14-08-204-005	\$	269,471.00	
14-08-204-004	\$	69,481.00	
14-08-204-003	\$	50,504.00	
14-08-204-027	\$	77,819.00	
14-08-204-028	\$	43,935.00	
14-08-204-006	\$	166,616.00	
14-08-204-012	\$	205,508.00	
14-08-207-001	\$	135,759.00	
14-08-207-002	\$	83,139.00	
14-08-207-008	\$	221,860.00	
14-08-207-009	\$	46,518.00	
14-08-207-010	\$	343,154.00	
14-08-207-011	\$	33,674.00	
14-08-207-012	\$	453,629.00	
14-08-207-013	1.7	358,276.00	
14-08-207-014		38,907.00	
14-08-207-015	\$	179,574.00	
14-08-207-016		20,072.00	
14-08-207-017	\$	48,308.00	
14-08-210-009	\$	221,998.00	
14-05-410-009	\$	-	x
14-05-410-019	\$	38,041.00	
14-05-410-016	\$	2,025,297.00	
14-08-202-009	\$	500,580.00	
14-08-202-022	\$	5,882.00	
	\$	-	x
14-08-202-022 14-08-500 TOTAL		5,882.00	x

.

-

-

#### APPENDIX 2. SUMMARY OF EAV

•

.

PIN #	19	94 EAV	EXEMPT
14-05-328-026	\$	40,387.00	
14-05-328-032	\$	3,661.00	
14-05-328-033	\$	155,156.00	
14-05-328-034	\$	9,441.00	
14-05-328-023	\$	80,898.00	
14-05-328-031	\$	112,592.00	
14-05-328-029	\$	139,749.00	
14-05-331-044	\$	272,823.00	
14-05-331-039	\$	71,238.00	
14-08-106-009	\$	110,160.00	
14-08-106-010	\$	133,186.00	
14-08-106-011	\$	157,847.00	
14-08-106-012	\$	119,850.00	
14-08-106-013	\$	83,933.00	
14-08-106-014	\$	56,217.00	
14-08-106-015	\$	92,785.00	
14-08-106-016	\$	34,723.00	
14-08-106-017	\$	67,596.00	
14-08-113-016	\$	255,727.00	
14-08-113-017	\$	669,925.00	
14-08-113-018	\$	43,485.00	
14-08-113-019	⇒ \$	14,530.00	
)			
14-08-113-020	\$	25,829.00	
14-08-113-021	\$	119,709.00	
14-08-113-022	\$	18,307.00	
14-08-113-023	\$	76,725.00	
14-08-113-024	\$ \$	68,108.00 87,171,00	
14-08-113-025	\$	87,171.00	
14-08-113-026	\$ \$	67,550.00	
14-08-113-027 14-08-113-028	\$ \$	78,104.00 178,067.00	
14-08-113-029	\$	14,530.00	
14-08-113-030		31,250.00	
14-08-113-030	\$ \$	51,250.00	~
a second state of the seco		475 054 00	X
14-08-121-015	\$	125,054.00	
14-08-121-016	\$ \$	48,148.00	
14-08-121-017		29,674.00	
14-05-408-030	\$	208,581.00	
14-05-408-031	\$	171,675.00	
14-05-408-032	\$	41,535.00	
14-05-408-011	\$	207,349.00	
14-05-408-023	\$	402,968.00	
14-05-408-024	\$	141,072.00	
14-05-409-008	\$	1,026,829.00	
14-05-409-018	\$	316,905.00	
14-05-500	\$	-	x
14-08-201-001	\$	250,010.00	
14-08-201-008	\$	1,816,450.00	
14-08-201-009	\$	40,786.00	
14-08-201-010	\$	40,786.00	
14-08-200-019	\$	365,955.00	
	\$		x

-