# AUTHORIZATION FOR APPROVAL OF TAX INCREMENT REDEVELOPMENT PLAN FOR PULASKI CORRIDOR REDEVELOPMENT PROJECT AREA.

The Committee on Finance submitted the following report:

CHICAGO, June 9, 1999.

To the President and Members of the City Council:

Your Committee on Finance, having had under consideration an ordinance authorizing approval of a tax increment redevelopment plan for the Pulaski Corridor Tax Increment Redevelopment Project Area, having had the same under advisement, begs leave to report and recommend that Your Honorable Body Pass the proposed substitute ordinance transmitted herewith.

This recommendation was concurred in by a viva voce vote of the members of the committee.

Respectfully submitted,

(Signed) EDWARD M. BURKE, Chairman.

On motion of Alderman Burke, the said proposed substitute ordinance transmitted with the foregoing committee report was *Passed* by yeas and nays as follows:

Yeas -- Aldermen Granato, Haithcock, Preckwinkle, Hairston, Dixon, Beale, Pope, Balcer, Frias, Olivo, Burke, Thomas, Peterson, Murphy, Rugai, Troutman, DeVille, Munoz, Zalewski, Chandler, Solis, Ocasio, Burnett, E. Smith, Carothers, Wojcik, Suarez, Matlak, Mell, Austin, Colom, Banks, Giles, Allen, Doherty, Natarus, Daley, Shiller, Schulter, M. Smith, Moore, Stone -- 42.

Nays -- None.

Alderman Rugai moved to reconsider the foregoing vote. The motion was lost.

The following is said ordinance as passed:

WHEREAS, It is desirable and in the best interest of the citizens of the City of Chicago, Illinois (the "City") for the City to implement tax increment allocation financing ("Tax Increment Allocation Financing") pursuant to the Illinois Tax Increment Allocation Redevelopment Act, 65 ILCS 5/11-74.4-1, et seq. (1996 State Bar Edition), as amended (the "Act"), for a proposed redevelopment project area to be known as The Pulaski Corridor Redevelopment Project Area (the "Area") described in Section 2 of this ordinance, to be redeveloped pursuant to a proposed redevelopment plan and project attached hereto as Exhibit A (the "Plan"); and

WHEREAS, Pursuant to Sections 5/11-74.4-4 and 5/11-74.4-5 of the Act, the Community Development Commission (the "Commission") of the City, by authority of the Mayor and the City Council of the City (the "City Council"), (with the Mayor and the City Council being collectively defined herein as the "Corporate Authorities") called a public hearing (the "Hearing") concerning approval of the Plan, designation of the Area as a redevelopment project area pursuant to the Act and adoption of Tax Increment Allocation Financing within the Area pursuant to the Act on April 13, 1999; and

WHEREAS, The Plan (including the related eligibility study attached thereto as an exhibit) was made available for public inspection and review pursuant to Section 5/11-74.4-5(a) of the Act beginning February 8, 1999, being a date prior to the adoption by the Commission of Resolution 99-CDC-35 on February 9, 1999 fixing the time and place for the Hearing, at the offices of the City Clerk and the City's Department of Planning and Development.

WHEREAS, Due notice of the Hearing was given pursuant to Section 5/11-74.4-6 of the Act, said notice being given to all taxing districts having property within the Area and to the Department of Commerce and Community Affairs of the State of Illinois by certified mail on February 16, 1999, by publication in the *Chicago Sun-Times* or *Chicago Tribune* on March 17, 1999 and March 24, 1999 and by certified mail to taxpayers within the Area on March 17, 1999; and

WHEREAS, A meeting of the joint review board (the "Board") established pursuant to Section 5/11-74.4-5(b) of the Act was convened upon the provision of due notice on February 26, 1999 at 10:00 A.M., concerning the approval of the Plan, designation of the Area as a redevelopment project area pursuant to the Act and adoption of Tax Increment Allocation Financing within the Area; and

WHEREAS, The Commission has forwarded to the City Council a copy of its

Resolution 99-CDC-55 attached hereto as Exhibit B, adopted on April 13, 1999, recommending to the City Council approval of the Plan, among other related matters, and

WHEREAS, After the Plan was made available for public inspection and review on February 8, 1999, certain changes were made to the Plan (which changes are reflected in the Plan attached hereto as Exhibit A) and, pursuant to Section 5/11-74.4-5(a) of the Act, notice of such changes was given by mail to each affected taxing district within the Area, and by publication in the *Chicago Sun-Times* or *Chicago Tribune* not less than ten (10) days prior to the adoption of this ordinance; and

WHEREAS, The Corporate Authorities have reviewed the Plan (including the related eligibility study attached thereto as an exhibit), testimony from the Hearing, if any, the recommendation of the Board, if any, the recommendation of the Commission and such other matters or studies as the Corporate Authorities have deemed necessary or appropriate to make the findings set forth herein, and are generally informed of the conditions existing in the Area; now, therefore,

Be It Ordained by the City Council of the City of Chicago

- SECTION 1. Recitals The above recitals are incorporated herein and made a part hereof
- SECTION 2. The Area. The Area is legally described in Exhibit C attached hereto and incorporated herein. The street location (as near as practicable) for the Area is described in Exhibit D attached hereto and incorporated herein. The map of the Area is depicted on Exhibit E attached hereto and incorporated herein.
- SECTION 3. Findings. The Corporate Authorities hereby make the following findings as required pursuant to Section 5/11-74 4-3(n) of the Act
  - a. the Area on the whole has not been subject to growth and development through investment by private enterprise and would not reasonably be expected to be developed without the adoption of the Plan;

### b. the Plan:

- (i) conforms to the comprehensive plan for the development of the City as a whole; or
  - (ii) the Plan either (A) conforms to the strategic economic development or

redevelopment plan issued by the Chicago Plan Commission, or (B) includes land-uses that have been approved by the Chicago Plan Commission,

- c the Plan meets all of the requirements of a redevelopment plan as defined in the act and, as set forth in the Plan, the estimated date of completion of the projects described therein and retirement of all obligations issued to finance redevelopment project costs is not more than twenty-three (23) years from the date of the adoption of the ordinance approving the designation of the Area as a redevelopment project area, and, as required pursuant to Section 5/11-74 4-7 of the Act, no such obligation shall have a maturity date greater than twenty (20) years
- SECTION 4 Approval Of The Plan. The City hereby approves the Plan pursuant to Section 5/11-74 4-4 of the Act.
- SECTION 5 Powers Of Eminent Domain. In compliance with Section 5/11-74 4-4(c) of the Act and with the Plan, the Corporation Counsel is authorized to negotiate for the acquisition by the City of parcels contained within the Area. In the event the Corporation Counsel is unable to acquire any of said parcels through negotiation, the Corporation Counsel is authorized to institute eminent domain proceedings to acquire such parcels. Nothing herein shall be in derogation of any proper authority.
- SECTION 6. Invalidity Of Any Section If any provision of this ordinance shall be held to be invalid or unenforceable for any reason, the invalidity or unenforceability of such provision shall not affect any of the remaining provisions of this ordinance.
- SECTION 7. Superseder All ordinances, resolutions, motions or orders in conflict with this ordinance are hereby repealed to the extent of such conflict.
- SECTION 8. Effective Date. This ordinance shall be in full force and effect immediately upon its passage.

[Exhibit "E" referred to in this ordinance printed on page 3851 of this Journal.]

Exhibits "A", "B", "C" and "D" referred to in this ordinance read as follows:

## Exhibit "A". (To Ordinance)

The Pulaski Corridor Tax Increment Financing Redevelopment Plan And Project.

City Of Chicago, Illinois.

January 26, 1999.

### Section I.

Introduction And Executive Summary.

### A. Area Location.

The Pulaski Corridor Redevelopment Project Area (hereafter referred to as the "Area") is located on the northwest side of the City of Chicago ("City"), approximately four and zero-tenths (4.0) miles from the central business district. The Area is comprised of approximately three hundred eighty-three (383) acres and includes one hundred fourteen (114) (full and partial) city blocks. The Area is generally linear in shape and parallels the former Chicago, Milwaukee, St. Paul and Pacific (C.M.S.P.&P.) railroad right-of-way between West Belmont and West North Avenues along its north/south axis. There are also several linear corridors extending from this main spine. The corridors are aligned along the following arterial streets: North Fullerton Avenue, between North Springfield Avenue and North Kostner Avenue; West North Avenue, between North Lowell Avenue and North Ridgeway Avenue; and West Grand Avenue, between North Hamlin Avenue and North Lowell Avenue (See Location Map on following page).

### B. Existing Conditions.

The core of the Area consists primarily of older industrial properties with commercial properties located along Pulaski Road and Fullerton, North, and Grand Avenues. (see Appendix -- Attachment Two, (Sub)Exhibit B, Existing Land-Use Assessment Map). Many of the structures in the Area are in need of

repair as documented in Appendix -- Attachment One, Eligibility Study. Zoning classifications in the Area include varying industrial and commercial categories as shown on Appendix -- Attachment Two, (Sub)Exhibit E, Generalized Existing Zoning Map. Ninety-one percent (91%) of the buildings exceed thirty-five (35) years of age. Lack of widespread public and private investment is evidenced by significant needs in the public infrastructure and deterioration of private properties as documented in the Eligibility Study.

The Area is characterized by evidence of the following conditions:

- -- the predominance of structures that are (more than fifty percent (50%)) thirty-five (35) years or greater;
- deterioration (and in some instances dilapidation) of buildings and site improvements;
- -- obsolescence;
- -- excessive land coverage;
- -- excessive vacancies;
- depreciation of physical maintenance;
- -- deleterious land-use and layout; and
- -- lack of community planning.

In addition, the condition of some streets, sidewalks, curbs, street lighting, viaducts with inadequate clearances and un-signalized intersections further hinder efficient industrial and commercial operations.

### C. Business And Industry Trends.

During the past two (2) decades, the Area has experienced the closure of several major industrial/manufacturingfacilities and reduction in work force of several Area industrial tenants. Uniroyal, Wells-Gardner Electric, American Decal, Allside Lumber, Fertig-March, and Gendex Universal Imaging are all major employers who have closed or reduced their work force in the past two (2) decades. Some of the buildings that once housed these uses are currently vacant or occupied by uses with significantly less labor and space needs than the previous manufacturing uses. Although in some instances new users have

been located for industrial facilities that were closed, the number of jobs that were lost have not been replaced. Some existing industrial uses are limited in their ability to expand due to excessive land coverage caused by their current operations and the inability of the Area to provide contemporary industrial sites for development. The possibility exists that some of these major industries may look outside the Area to expand their operations. Loss of major industrial tenants, due to an inability to meet contemporary industrial space needs, would be a significant impact to the Area's viability as an industrial sector of the City. In addition, a loss of major industrial tenants would be detrimental to the surrounding residential neighborhoods that depend on the industrial uses in the Area for employment and provide opportunities and support for commercial businesses.

There have been numerous efforts, some meeting with success, to check the decline of the Area by public and private entities (i.e. the Greater North Pulaski Development Corporation, business recruitment efforts of area agencies and the City, et cetera). Despite these efforts, improved industrial and commercial sites in the Area are gradually becoming obsolete and underutilized. Some of these sites may become blighted and lose the ability to generate jobs and tax revenue if these conditions can't be reversed.

The Greater North Pulaski Development Corporation conducted a survey of Area industries during the preparation of the Pulaski Industrial Corridor Strategic Development Plan (December 1996). In this survey the following issues were identified as major concerns:

- -- parking;
- -- crime;
- -- a lack of room to grow;
- -- local resources not meeting training needs of Area businesses;
- -- substandard conditions of Area industrial streets; and
- -- viaducts that limit truck access.

It is evident from this survey and field investigation undertaken for this plan that there remains a need to eliminate blighting conditions; address problems associated with abandoned buildings and vacant sites at various locations; and provide for improved public infrastructure.

### D. Redevelopment Plan Purpose.

Tax increment financing ("T.I.F.") is permitted by the Illinois Tax Increment Allocation Redevelopment Act, 65 ILCS 5/11-74.4-1, et seq., as amended (1996 State Bar Edition) (the "Act") The Act sets forth the requirements and procedures for establishing a redevelopment project area and a redevelopment plan. This Pulaski Corridor Tax Increment Financing Plan (hereafter referred to as the "Plan") includes the documentation as to the qualifications of the Area The purposes of this Plan are to provide an instrument that can be used to guide the correction of Area problems, attract new private development that will produce new employment and tax increment revenues and to stabilize existing development in the Area This Plan identifies those activities, sources of funds, procedures and various other necessary requirements in order to implement tax increment financing pursuant to the State of Illinois law

### E Plan Objectives And Strategies

As a part of the City's overall strategy to retain viable businesses, recruit new businesses into the City and check the loss of industrial jobs from the inner-City, the City has designated various industrial corridors (in 1994) for programs of planning and capital improvements. The Pulaski Corridor is one of the twenty-two (22) industrial corridors identified by the City The Pulaski Corridor contains in excess of eighty-five (85) industries that employ more than five thousand four hundred (5,400) workers and is one of the most intensively developed industrial areas on the northwest side, employing forty-four (44) workers per acre. The two (2) most prevalent types of industrial businesses are fabricated metal products and wholesale trade/durable goods. The two (2) strongest employment sectors are fabricated metal products and trucking and warehousing each of which provide over nine hundred (900) jobs in the Area.

The Area represents an opportunity for the City to implement its current plans to expand the tax base of the Area and increase employment. This can be accomplished by utilizing T.I.F as described in Section III hereof. Initiatives that are part of this T.I.F program are designed to arrest the spread of blight and decline of the Area. In doing so, the T.I.F. program will help to preserve, retain, redevelop and expand industry within an area that has traditionally been industrial in nature. In addition, the opportunity exists to revive and enhance declining commercial areas that serve the employees of the industrial corridor and neighboring residents

The primary purposes of the Plan are to:

- -- eliminate the blighting conditions that cause the Area to qualify for T.I.F.;
- -- acquire land as indicated herein and facilitate new development;
- -- improve the conditions and appearance of properties within the Area; and
- -- establish a program of planned improvements designed to retain existing industries and promote the Area for new employment and tax increment producing industrial development and private investment.

This Plan will create the mechanism to revitalize this important industrial and commercial corridor through the improvement of the physical environment and infrastructure. The City proposes to use T.I.F., as well as other economic development resources, when available, to address needs in the Area and induce the investment of private capital.

In implementing this Plan, the City is acting to facilitate the revitalization of the entire Area. The core of the Area should be maintained as an industrial hub with strong commercial corridors reaching out from this hub to provide services to the industry of the Area and surrounding residential neighborhoods. This Plan is intended to build on the City's previous actions to stabilize commercial and industrial land uses, support industrial expansion and attract new industry to the Area. The City recognizes that blighting influences will continue to weaken the Area unless the City itself becomes a leader and a partner with the private sector in the revitalization process. Consequently. the City wishes to encourage private development activity by using T.I.F. as a prime implementation tool to complete various public projects.

F. Redevelopment Plan And Project Activities And Costs.

The projects anticipated for the Area may include, but are not limited to:

- -- land acquisition;
- -- street construction;
- -- transportation improvements;

- -- utility work,
- -- property rehabilitation and improvements to various existing properties;
- -- private developer assistance;
- -- site clean-up and preparation; and
- -- marketing and promotion.

The anticipated activities and associated costs are shown on Table Three, Estimated Redevelopment Project Costs, included herein. The total estimated cost for the activities listed in Table Three are Sixty-four Million Nine Hundred Fifty Thousand Dollars (\$64,950,000).

### G. Summary And Conclusions

This Plan summarizes the analyses and findings of the consultant's work, which, unless otherwise noted, is the responsibility of PGAV-Urban Consulting ("Consultant"). The City is entitled to rely on the findings and conclusions of this Plan in designating the Area as a redevelopment project area under the Act (defined herein). The Consultant has prepared this Plan and the related Eligibility Study with the understanding that the City would rely 1) on the findings and conclusions of the Plan and the related Eligibility Study in proceeding with the designation of the Area and the adoption and implementation of the Plan, and 2) on the fact that the Consultant compiled the necessary information so that the Plan and the related Eligibility Study will comply with the Act.

The study and survey of the Area indicate that requirements necessary for designation as an improved/conservation area and a vacant/blighted area are present. Therefore, the Area is qualified under the terms of these definitions in the Act. This Plan and the supporting documentation contained in the Eligibility Study (included herein as Attachment One) indicate that the Area on the whole has not been subject to growth and development through investment by private enterprise. Without the assistance provided by Tax Increment Financing through adoption of this Plan, this investment is not likely to occur.

### Section II.

### Legal Description And Project Boundary.

The boundaries of the Area have been established to include only those contiguous parcels of real property and improvements substantially benefited by the activities to be undertaken as a part of the Plan. Since the boundaries of the Area include nearly three hundred eighty-three (383) acres of land, the statutory minimum of one and five- tenths (1.5) acres is exceeded.

The boundaries of the Area are shown on Appendix -- Attachment Two, Exhibit A, Boundary Map of T.I.F. Area and the boundaries are described on the following Appendix -- Attachment Three, Legal Description of the Area.

A listing of the permanent index numbers and the 1997 equalized assessed value for all properties in the Area is included in Appendix -- Attachment Four, 1997 Estimated E.A.V. by Tax Parcel.

### Section III.

### Statutory Basis For Tax Increment Financing.

### A. Introduction.

In January, 1977, T.I.F. was made possible by the Illinois General Assembly through passage of the Tax Increment Allocation Redevelopment Act, 65 ILCS 5/11-74.4-1, et seq., as amended (1996 State Bar Edition). The Act provides a means for municipalities, after the approval of a redevelopment plan and project, to redevelop blighted, conservation or industrial park conservation areas and to finance eligible "redevelopment project costs" with incremental property tax revenues. "Incremental property tax" or "incremental property taxes" are derived from the increase in the current E.A.V. of real property within the redevelopment project area over and above the "certified initial E.A.V." of such real property. Any increase in E.A.V. is then multiplied by the current tax rate, which results in incremental property taxes. A decline in current E.A.V. does not result in a negative incremental property tax.

To finance redevelopment project costs, a municipality may issue obligations secured by incremental property taxes to be generated within the project area. In addition, a municipality may pledge towards payment of such obligations any

part or any combination of the following:

- (a) net revenues of all or part of any redevelopment project;
- (b) taxes levied and collected on any or all property in the municipality,
- (c) the full faith and credit of the municipality;
- (d) a mortgage on part or all of the redevelopment project; or
- (e) any other taxes or anticipated receipts that the municipality may lawfully pledge

Tax increment financing does not generate tax revenues by increasing tax rates. It generates revenues by allowing the municipality to capture, temporarily, the new revenues produced by the enhanced valuation of properties resulting from the municipality's redevelopment program, improvements and activities, various redevelopment projects and the reassessment of properties. Under T.I.F., all taxing districts continue to receive property taxes levied on the initial valuation of properties within the redevelopment project area. Additionally, taxing districts can receive distributions of excess incremental property taxes when annual incremental property taxes received exceed principal and interest obligations for that year and redevelopment project costs necessary to implement the Plan have been paid. Taxing districts also benefit from the increased property tax base after redevelopment project costs and obligations are paid.

As used herein, the term "Redevelopment Project" ("Project") means any public and private development project in furtherance of the objectives of a redevelopment plan. The term Area means an area designated by the municipality, which is not less in the aggregate than one and one-half (1½) acres and in respect to which the municipality has made a finding that there exist conditions which cause the area to be classified as an industrial park conservation area or a blighted area or a conservation area, or a combination of both blighted area and conservation area. Plan means the comprehensive program of the municipality for development or redevelopment intended by the payment of redevelopment project costs to reduce or eliminate those conditions the existence of which qualified the redevelopment project area for utilization of tax increment financing, and thereby to enhance the tax base of the taxing districts which extend into the redevelopment project area.

The concept behind the tax increment law is straightforward and allows a municipality to carry out redevelopment activities on a local basis Redevelopment that occurs in a designated redevelopment project area will

increase the E.A.V. of the property and, thus, generate increased real property tax revenues. This increase or "increment" can be used to finance "redevelopment project costs" such as land acquisition, site clearance, building rehabilitation, interest subsidy, construction of public infrastructure, et cetera, as permitted by the Act.

The Illinois General Assembly made various findings in adopting the Tax Increment Allocation Redevelopment Act:

- 1. that there exists in many municipalities within the State blighted and conservation areas; and
- 2. that the eradication of blighted areas and the treatment and improvement of conservation areas by redevelopment projects are essential to the public interest and welfare.

These findings are made on the basis that the presence of blight, or conditions which lead to blight, are detrimental to the safety, health, welfare and morals of the public.

To ensure that the exercise of these powers is proper and in the public interest, the Act specifies certain requirements that must be met before a municipality can proceed with implementing a redevelopment plan. One (1) of these requirements is that the municipality must demonstrate that a redevelopment project area qualifies for designation. With certain exceptions, an area must qualify generally either as:

- -- a blighted area (both "improved" and "vacant" or a combination of both); or
- -- a conservation area; or
- -- a combination of both blighted areas and conservation areas within the definitions for each set forth in the Act.

The Act does not offer detailed definitions of the blighting factors used to qualify Areas. The definitions set forth in the Illinois Department of Revenue's "Definitions and Explanations of Blight and Conservation Factors (1988)" were used in this regard in preparing this Redevelopment Plan.

B The Redevelopment Plan For The Pulaski Corridor Tax Increment Financing Redevelopment Project Area

As evidenced herein, the Area as a whole has not been subject to growth and development through private investment. Furthermore, it is not reasonable to expect that the Area as a whole will be redeveloped without the use of T.I F

This Plan has been formulated in accordance with the provisions of the Act and is intended to guide improvements and activities within the Area in order to stimulate private investment in the Area. The goal of the City, through implementation of this Plan, is that the entire Area be revitalized on a comprehensive and planned basis to ensure that private investment in rehabilitation and new development occurs:

- 1. on a coordinated rather than piecemeal basis that land use, access and circulation, parking, public services and urban design are functionally integrated and meet present-day principles and standards; and
- 2. on a reasonable, comprehensive and integrated basis to ensure that the factors of blight and conservation are eliminated, and
- 3. within a reasonable and defined period so that the Area may contribute productively to the economic vitality of the City.

Redevelopment of the Area will constitute a large and complex endeavor and presents challenges and opportunities commensurate with its scale. The success of this redevelopment effort will depend largely on the cooperation between the private sector and agencies of local government. Adoption of this Plan will make possible the implementation of a comprehensive program for redevelopment of the Area. By means of public investment, the Area will become a stable environment that will again attract private investment. Public investment will set the stage for area-wide redevelopment by the private sector. Through this Plan, the City will serve as the central force for directing the assets and energies of the private sector to ensure a unified and cooperative public and private redevelopment effort.

This Plan sets forth the overall Project which are those public and private activities to be undertaken to accomplish the City's above-stated goal. During implementation of the Project, the City may, from time to time. (i) undertake or cause to be undertaken public improvements and activities, and (ii) enter into redevelopment agreements with private entities to construct, rehabilitate, renovate or restore private improvements on one (1) or several parcels (collectively referred to as "Redevelopment Projects")

This Plan specifically describes the Area and summarizes the blight factors, which qualify the improved portions of the Area as a "conservation area" and several vacant tracts as "blighted area" as defined in the Act. (Also, see Appendix -- Attachment One, Eligibility Study.)

Successful implementation of this Plan requires that the City utilize incremental property taxes and other resources in accordance with the Act to stimulate the comprehensive and coordinated development of the Area. Only through the utilization of tax increment financing will the Area develop on a comprehensive and coordinated basis, thereby reducing or eliminating the conditions which have precluded development of the Area by the private sector.

The use of incremental property taxes will permit the City to direct, implement and coordinate public improvements and activities to stimulate private investment within the Area. These improvements, activities and investments will benefit the City, its residents and all taxing districts having jurisdiction over the Area. These anticipated benefits include:

- -- An increased property tax base arising from new industrial development and the rehabilitation of existing buildings.
- An increased sales tax base resulting from new and existing development.
- -- An increase in construction, industrial and other full-time employment opportunities for existing and future residents of the City.
- -- The construction of an improved system of roadways, utilities and other infrastructure which better serves existing industries and accommodates desired new development.

### Section IV.

### Redevelopment Goals And Objectives.

Prior planning studies were carefully considered in formulating this Redevelopment Plan. Planning studies evaluated include:

1. Corridors of Industrial Opportunity – A Plan for Industry in Chicago's West Side, released December, 1991, and revised March, 1992, City of Chicago, Department of Planning and Development.

- 2 Pulaski Industrial Corridor Strategic Development Plan, December, 1996, Greater North-Pulaski Development Corporation
- 3. Transportation Plan and Program North Pulaski Corridor, February, 1998, City of Chicago

In addition to the above referenced formal planning studies, information regarding the needs of the Area and proposals for the future was obtained from various neighborhood groups, comments expressed at neighborhood meetings and field investigations by the Consultant.

The boundaries of the Pulaski Corridor as established in the Strategic Development Plan (December, 1996) are shown on Appendix -- Attachment Two, (Sub)Exhibit D, Strategic Plan Boundary Map. This map also shows the boundaries of the Area. The Area boundaries have been established to maximize the provisions of the T.I.F program and its ability to address Area problems.

Because of the above, various goals and objectives have been established for the Area as noted in this section.

### A General Goals For Pulaski Area

Listed below are the general goals adopted by the City for redevelopment of the Area These goals provide overall focus and direction for this Plan

- Improve the quality of life in the City by revitalizing the Area This can be accomplished through assisting the Area to become a secure, functional, attractive, marketable and competitive business district environment.
- Within the Area, create an environment that will contribute more positively to the health, safety and general welfare of the City A collateral benefit to the City from effort toward the area goals will be to preserve and enhance the value of properties adjacent to the Area.
- 3 Create an increased real estate and sales tax base for the City and other taxing districts having jurisdiction over the Area.
- 4. Retain and enhance sound and viable existing businesses and industries (e.g. Newly Weds Foods, Marshall Field's and others) within the Area.

- 5. Attract new industrial and business development within the Area especially at currently vacant sites.
- 6. Create new job opportunities within the Area.
- 7. Employ residents from within the Area as well as surrounding areas, with jobs in the Area and adjacent redevelopment project areas.

In addition to these general goals, the Strategic Development Plan (December, 1996) for the Pulaski Corridor listed the characteristics of an industrial corridor. These characteristics were originally identified during the "model industrial corridor" planning process developed by the City that named the Pulaski Corridor as one (1) of twenty-two (22) priority areas for business retention and development in the City. These characteristics are stated below as additional goals of this Plan and reflect a continuation of the process developed for the "model industrial corridor" program:

- -- improve safety and security;
- -- improve accessibility and functionality;
- -- develop a management entity;
- -- improve the appearance and establish an identity; and
- -- increase the Area's marketability and competitiveness.

### B. Redevelopment Objectives.

Listed below are the redevelopment objectives that will guide planning decisions regarding redevelopment within the Area:

- Reduce or eliminate those conditions that qualify the improved portion of the Area as a "conservation area" and the vacant portions of the Area as "blighted area". These conditions are described in detail in the Appendix -- Attachment One, Eligibility Study.
- 2. Strengthen the economic well being of the Area by increasing taxable values.
- 3. Assemble or encourage the assembly of land into parcels of appropriate shape and sufficient size for redevelopment in accordance with this

Plan and contemporary development needs and standards

- 4 Create an environment that stimulates private investment in the upgrading and expansion of existing industries and the construction of new business and industrial facilities that will create jobs and increase the property tax base.
- 5 Encourage visually attractive buildings, rights-of-way and open spaces incorporating sound building and property design standards.
- 6. Provide necessary public improvements and facilities in proper relationship to the projected demand for such facilities and in accordance with modern design standards for such facilities.
- 7. Provide necessary incentives to encourage business retention, rehabilitation and new development.
- 8 Establish job training and job readiness programs to provide residents from within, and surrounding the Area with the skills necessary to secure jobs within the Area and adjacent redevelopment project areas
- 9 Secure commitments from employers located in the Area and any current or future adjacent redevelopment project areas to interview graduates of the Area's job readiness and job training programs
- 10 Provide opportunities for women-owned and minority-owned businesses to share in the redevelopment of the Area.
- 11. Maximize the existing accessibility features of the Area and ensure that it is served by a street system and public transportation facilities that provide safe and convenient access to and circulation within the Area
- 12. Create a coherent overall urban design and character, especially along the commercial corridors Individual developments should be visually distinctive and compatible.
- 13. Enhance and strengthen the viability of the Area and surrounding neighborhoods through provision of T.I F. funding for park, school and library capital improvement projects in the Area.

### C. Development And Design Objectives

Listed below are the specific development and design objectives which will

assist the City in directing and coordinating public and private improvement and investment throughout the Area in order to achieve the general goals and objectives identified previously in this Plan.

The following guidelines are intended to help attract desirable new businesses and employment opportunities, foster a consistent and coordinated development pattern and create an attractive and quality image and identity for the Area.

### 1. Land-Use.

- -- Promote comprehensive, redevelopment of the Area as a planned and cohesive mix of industrial uses and supporting commercial corridors.
- -- Provide sites for a range of land uses with primary emphasis on industrial (according to modern industrial park standards) retail and commercial service uses. However, the plan recognizes the need for and existence of institutional, parks and green space and residential uses to a limited extent given the Area's current boundaries.
- -- Promote retail and commercial uses and amenities such as shared parking in selected locations that support the needs of the Area's residents, employees and business patrons.
- -- Protect areas designated for a particular land-use from development that may be detrimental to the desired use.
- -- Encourage continued expansion of business and industrial services in the Area where concentrations of sound businesses (Newly Weds Food, Marshall Field's, et cetera) exist.

### 2. Building And Site Development.

- -- Repair and rehabilitate existing industrial buildings in poor condition, when feasible and demolish buildings where rehabilitation is not feasible.
- -- Reuse vacant buildings in serviceable condition for new business or industrial uses.
- -- Ensure that the design of new buildings is compatible with the surrounding building context.
- -- Promote the use of themed architectural treatments (including lighting,

- signage and landscaping) around buildings to add visual interest.
- -- Locate building service and loading areas away from front entrances and major streets where possible
- -- Encourage secure parking, service and support facilities that can be shared by multiple businesses and industrial uses
- -- Encourage decorative metal fencing around the perimeter of industrial sites to provide street level identity and enhance public safety. Discourage the use of chain link fencing, except in areas that are not visible to the public.

### 3. Transportation And Infrastructure.

- -- Provide safe and convenient access to the Area for trucks, autos and public transportation
- -- Alleviate traffic congestion along arterial routes throughout the Area
- -- Improve the street surface conditions, street lighting, curbs, sidewalks and traffic signalization.
- -- Consider the use of traffic calming devices such as cul-de-sacs, limited access and street closures where they would contribute to the efficient use of sites in close proximity and discourage or eliminate truck traffic through residential areas
- -- Consider closing selected street segments and viaducts in order to create larger building sites and enhance opportunities for new development.
- -- Improve viaduct clearances and the condition of viaduct structures
- -- Promote developments that incorporate transit facilities into their design
- -- Provide well-defined, safe pedestrian connections between developments within the Area, and between the Area and nearby destinations
- -- Upgrade public utilities and infrastructure throughout the Area as required.

### 4. Urban Design.

- -- Establish a comprehensive streetscape system to guide the design and location of light fixtures, sidewalks, paving materials, landscaping, street furniture and signage throughout the Area.
- -- Promote high quality and harmonious architectural design throughout the Area.
- -- Enhance the appearance of the Area by landscaping the major street corridors and repaying deterioration sidewalks and curbs.
- -- Provide distinctive design features, including landscaping and signage, at the major entryways into the Area to create a unified identity.
- -- Repaint light standards and install streetpole banners throughout the Area to signal revitalization and reinvestment.
- -- Preserve and promote buildings with historic and architectural value, where appropriate.
- -- Clear, clean and maintain vacant land, particularly in highly visible locations; where feasible, use vacant lots for permanent, attractive open space or off-street parking.
- -- Improve the condition and appearance of commercial and residential areas to remain.
- -- Eliminate illegal dumping, abandoned vehicles, overgrown weeds and graffiti.
- Discourage proliferation of building and site signage and restrict offpremises advertising to the extent permitted by law.

### 5. Landscaping And Open Space.

- -- Provide landscaped buffer areas around the periphery of, and within the Area to secure industrial areas and reduce the adverse impact of industrial activities on adjacent residential neighborhoods.
- -- Encourage landscaped open spaces in front setbacks, particularly along arterial and industrial collector streets.

- -- Screen active rail tracks with berms and landscaping.
- -- Promote the use of landscaping and attractive fencing to screen dumpsters, waste collection areas, loading areas, service areas and the perimeter of parking lots and other vehicular use areas.
- -- Ensure that all landscaping and design materials comply with the City of Chicago Landscape Ordinance.
- -- Promote the development of shared open spaces within industrial areas, including courtyards, eating areas, recreational areas, et cetera.
- -- Ensure that all open spaces are designed, landscaped and lighted to achieve a high level of security.

### Section "V"

### Basis For Eligibility Of The Area And Findings

### A. Introduction

Appendix -- Attachment One (the "Eligibility Study") contains a comprehensive report that documents all factors required by the Act to make a determination that an Area is eligible under the Act. A brief synopsis of this Eligibility Study is included in this section

A redevelopment project area, according to the requirements of the Act is one designated by a municipality (city, village or incorporated town) in which the finding is made that there exist conditions which cause such project area to be classified as a blighted area, conservation area, combination of blighted and conservation areas or an industrial park conservation area. The criteria and the individual factors that were utilized in conducting the evaluation of the physical conditions in the Area are outlined under the individual headings that follow.

### B. Area Background Information

Location and Size of Area.

The Area is located four (4) miles west of downtown Chicago and

approximately one (1) mile south of the Kennedy Expressway. The Area contains nearly three hundred eighty-three (383) acres and consists of one hundred fourteen (114) (full and partial) blocks.

The boundaries of the Area are described on the Appendix -- Attachment Three, Legal Description and are geographically shown on Appendix -- Attachment Two, (Sub)Exhibit A, Boundary Map of T.I.F. Area. The existing land uses are identified on Appendix -- Attachment Two, (Sub)Exhibit B, Existing Land-Use Assessment Map.

### Description of Current Conditions.

The Area consists of one hundred fourteen (114) (full and partial) city blocks, five hundred twelve (512) buildings and approximately eight hundred eighty-three (883) parcels covering nearly three hundred eighty-three (383) acres. Of the nearly three hundred eighty-three (383) acres in the Area, the gross landuse percentage breakdown is as follows: industrial -- forty-five and nine-tenths percent (45.9%); commercial -- five and nine-tenths percent (5.9%); residential -- one and six-tenths percent (1.6%); institutional and related -- five and four-tenths percent (5.4%); vacant undeveloped parcels -- one and nine-tenths percent (1.9%); and public right-of-way -- thirty-nine and three-tenths percent (39.3%).

Much of the Area is in need of redevelopment, rehabilitation and revitalization and is characterized by:

- -- deteriorated buildings and site improvements;
- -- obsolescence;
- -- excessive land coverage;
- -- excessive vacancies;
- depreciation of physical maintenance;
- -- deleterious land-use and layout; and
- -- lack of community planning.

The Area on the whole has not been subject to growth and development through investment by private enterprise and is not expected to do so without the adoption of this Plan. Age and the requirements of contemporary commercial and industrial tenants have caused portions of the Area and its building stock to become obsolete and may result in further disinvestment in the Area. Several industries have left the Area or reduced their work force substantially in the last two (2) decades. Prior efforts by the City, Area leaders. residents, businesses and groups such as Greater North Pulaski Development Corporation have, in some instances met with limited success. However, these efforts have not prevented further decline. In addition, these efforts have not resulted in occupancy and beneficial use of some sites and large vacant buildings. The City has developed the North Pulaski Corridor Transportation Plan and Program and the Greater North Pulaski Development Corporation developed the Pulaski Corridor Strategic Development Plan in attempts to attract new growth and development. In addition, the City has begun to implement limited capital improvements for street and alley repair and repaving.

The City and the State of Illinois ("State") have designated a portion of this section of the community as an Enterprise Zone (Appendix -- Attachment Two, (Sub)Exhibit G, Enterprise Zone Map). As noted on the map, a substantial portion of the Area is a State of Illinois Enterprise Zone. This initiative may be responsible in part, for creating some stabilized "pockets" in the Area but has not totally eliminated further decline. However, in the future, the Enterprise Zone in conjunction with the components of this tax increment finance strategy, will greatly assist in addressing Area problems.

In the period of 1991 through 1997, the City of Chicago equalized assessed value increased from Twenty-seven Billion Four Hundred Million Dollars (\$27,400,000,000) to Thirty-three Billion Four Hundred Million Dollars (\$33,400,000,000). This represents a gain of Six Billion Dollars (\$6,000,000,000) (annual average of three and six-tenths percent (3.6%)) during this six (6) year period. Cook County E.A.V. increased from Sixty Billion Dollars (\$60,000,000,000) in 1992 to Seventy-five Billion Five Hundred Million Dollars (\$75,500,000,000) in 1997 for a gain of Fifteen Billion Five Hundred Million Dollars (\$15,500,000,000) (four and three-tenths percent (4.3%)) during this six (6) year period. In 1997, the E.A.V. of the Area was Eighty-one Million Nine Hundred Thousand Dollars (\$81,900,000). represents an average annual growth rate of approximately one and eighttenths percent (1.8%) during the six (6) year period between 1991 and 1997. Further, approximately one and six-tenths percent (1.6%) of the properties in the Area are delinquent in the payment of 1996 real estate taxes and two

hundred forty-one (241) violations have been issued on buildings since July of 1993.

Of the approximately five hundred twelve (512) buildings and three hundred eighty-three (383) acres in the Area, only twelve (12) major new buildings have been built since July of 1993 according to building permit information provided by the City. Of these twelve (12) buildings, only three (3) were industrial buildings. Approximately ninety-one percent (91%) of the buildings in the Area exceed thirty-five (35) years of age.

Vacancies of longer than one (1) year exist in some buildings. Two (2) large vacant tracts of land exist that have not generated private development interest. The two (2) vacant tracts and over four hundred fifty thousand (450,000) square feet of vacant industrial floor area adds significantly to the view that the Area may experience additional evidence of blight and that market acceptance of portions of the Area is not favorable.

The documentation provided in this Plan and the attached Eligibility Study (long-term vacancies, properties that are tax delinquent, absence of new development occurring, stagnant E.A.V., et cetera) indicates that private investment in revitalization and redevelopment has not occurred to overcome the blighted conditions that currently exist. The Area is not reasonably expected to be developed without the aggressive efforts and leadership of the City, including the adoption of the Plan.

### C. Area Data And Profile.

In 1994, the City designated various industrial corridors for programs of planning and capital improvements. As part of this program, the City developed an overall strategy to address blighted conditions in targeted areas. These efforts were directed at increasing property values, retaining viable businesses, recruiting new businesses into the City and reversing the loss of industrial jobs from the inner-City. Each of these corridors has received or will receive funding for planning and capital improvement programs.

The primary purpose of this Pulaski Corridor Tax Increment Redevelopment Plan and Project is to establish a program of addressing those factors that cause the Area to qualify under the Act. Further, the planned tax increment finance program identified in this Plan is designed to lead to retention of existing industry and business and promote the Area for new industrial and commercial development and private investment.

The Pulaski Corridor is located approximately four miles west of Downtown

Chicago. The corridor is approximately three (3) miles north of the Eisenhower Expressway (I-290) and one (1) mile south of the Kennedy Expressway (I-94). As noted in the Introduction, the Area is generally linear in shape and parallels the former Chicago Milwaukee, St. Paul and Pacific (C.M.S.P.&P.) railroad right-of-way between Belmont and North Avenues along its north/south axis. There are also two (2) linear sections in the Area aligned in east/west orientations that stretch westward along Fullerton and North Avenues.

The corridor contains approximately eighty-five (85) manufacturing firms that employ more than five thousand four hundred (5,400) workers. The two (2) most prevalent types of industrial businesses are fabricated metal products and wholesale trade/durable goods. The largest employment sector is fabricated metal products with the trucking and warehousing sector strong as well. The commercial corridors along Fullerton Avenue, Pulaski Road and North Avenue are home to approximately two hundred fifty (250) commercial businesses and provide employment opportunities to residents in surrounding neighborhoods.

### D. Existing Land-Use And Zoning Characteristics.

A tabulation of existing land-use by category is:

Table One
Tabulation Of Existing Land-Use.
(Gross Area)

Land-Use	Land Area Gross Acres	Percent Of Gross Land Area
Industrial (includes Parking, Loading and Storage)	176	45.9
Commercial	23	5.9
Public, Institutional, Medical, Social Services and Semi-Public	21	5.4
Undeveloped Land	7	1.9
Public Right-of-Way	150	39.3

Land-Use	Land Area Gross Acres	Percent Of Gross Land Area
Residential	6	1.6
TOTAL:	383	100.00

The existing land uses itemized in Table One, are predominantly industrial in nature as seventy-five and six-tenths percent (75.6%) of the net Area (exclusive of public right-of-way) is industrial. In addition to industry, the Area is home to numerous commercial uses along Grand Avenue, North Avenue, Pulaski Road and Fullerton Avenue. The portion of the Area along Grand, North and Fullerton Avenues is predominately commercial with some second floor residential and office uses. Several institutional, recreational and residential uses are also scattered throughout the Area. The majority of property within the Area is zoned for light to medium industry as evidenced by the zoning that exists in the Area (see Appendix -- Attachment Two, (Sub)Exhibit E, Generalized Existing Zoning Map).

There are no significant multi-tenant retail shopping centers in the Area. The few pockets of residential use existing in the Area are small and isolated from surrounding residential neighborhoods by industrial or commercial land uses. Approximately one and six-tenths percent (1.6%) of the total gross land area in the Area is residential. Along the flanks of the Area, residential uses are in close proximity to industries and businesses. The boundary separating residential and industrial uses is often a local access road or alley. These situations often create conflicts related to traffic generation and use of on-street parking by Area employees and customers.

Some employee and truck traffic flows through residential areas. This is particularly evident in the northern portion of the Area along West George Street and North Kearsarge Avenue and in the western portion of the Area along North Kildare and North Keeler Avenues. Competition for street space (on-street parking and traffic capacity) interferes with the normal functions of both industrial and adjacent residential land uses. The competition for parking and circulation space between mixed land uses (including areas where vacant buildings and lots are present) has caused a decline in the viability of the corridor to support larger contemporary industrial development and limits the ability of viable corridor industries to expand.

Adequate parking is also a concern in the commercial corridors along North Pulaski Road, West North, West Grand and West Fullerton Avenues. These older commercial corridors along major transportation routes were constructed with little off-street parking for businesses or second (2<sup>nd</sup>) floor residential uses. In addition, nearly all of the commercial development along these corridors backs up to densely populated residential neighborhoods. Parking is limited because of narrow street frontages for individual businesses, dense commercial development and nearby densely populated residential side streets.

These and other conditions have created a poor environment for residents, employees and patrons of Area businesses who must park on adjacent streets to access the Area. These conditions also foster property crime to vehicles and inhibit public safety and security for residents, employees and patrons that must walk several blocks to their destination.

### E. Investigation And Analysis Of Blighting Factors.

In determining whether or not the proposed Area meets the eligibility requirements of the Act, various methods of research were accomplished in addition to the field surveys. The data includes information assembled from the sources below:

- Contacts with local individuals knowledgeable of Area conditions and history, age of buildings and site improvements, methods of construction, real estate records and related items, as well as examination of existing studies and information related to the Area. Previous planning studies and reports have been utilized as noted previously in Section III. Aerial photographs, sidwell block sheets, et cetera, were also utilized.
- 2. Inspection and research as to the condition of local buildings, streets, utilities, et cetera.
- 3. On-site field inspection of the proposed Area conditions by experienced property inspectors of the Consultant and others as previously noted. Personnel of the Consultant are trained in techniques and procedures of determining conditions of local properties, utilities, streets, et cetera, and determination of eligibility of designated areas for tax increment financing.
- 4. Use of accepted definitions and guidelines to determine area eligibility as established by the Illinois Department of Revenue manual in conducting eligibility compliance review for State of Illinois Tax

Increment Finance Areas in 1988.

- 5. Adherence to basic findings of need as established by the Illinois General Assembly in establishing tax increment financing which became effective on January 10, 1977. These are:
  - i. There exists in many Illinois municipalities areas that are conservation or blighted areas, within the meaning of the Act.
  - ii. The eradication of blighted areas and the treatment of conservation areas by redevelopment projects are essential to the public interest.
  - iii. These findings are made on the basis that the presence of blight or conditions which lead to blight is detrimental to the safety, health, welfare and morals of the public.

In making the determination of eligibility, it is not required that each and every property or building in the Area be blighted or otherwise qualify. It is the Area as a whole that must be determined to be eligible.

The Act sets forth fourteen (14) separate blighting factors that are to be used to determine if an area qualifies as a "conservation area". If a combination of three (3) or more is found to exist, the Redevelopment Area can be found to qualify as a "conservation area". In addition, there is a threshold that must be met in order for an area to be established as a conservation area. For an area to qualify as a conservation area fifty percent (50%) or more of the structures in the area must have an age of thirty-five (35) years or more.

The Act does not define the blight terms, but the Consultant has utilized the definitions for these terms as established by the Illinois Department of Revenue in their 1988 Compliance Manual. The Eligibility Study, included in the Appendix, defines all of the terms and the methodology employed by the Consultant in arriving at the conclusions as to eligibility.

Further, the Act separates the qualifications for blighted areas to cover situations where improved land and vacant land are both being included in the Area. The Eligibility Study separates the analysis so as to document those conditions of improved portions which cause the Area to qualify as a conservation area, as well as qualifying a portion of the vacant land in the Area as blighted/vacant land. Below are the relevant factors for each of the categories.

Improved Area: A combination of three (3) or more of the following factors are required to qualify as a conservation area:

- 1. Dilapidation.
- 2. Obsolescence.
- 3. Deterioration
- 4 Illegal use of individual structures.
- 5. Presence of structures below minimum code standards
- 6 Abandonment.
- 7 Excessive vacancies
- 8. Overcrowding of structures and community facilities
- 9. Lack of ventilation, light or sanitary facilities.
- 10 Inadequate utilities
- 11. Excessive land coverage
- 12 Deleterious land-use or layout.
- 13. Depreciation of physical maintenance
- 14 Lack of community planning.

Table Two, Conservation Factors Matrix of Improved Area, tabulates the condition of all improved properties in the nearly three hundred eighty-three (383) acre, one hundred fourteen (114) full and partial block Area. Table Two documents the conditions of improved portions of the Area. This table indicates that three (3) or more blighting factors associated with improved land are present to a meaningful extent and generally distributed throughout the Area

Vacant Area The following are various provisions that permit vacant areas to qualify as blighted:

1. combination of two (2) or more of the following factors:

- i. obsolete platting of the vacant land,
- ii. diversity of ownership of such land,
- iii. tax and special assessment delinquencies on such land,
- iv. flooding on all or part of such vacant land,
- v. deterioration of structures or site improvements in neighboring areas adjacent to the vacant land, or
- 2. the area immediately prior to becoming vacant qualified as a blighted improved area, or
- 3. the area consists of an unused quarry or unused quarries, or
- 4. the area consists of unused railyards, rail tracks or railroad rights-ofway, or
- 5. the area, prior to its designation, is subject to chronic flooding which adversely impacts on real property in the area and such flooding is substantially caused by one (1) or more improvements in or in proximity to the area which improvements have been in existence for at least five (5) years, or
- 6. the area consists of an unused disposal site, containing earth, stone, building debris or similar material which were removed from construction, demolition, excavation or dredge sites, or
- 7. the area is not less than fifty (50) nor more than one hundred (100) acres and seventy-five percent (75%) of which is vacant, notwithstanding the fact that such area has been used for commercial agricultural purposes within five (5) years prior to the designation of a redevelopment project area and which area meets at least one (1) of the factors itemized herein, and the area has been designated as a town or village center by ordinance or comprehensive plan adopted prior to January 1, 1982, and the area has not been developed for that designated purpose.

The following discussion (paragraphs (i) and (ii) below) identifies two (2) tracts of land totaling six and five-tenths (6.5) acres of land. These are tracts of land that have been on the market for some time and available for development with

### little private sector interest:

- i. A four (4) acre vacant tract of land exists on the southwest quadrant of West Cortland Street and North Lawndale Avenue. This tract has been vacant since 1997 and was formerly occupied by a warehouse owned by the Schwinn Bicycle Co.. The building was a multi-story warehouse constructed of reinforced concrete containing approximately three hundred fifty thousand (350,000) square feet. The building had been vacant for more than five (5) years prior to demolition and therefore would have been considered abandoned. The building had been stripped of all internal systems and equipment and contained numerous broken windows and damaged doors. The building and site were not secure and access to the building and site was not controlled. The building exhibited multiple blighting characteristics including: excessive vacancy; depreciation of maintenance; deterioration of building and site improvements; and dilapidation. In addition, historic plats of the site indicate that the property and building exhibited obsolete platting, obsolete site layout and excessive land coverage factors typical of warehouse construction more than thirty-five (35) years old. Hence, this site qualified as a vacant and blighted improved area immediately before becoming vacant.
- ii. The two and five-tenths (2.5) acre tract located at 2600 North Pulaski Road has been vacant since 1995. Immediately prior to being vacant, the property was the site of the Acme Frame/Silite Building. The building contained approximately one hundred thousand (100,000) square feet and had been vacant for more than five (5) years before being cleared. Therefore it would have been considered abandoned. Prior to demolition, the site and building exhibited depreciation of maintenance and deteriorating building and site improvements. In addition, the site exhibited obsolete platting, obsolete site layout and excessive land coverage factors typical of buildings more than thirty-five (35) years old. Therefore, these sites meet the statutory criteria for classification of vacant land within a blighted area.

Both of these sites, immediately prior to becoming vacant, exhibited numerous blighting factors specified in the Act and described above that would qualify these sites as blighted/vacant areas.

F. Summary Of Findings/Area Qualification.

It was determined in the investigation and analysis of blighting factors in the

Area that the Area qualifies as a conservation area and as a blighted area. As documented, this is due to conditions found to exist in the "improved" area and in the "vacant" area. Those qualifying factors that were determined to exist in the improved portion of the Area are summarized in Table Two, Conservation Factors Matrix of Improved Area. Similar information for the vacant or unimproved areas is presented following these tables. The tax increment program and Plan include measures designed to reduce or eliminate the deficiencies which cause the Area to qualify consistent with the strategy of the City for revitalizing the twenty-two (22) designated industrial corridors.

The loss of businesses from this Area, mirroring the experience of other large urban centers, further documents the trend line and deteriorating conditions of the neighborhood. Closures and abandonment of various industrial plants are further evidence of declining conditions in the Area, lack of private investment and little interest in the Area by the private market. There is in excess of four hundred fifty thousand (450,000) square feet of vacant floor space in major buildings throughout the Area. These properties have been available for several years with little interest being expressed by private sector businesses.

The City and the State have designated a portion of the Area as a State of Illinois Enterprise Zone (Zone Number 5) as a further response to deteriorating conditions in the Area, recognition of the significant needs, and realization that financial incentives are required to attract private investment. The Area, as previously noted, is one (1) of the twenty-two (22) industrial corridors identified by the City as reported in the Pulaski Industrial Corridor -- Strategic Development Plan. (See Appendix -- Attachment Two, (Sub)Exhibit G, Enterprise Zone Map, and (Sub)Exhibit D, Strategic Plan Boundary Map (per December 1996 Strategic Plan)).

The conclusion of the Consultant is that the number, degree and distribution of eligibility factors as documented in this report warrant the designation of the Area as an improved/conservation area as set forth in the Act. In addition, it is also the conclusion of the Consultant that a portion of the Area warrants designation as a vacant/blighted area as set forth in the Act.

The summary tables contained on the following pages highlight the factors found to exist in the Area which cause it to qualify:

Although it may be concluded that the mere presence of the stated eligibility factors noted herein may be sufficient to make a finding of qualification as a Conservation Area, this evaluation was made on the basis that the factors must be present to an extent that would lead reasonable persons to conclude that public intervention is appropriate or necessary. Secondly, the distribution of Conservation Area eligibility factors throughout the Area must be reasonable

so that a good area is not arbitrarily found to be a Conservation Area simply because of proximity to an area that exhibits blighting factors.

### 1. Improved Statutory Factors.

	Eligibility Factors <sup>1</sup>	Existing In Area
	$Age^2$	ninety-one percent (91.0%) of buildings exceed thirty-five (35) years of age
1.	Dilapidation	Minor Extent
2.	Obsolescence	Major Extent
3.	Deterioration	Minor Extent
4.	Illegal use of individual structures	Minor Extent
5.	Presence of structures below minimum code standards	Minor Extent
6.	Abandonment	Minor Extent
7.	Excessive vacancies	Minor Extent
8.	Overcrowding of structures and community facilities	·

### Notes:

<sup>1.</sup> Only three (3) factors are required by the Act for eligibility. Twelve (12) factors are present in the Area. Four (4) factors were found to exist to a major extend and eight (8) were found to exist to a minor extent.

<sup>2.</sup> Age is not a blighting factor for designation but rather a threshold that must be met before an Area can qualify as a Conservation Area.

# 9. Lack of ventilation, light or sanitary facilities Minor Extent 10. Inadequate utilities -- 11. Excessive land coverage Major Extent 12. Deleterious land-use or layout Minor Extent 13. Depreciation of physical maintenance Major Extent 14. Lack of community planning Major Extent

2. Vacant/Unimproved Land -- Statutory Factors.

Existing In Vacant/ Unimproved Portion Of Area.

### Eligibility Factor.

- 1. Two (2) or more of the following factors:
  - i. Obsolete platting (does not exist)
  - ii. Diversity of ownership (does not exist)
  - iii. Tax and assessment delinquencies (does not exist)

Notes:

<sup>1.</sup> Only three (3) factors are required by the Act for eligibility. Twelve (12) factors are present in the Area. Four (4) factors were found to exist to a major extend and eight (8) were found to exist to a minor extent.

Existing In Vacant/ Unimproved Portion Of Area.

### Eligibility Factor.

iv. Flooding (does not exist);

or .

 Area immediately prior to becoming vacant qualified as a blighted improved area;

yes

or

3. Area consists of unused quarry or quarries;

---

or

4. Area consists of unused rail years, rail tracks or railroad right-of-way;

---

or

5. Area prior to designation is subject to chronic flooding caused by improvements;

or

6. Area consists of unused disposal site containing earth, stone, building debris, et cetera;

or

7. Area is not less than fifty (50) nor more than one hundred (100) acres and seventy-five percent (75%) is vacant.

---

Note:

Area qualifies per statutory requirements. Only one (1) factor is required by the Act.

Additional research indicates that the Area on the whole has not been subject to growth and development as a result of investment by private enterprise and will not be developed without action by the City. These have been previously documented. All properties within the Area will benefit from the T.I.F. program.

The analysis above was based upon data assembled by the Consultant. The conclusions presented in this report are those of the Consultant. The local governing body should review this report and, if satisfied with the summary of findings contained herein, adopt a resolution making a finding of a Conservation Area for the improved portion of the Area and a Blighted Area for the vacant portion of the Area, and making this report a part of the public record.

The study and survey of the Area indicate that requirements necessary for designation as an improved/conservation area and a vacant/blighted area are present.

Therefore, the Area is qualified as an improved/conservation area and a vacant/blighted area to be designated as a redevelopment project area and eligible for Tax Increment Financing under the Act (see full text of Appendix -- Attachment One, Eligibility Study).

#### Section VI.

## Redevelopment Plan And Project.

## A. Introduction.

This section presents the Plan and Project for the Redevelopment Project Area. Pursuant to the Act, when the finding is made that an area qualifies as either conservation, blighted, combination of conservation and blighted areas or industrial park conservation area, a Redevelopment Plan must be prepared. A redevelopment plan is defined in the Act at 65 ILCS 5/11-74.4-3(n) as:

the comprehensive program of the municipality for development or redevelopment intended by the payment of redevelopment project costs to reduce or eliminate those conditions the existence of which qualified the redevelopment project area as a "blighted area" or "conservation area" or combination thereof or "industrial park conservation area", and thereby to enhance the tax bases of the taxing districts which extend into the redevelopment project area.

## B. Generalized Land-Use Plan.

The generalized land-use plan for the Area is presented on Appendix -- Attachment Two, (Sub)Exhibit C, Generalized Land-Use Plan.

The generalized land-use plan for the Area will be in effect upon adoption of this Plan This land-use plan is a generalized plan in that it states land-use categories and even alternative land uses that apply to each block in the Area Existing land uses that are not consistent with these categories may still be permitted to exist. However, T.I F. assistance will only be provided for those properties in conformity with this generalized land-use plan.

The Area should be redeveloped primarily as a planned and cohesive industrial, business and employment center providing sites for a wide range of land uses, including industrial, office/research, commercial service, residential, open space, intermodal yard and public and institutional uses. The various land-uses should be arranged and located to minimize conflicts between neighboring land use activities. The intent of this redevelopment program is also to enhance and support the existing, viable industries and commercial businesses in the Area through providing opportunities for financial assistance for expansion and growth

The generalized land-use plan highlights opportunities for industrial and business improvement, enhancement and new development within the Area The generalized land-use plan is focused on maintaining and enhancing sound and viable existing businesses, and promoting new business development at selected locations. The generalized land-use plan designates eleven (11) land-use categories within the Area as follows

- i. Residential/Commercial/Business,
- ii. Commercial/Business/Residential,
- iii Commercial/Business,
- iv Commercial/Business/Industrial,
- v. Industrial,
- vi. Industrial/Commercial/Business,
- vii. Institutional/Industrial/Residential,
- viii Public Use/Institutional,

- ix. Public Use/Institutional/Residential,
- x. Public Use/Institutional/Industrial, and
- xi. Transportation.

These eleven (11) categories, and their location on the map in Appendix --Attachment Two, (Sub)Exhibit C, Generalized Land-Use Plan, were developed from several factors: existing land-use, the existing underlying zoning district and the land-use anticipated in the future. In addition, several sub-areas are identified below. The purpose of discussing these sub-areas is an attempt to reflect the predominant existing land uses that are present in these areas and the homogeneous nature of the uses in these areas:

## Belmont to Fullerton.

This sub-area represents the core of the industrial portion of the Area. This sub-area encompasses the northern half of the Area between Belmont Avenue on the north and Fullerton Avenue on the south. Existing land uses in this sub-area are predominately industrial with a limited number of scattered commercial and residential uses. The residential uses are mainly concentrated in a small pocket (eight (8) single-family units) located along Parker Avenue. The underlying zoning for this sub-area is predominately industrial except for along Diversey Avenue where there is an area zoned in a business category and Kosciuszko Park which is zoned residential.

The generalized land-use plan calls for a continuation of industrial uses in this area and attempts to reflect existing land uses and underlying zoning where possible.

Ken-Well Playground Park and Kosciuszko Park are shown as Public Use. The additional residential component associated with Kosciuszko Park is reflecting the underlying residential zoning district. Along Pulaski Road, Diversey Avenue and Wrightwood Avenue, existing commercially zoned areas and larger commercial land uses are identified. The large area north of Diversey Avenue currently zoned in a business category includes an industrial component to reflect current land use. The area identified for public use north of Wrightwood Avenue and west of the Metra tracks is the new State Emissions Test Center.

It is not the intent of this generalized land-use plan to eliminate existing non-industrial and non-commercial uses in this sub-area. The intent is to prohibit the expansion of these uses and allow the industrial nature of the sub-area to remain intact The existing non-industrial and non-commercial uses should remain until such time that they are no longer viable for their current use.

#### Fullerton Avenue.

Existing land-use along Fullerton Avenue is predominately commercial and the underlying zoning designations are either commercial or business. The generalized land-use plan calls for these uses to continue. Scattered residential or second floor residential uses are currently located along Fullerton Avenue. However, residential uses are not the dominant land-use in this sub-area. It is not the intent of this generalized land-use plan to eliminate existing non-commercial uses. The intent of this generalized land-use plan is to prohibit the expansion of residential uses and allow the commercial nature of Fullerton Avenue to remain intact. The existing residential uses should remain until such time that they are no longer viable for residential use.

## Fullerton to North

This portion of the Area is bounded by Fullerton Avenue on the north and North Avenue on the south. This sub-area is mixed of industrial, commercial and residential uses Commercial uses are concentrated along Pulaski Road and Armitage Avenue and there is a pocket of residential uses (eleven (11) single-family uses) located near Dickens and Shakespeare Avenues. Most of the sub-area is zoned for industrial use The exception is Christa McAuliffe School that is zoned residential.

The generalized land-use plan identifies much of this sub-area for industrial use. This is reflective of the underlying industrial zoning. Several locations are identified for public and institutional uses reflecting existing uses or anticipated institutional development.

Commercial uses are identified along Armitage Avenue and Pulaski Road to reflect existing commercial development and to allow for commercial service uses in the Area. It is not the intent of this generalized land-use plan to eliminate existing uses. The intent of this generalized land-use plan is to prohibit the expansion of existing non-industrial uses in this sub-area so that the industrial portions of the sub-area can remain intact. The existing non-industrial uses should remain until such time that they are no longer viable for their current use

## North Avenue.

This sub-area consists of North Avenue from Lowell Avenue on the west to the Metra tracks on the east and a one (1) block section of Pulaski Road from North Avenue to LeMoyne Drive. Existing land uses in this sub-area are predominately commercial with sparse residential uses at street level and multiple buildings with second story residential or office uses. The majority of the North Avenue sub-area is zoned for commercial or business uses except for one (1) small area at North Avenue and Springfield Avenue that is zoned in residential category and is currently used as a church.

The generalized land-use plan reflects existing land-use and zoning and calls for the sub-area to continue to serve as a commercial district. The generalized land-use plan adds the residential component to reflect existing street level and second floor residential uses. However, residential uses should not be permitted to expand beyond their current limits in terms of street level uses. The intent in this sub-area is for continued commercial uses at street level with second floor residential and office uses.

#### Grand Avenue.

The Grand Avenue sub-area extends along Grand Avenue from Lowell Avenue on the west to Hamlin Avenue on the east and includes Pulaski Road south of LeMoyne Drive.

Existing uses in this sub-area are a mix of residential, commercial and industrial uses. The entire sub-area is zoned in commercial or business categories. The generalized land-use plan reflects the underlying zoning and calls for a majority of the sub-area to continue to be used for commercial purposes. The block located to the northwest of the Pulaski Road and Grand Avenue intersection includes an industrial component to reflect existing land uses at this location. It is not the intent of this generalized land-use plan to eliminate existing non-commercial uses in this sub-area. The intent of this generalized land-use plan is to prohibit the expansion of existing non-commercial uses in this sub-area so that the commercial nature of Grand Avenue can remain intact.

All redevelopment project activities shall be subject to the provisions of the City's ordinances and applicable codes as may be in existence and may be amended from time-to-time.

# C. Redevelopment Projects.

To achieve the objectives proposed in the Plan, a number of projects and activities will need to be undertaken. An essential element of the Plan is a combination of private projects, as well as public projects and infrastructure improvements. Projects and activities necessary to implement the Plan may include the following:

- 1. Private Redevelopment Projects: Rehabilitation of existing properties including adaptive reuse of certain existing buildings built for one (1)use but proposed for another use. New construction or reconstruction of private buildings at various locations as permitted by the Plan.
- 2. Public Redevelopment Projects: Public projects and support activities will be used to induce and complement private investment. These may include, but are not limited to: street improvements, building rehabilitation, land assembly and site preparation, street work, transportation improvement programs and facilities, public utilities (water, sanitary and storm sewer facilities), environmental clean-up, park improvements, school improvements, landscaping, traffic signalization, promotional and improvement programs, signage and lighting, as well as other programs of financial assistance, as may be provided by the City and permitted by the Act.

The estimated costs associated with the eligible public redevelopment projects are presented in Table Three, Estimated Redevelopment Project Costs shown on the next page. These are projects that are necessary to carry out the capital improvements and programs identified in prior plans for the Pulaski Corridor and to address the additional needs identified in preparing this Plan. This estimate includes reasonable or necessary costs incurred or estimated to be incurred in the implementation of this Plan.

The City proposes to achieve its redevelopment goals and objectives for the Area through the use of public financing techniques including, but not limited to, tax increment financing; to undertake some or all of the activities and improvements authorized under the Act, including the activities and improvements described herein. The City also reserves the right to undertake additional activities and improvements authorized under the Act, if the need for activities or improvements change as redevelopment occurs in the Area.

# Table Three.

# Estimated Redevelopment Project Costs.

	Activity	Cost
1.	Planning, Legal, Professional Services, Administrative	\$ 2,000,000
2.	Property Assembly; Site Clearance and Clean-Up; Site Preparation	20,000,000
3.	Rehabilitation Costs	9,000,000
4.	Public Works or Improvements	18,000,000
5.	Job Training	6,000,000
6.	Taxing Districts' Capital Costs	6,000,000
7.	Relocation Costs	3,000,000
8.	Interest Subsidy	950,000
	*Total Redevelopment Project Costs:	\$64,950,000

<sup>\*</sup>In addition to the above stated costs, each issue of bonds issued to finance a phase of the project may include an amount of proceeds sufficient to pay customary and reasonable charges associated with the issuance of such obligations. Adjustments to the estimated line item costs above are expected and may be made by the City without amendment to the Plan. Each individual project cost will be re-evaluated in light of projected private development and resulting incremental tax revenues as it is considered for public financing under the provisions of the Act. The totals of line items set forth above are not intended to place a total limit on the described expenditures. Adjustments may be made in line items within the total, either increasing or decreasing line item costs as a result of changed redevelopment costs and needs.

The City may enter into redevelopment agreements with public or private entities for the furtherance of this Plan. Such redevelopment agreements may be for the assemblage of land; the construction, rehabilitation, renovation or restoration of improvements or facilities; the provision of services; or any other lawful purpose. Redevelopment agreements may contain terms and provisions that are more specific than the general principles set forth in this Plan and which may include affordable housing requirements.

## 3. Property Assembly.

Property acquisition and land assembly by the private sector in accordance with this Plan will be encouraged by the City. Additionally, the City may encourage the preservation of buildings that are structurally sound and compatible with the overall redevelopment of the Area.

To meet the goals and objectives of this Plan, the City is authorized to acquire and assemble property throughout the Area. The attached Appendix --Attachment Two, Exhibit H-1, Land Acquisition Map, graphically illustrates the location of properties to be acquired. The majority (approximately ninetyfour percent (94%)) of properties included on Exhibit H-1, Land Acquisition Map are vacant or contain vacant structures. Exhibit H-2, Land Acquisition List indicates, in detail, properties to be acquired. Parcels of land may be acquired for the purposes of land assembly for future redevelopment. Site preparation may include demolition of existing improvements and environmental remediation, where appropriate. To meet the goals, policies or objectives of this Plan, the City may acquire and assemble property throughout the Area. Land assemblage by the City may be done by purchase, exchange, donation, lease or eminent domain and may for the purposes of (a) sale, lease or conveyance to private developers, or (b) sale, lease, conveyance or dedication for the construction of public improvements or facilities. Furthermore, the City may require written redevelopment agreements with developers before acquiring any properties.

As appropriate, the City may devote acquired property to temporary uses until such property is scheduled for disposition and redevelopment.

The City may demolish improvements, remove and grade soils and prepare sites with soils and materials suitable for new construction. Acquisition, clearance and demolition will, to the greatest extent possible, be timed to coincide with redevelopment activities so that tax-producing redevelopment closely follows site clearance.

The City may (a) acquire any historical structure (whether a designated City or State landmark or on, or eligible for, nomination to the National Register of Historic Places); (b) demolish any non-historic feature of such structure; and (c) incorporate any historic structure or historic feature into a development on the subject property or adjoining property.

Presently, there are no designated historic landmarks within the boundaries of the Area. However, there were several buildings identified as significant in a survey of historic landmarks undertaken by the City. In addition, several arterial streets in the Area (North, Fullerton, Grand Avenue and the southern portion of Pulaski Road) contain commercial districts that are intact from an urban design and streetscape perspective.

In connection with the City exercising its power to acquire real property not currently identified on Exhibit H-1 under the Act in implementing the Plan, the City will follow its customary procedures of having each such acquisition recommended by the Community Development Commission (or any successor commission) and authorized by the City Council of the City. Acquisition of such real property as may be authorized by the City Council does not constitute a change in the nature of this Plan.

For properties described on Appendix -- Attachment Two, Exhibit H-1, (Land Acquisition Map), acquisition of occupied property by the City shall commence within four (4) years from the date of the publication of the ordinance approving the Plan. Acquisition shall be deemed to have commenced with the sending of an offer letter. After the expiration of this four (4) year period, the City may acquire such property pursuant to this Plan under the Act according to its customary procedures, as described in the immediately preceding paragraph.

Businesses or households legally occupying properties that are acquired by the City may be provided with relocation advisory and/or financial assistance as determined by the City.

## D. Assessment Of Financial Impact.

The following major taxing districts presently levy taxes against properties located within the Area:

Cook County. The County has principal responsibility for the protection of persons and property, the provision of public health services and the maintenance of County highways.

Cook County Forest Preserve District The Forest Preserve District is responsible for acquisition, restoration and management of lands for the purpose of protecting and preserving open space in the City and County for the education, pleasure and recreation of the public

Metropolitan Water Reclamation District of Greater Chicago This district provides the main trunk lines for the collection of wastewater from cities, villages and towns, and for the treatment and disposal thereof.

Chicago Community College District 508 This district is a unit of the State of Illinois system of public community colleges, whose objective is to meet the educational needs of residents of the City and other students seeking higher education programs and services.

Board of Education of the City of Chicago. General responsibilities of the Board of Education include the provision, maintenance and operations of educational facilities and the provision of educational services for kindergarten through twelfth grade. Christa McAuliffe Elementary School is located within the boundaries of the Area. This school is located on Appendix -- Attachment Two, (Sub)Exhibit B, Existing Land-Use Assessment Map. Not included in the boundary of the Area but serving portions of the general neighborhood are the following public schools Kelvyn High School, Harriet Beecher Stowe, Nixon, Mozart and Ames Elementary Schools.

Chicago Park District. The Park District is responsible for the provision, maintenance and operation of park and recreational facilities throughout the City and for the provision of recreation programs. Ken-Well Playground, Kosciuszko and Mozart parks are located within the Area and are located on the Appendix -- Attachment Two, Existing Land-Use Assessment Map

Chicago School Finance Authority The Authority was created in 1980 to exercise oversight and control over the financial affairs of the Board of Education

City of Chicago The City is responsible for the provision of a wide range of municipal services, including: police and fire protection, capital improvements and maintenance, water supply and distribution, sanitation service; building, housing and zoning codes, et cetera

In addition to the major taxing districts summarized above, the Northwest Home Equity Assurance program has taxing jurisdiction over the Area and the Chicago Library Fund no longer extends a tax levy but continues to exist for the purpose of receiving delinquent taxes. The City finds that the financial impact of the Plan and the Area on or increased demand for facilities or services from any taxing district is not significant. The replacement of vacant and underutilized properties with industrial development may cause some increased demand for the services and/or capital improvements provided by the Metropolitan Water Reclamation District (M.W.R.D.), and fire and police protection as well as sanitary collection, recycling, etc. by the City. It is expected that any increase in demand for sanitary and storm sewage facilities can be adequately handled by existing treatment facilities of the M.W.R.D.. Likewise, facilities of the City of Chicago are adequate to handle any increased demands that may occur.

The major thrust of this Plan is to: revitalize and restore existing business areas; assemble tracts of land for new private business development; accomplish the planned program of public improvements; achieve new business in-fill development wherever possible and address the needs identified herein which cause the area to qualify for T.I.F.. Existing built-up areas are proposed to be revitalized and stabilized. This will not result in a need for new facilities or expanded services from area taxing bodies but T.I.F. funds may be used to improve Sharon Christa McAuliffe Elementary School and three (3) public parks (Ken-Well, Mozart and Kosciuszko) may also be improved with T.I.F. funds.

The Area represents a very small portion (one-quarter of one percent (0.25%)) of the total tax base of the City. E.A.V. in the Area has been growing at a rate well below that of the City of Chicago and Cook County in recent years as previously noted. Hence, the taxing bodies will benefit from a program designed to stabilize the tax base in the Area, check the declining tax revenues that are the result of deterioration in the Area and attract new growth and development in the future.

It is expected that benefits from new public and private investment targeted in the Area will result in spillover of new development and investment in property, and therefore increased property values, in adjoining neighborhoods of the community. The potential for the realization of this trend is borne out by data that was compiled by the Illinois Department of Revenue (D.O.R.). In a recent report from December 10, 1997, the D.O.R. notes that E.A.V. grows at a faster rate (six and seven-tenths percent (6.7%)) in areas outside of T.I.F. boundaries, in communities where T.I.F.'s have been created. In communities that have not created T.I.F.'s, the E.A.V. grew by only three and five- tenths percent (3.5%). Therefore, D.O.R.'s research suggests that establishment of the Pulaski Corridor T.I.F. program is very likely to also have this spillover effect and will generate additional tax revenue for the City and other local taxing bodies from investment outside its borders.

The City will monitor the progress of the Plan and its future impacts on all

local taxing bodies In the event significant adverse impacts are identified that increase demands for facilities or services in the future, the City will consider utilizing tax increment proceeds or other revenues, to the extent they are available, to assist in addressing the needs.

## E. Prior Efforts.

A description has been previously given regarding prior plans, studies and activities initiated by the City and others designed to guide the revitalization of the Area. Each of these prior efforts involved area residents, elected officials, businesses and groups such as the Greater North Pulaski Development Corporation. Numerous meetings in the Area have elicited comments and inputs from those residing in or doing business in the Area.

Each of the efforts outlined previously have documented the need for continued and broader efforts to address the very significant needs of the Area. The community leaders and businesses point to the need for expanded concerted efforts to:

- -- eliminate the numerous blighted areas,
- -- redevelop abandoned sites.
- -- reduce crime;
- improve transportation services, including provision of centralized parking areas, incorporation of vehicular traffic and safety measures and viaduct improvements;
- -- initiate employment training programs so as to better prepare the labor force in the area for employment opportunities,
- undertake physical improvements to improve the appearance, image and marketability of the Area; and
- encourage other proposals that can create long-term economic life and stability

## Section VII.

# Statutory Compliance And Implementation Strategy.

The development and follow through of an implementation strategy is an essential element in achieving the success of this Plan. In order to maximize program efficiency and to take advantage of current developer interest in the Area, and with full consideration of available funds, a phased implementation strategy will be employed.

A combination of private investments and projects and public improvements and projects is an essential element of the Plan. In order to achieve this end, the City may enter into agreements with public entities or private developers, where deemed appropriate by the City, to facilitate public or private projects. The City may also contract with others to accomplish certain public projects and activities as contained in this Plan.

Costs that may be incurred by the City in implementing this Plan may include, without limitation, project costs and expenses that may be eligible under the Act, as amended from time to time, including those costs that are necessary and related or incidental to those listed below as currently permitted by the Act:

- 1. Costs of studies, surveys, development of plans and specifications, implementation and administration of the Plan including but not limited to staff and professional service costs for architectural, engineering, legal, marketing, financial, planning or other services.
- 2. Property assembly costs, including but not limited to acquisition of land and other property, real or personal or rights or interests therein, demolition of buildings and the clearing and grading of land.
- 3. Costs of rehabilitation, reconstruction or repair or remodeling of existing public or private buildings and fixtures.
- 4. Cost of construction of public works or improvements.
- 5. Cost of job training and retraining projects.
- 6. Financing costs, including but not limited to all necessary and incidental expenses related to the issuance of obligations and which may include payment of interest on any obligations issued thereunder accruing during the estimated period of construction of any redevelopment project for which such obligations are issued and for not

- exceeding thirty-six (36) months thereafter and including reasonable reserves related thereto.
- 7. All or a portion of a taxing district's capital costs resulting from the redevelopment project necessarily incurred or to be incurred (consistent with statutory requirements) in furtherance of the objectives of the Plan and Project, to the extent the municipality by written agreement accepts and approves such costs.
- 8. Relocation costs to the extent that a municipality determines that relocation costs shall be paid or is required to make payment of relocation costs by Federal or State law.
- 9. Payments in lieu of taxes.
- Costs of job training, advanced vocational education or career 10. education, including but not limited to courses in occupational, semitechnical or technical fields leading directly to employment, incurred by one (1) or more taxing districts, provided that such costs: (i) are related to the establishment and maintenance of additional job training, advanced vocational education or career education programs for persons employed or to be employed by employers located in a Redevelopment Project Area; (ii) when incurred by a taxing district or taxing districts other than the municipality, are set forth in a written agreement by or among the municipality and the taxing district or taxing districts, which agreement describes the program to be undertaken, including but not limited to the number of employees to be trained, a description of the training and services to be provided, the number and type of positions available or to be available, itemized costs of the program and sources of funds to pay for the same, and the term of the agreement. Such costs include, specifically, the payment by community college districts of costs pursuant to Sections 3-37, 3-38, 3-40 and 3-40.1 of the Public Community College Act and by school districts of costs pursuant to Sections 10-22.20a and 10-23.3a of the School Code.
- 11. Interest costs incurred by a redeveloper related to the construction, renovation or rehabilitation of a redevelopment project provided that:
  - (A) such costs are to be paid directly from the special tax allocation fund established pursuant to the Act; and
  - (B) such payments in any one (1) year may not exceed thirty percent (30%) of the annual interest costs incurred by the

redeveloper with regard to the redevelopment project during that year; and

- (C) if there are not sufficient funds available in the special tax allocation fund to make the payment pursuant to this paragraph (11) then the amounts so due shall accrue and be payable when sufficient funds are available in the special tax allocation fund; and
- (D) the total of such interest payments paid pursuant to this Act may not exceed thirty percent (30%) of the total: (i) cost paid or incurred by the redeveloper for the redevelopment project plus (ii) redevelopment project costs excluding any property assembly costs and any relocation costs incurred by a municipality pursuant to this Act.

## A. Most Recent Equalized Assessed Valuation.

The most recent total equalized assessed valuation for the Area has been estimated by the City at approximately Eighty-one Million Nine Hundred Thousand Dollars (\$81,900,000) (see attached list of P.I.N.'s, Appendix -- Attachment Four, 1997 E.A.V. by Tax Parcel). This figure will be verified by the County Clerk of Cook County. If the (current tax year) E.A.V. shall become available prior to the date of the adoption of the Plan by the City Council, the City may update the Redevelopment Plan by replacing the (previous tax year) E.A.V. with the (current tax year) without further City Council action.

## B. Redevelopment Valuation.

Contingent on the adoption of this Plan and Project and commitment by the City to the redevelopment program, it is anticipated that several major private developments and/or improvements may occur within the Area.

The private redevelopment investment and anticipated growth that will result from redevelopment and rehab activity in this Area is expected to increase the equalized assessed valuation by approximately Fifteen Million Dollars (\$15,000,000) to Twenty-Five Million Dollars (\$25,000,000). This is based, in part, upon an assumption that the undeveloped land will be built upon with new industrial development and that the vacant building area will be improved and increase in assessed value. These actions will stabilize values in the remainder of the area and further stimulate rehab and expansion of existing viable businesses.

## C. Sources Of Funds.

The primary source of funds to pay for Redevelopment Project Costs associated with implementing the Plan shall be funds collected pursuant to tax increment allocation financing to be adopted by the City. Under such financing, tax increment revenue resulting from increases in the E.A.V. of property, in the Area shall be allocated to a special fund each year (the "Special Tax Allocation Fund"). The assets of the Special Tax Allocation Fund shall be used to pay Redevelopment Project Costs and retire any obligations incurred to finance Redevelopment Project Costs.

In order to expedite the implementation of the Plan and construction of the public improvements and projects, the City of Chicago, pursuant to the authority granted to it under the Act, may issue bonds or other obligations to pay for the eligible Redevelopment Project Costs. These obligations may be secured by future revenues to be collected and allocated to the Special Tax Allocation Fund.

If available, revenues from other economic development funding sources, public or private, will be utilized. These may include City, State and Federal Programs, local retail sales tax, applicable revenues from any adjoining tax increment financing areas, and land disposition proceeds from the male of land in the Area, as well as other revenues. The final decision concerning redistribution of yearly tax increment revenues may be made a part of a bond ordinance.

The Area is presently contiguous to the Northwest Industrial Corridor Redevelopment Project Area, and in the future, may be contiguous to, or be separated only by a public right-of-way from, other redevelopment project areas created under the Act. The City may utilize net incremental property taxes received from the Area to pay eligible redevelopment project costs, or obligations issued to pay such costs, in other contiguous redevelopment project areas, or those separated only by a public right-of-way, and vice versa. In addition, the City reserves the right to incorporate changes in the statute that allow cities to pool funds from one T.I.F. Area to another. The amount of revenue from the Area made available to support such contiguous redevelopment project areas or areas separated only by a public right-of-way, or pool areas, when added to all amounts used to pay eligible Redevelopment Project Costs within the Area, shall not at any time exceed the total Redevelopment Project Costs described in this Plan.

The Area may become contiguous to, or be separated only by a public right-ofway from, redevelopment project areas created under the Industrial Jobs Recovery Law (65 ILCS 5/11-74.6-1, et seq.) (1996 State Bar Edition), as amended. If the City finds that the goals, objectives and financial success of such contiguous redevelopment project areas or those separated only by a public right-of-way are interdependent with those of the Area, the City may determine that it is in the best interests of the City and in furtherance of the purposes of the Plan that net revenues from the Area be made available to support any such redevelopment project areas, and vice versa. The City, therefore, proposes to utilize net incremental revenues received from the Area to pay eligible redevelopment project costs (which are eligible under the Industrial Jobs Recovery Law referred to above) in any such areas, and vice versa. Such revenues may be transferred or loaned between the Area and such areas. The amount of revenue from the Project Area so made available, when added to all amounts used to pay eligible redevelopment project costs within the Area or other areas, shall not at any time exceed the total Redevelopment Project Costs described in this plan.

# D. Nature And Term Of Obligation.

Without excluding other methods of City or private financing, the principal source of funding will be those deposits made into the Special Tax Allocation Fund of monies received from the taxes on the increased value (above the initial equalized assessed value) of real property in the Area. These monies may be used to repay private or public sources for the expenditure of funds made as Redevelopment Project Costs for applicable public or private redevelopment activities noted above, or may be used to amortize Tax Increment Revenue obligations, issued pursuant to this Plan, for a term not to exceed twenty (20) years bearing an annual interest rate as permitted by law. Revenues received in excess of one hundred percent (100%) of funds necessary for the payment of principal and interest on the bonds and not needed for other redevelopment project costs or early bond retirements may be declared as surplus and become available for distribution annually to the taxing bodies to the extent that this distribution of surplus does not impair the financial viability of the project or the bonds. One (1) or more bond issues may be sold at any time in order to implement this Plan.

# E. Completion Of Redevelopment Plan.

The estimated date for the completion of the Plan is no later than twenty-three (23) years from the date of adoption of the Plan by the City.

F. Commitment To Fair Employment Practices And Affirmative Action Plan.

The City is committed to and will affirmatively implement the following principles with respect to this Plan:

- 1. The assurance of equal opportunity in all personnel and employment actions, including, but not limited to: hiring, training, transfer, promotion, discipline, fringe benefits, salary, employment working conditions, termination, et cetera, without regard to race, color, religion, sex, age, handicapped status, national origin, creed or ancestry.
- 2. Redevelopers will meet City of Chicago standards for participation of Minority Business Enterprises and Woman Business Enterprises and the City Resident Construction Worker Employment Requirement as required in redevelopment agreements.
- 3. This commitment to affirmative action will ensure that all members of the protected groups are sought out to compete for all job openings and promotional opportunities.

In order to implement these principles, the City shall require and promote equal employment practices and affirmative action on the part of itself and its contractors and vendors. In particular, parties engaged by the City shall be required to agree to the principles set forth in this section.

G. Amending The Redevelopment Plan.

This Plan may be amended in accordance with the provisions of the Act. In addition, the City shall adhere to all reporting requirements and other statutory provisions.

H. Conformity Of The Redevelopment Plan (Plan) For The Project Area (Area) To Land-Uses Approved By The Planning Commission Of The City.

This Plan and the Project described herein include the generalized land uses set forth on the Generalized Land-Use Plan, as approved by the Chicago Plan Commission prior to the adoption of the Plan by the City of Chicago.

# I. City Policies.

- 1. The City may incur redevelopment project costs that are paid for from funds of the City other than incremental taxes and the City may then be reimbursed for such costs from incremental taxes.
- 2. The City intends to monitor development in the Area and with the cooperation of the other affected taxing districts will attempt to ensure that any increased needs for schools and open lands are addressed in connection with any particular residential development.
- 3. Businesses or households legally occupying properties to be acquired by the City may be provided with relocation advisory and financial assistance as determined by the City.
- 4. The City requires that developers who receive T.I.F. assistance for market rate housing set aside twenty percent (20%) of the units to meet affordability criteria established by the City's Department of Housing. Generally, this means the affordable for-sale units should be priced at a level that is affordable to persons earning no more than one hundred twenty percent (120%) of the area median income, and affordable rental units should be affordable to persons earning no more than eighty percent (80%) of the area median income.
- 5. The City may enter into redevelopment agreements or intergovernmental agreements with private entities to construct, rehabilitate, renovate or restore private improvements on one (1) or several parcels (collectively referred to as Redevelopment Projects).
- 6. The City may acquire property consistent with provisions stated in Section VI (C), Redevelopment Projects.
- 7. The City will pursue their overall goal of employment of residents within and surrounding the Area in jobs in the Area and in adjacent redevelopment project areas. In this regard, the following objective are established to meet the goals of the Plan and Project:
  - i. Establish job readiness and job training programs to provide residents within and surrounding the Area with the skills necessary to secure entry level and permanent jobs in the Area and in adjoining Areas.

ii Secure commitments from employers in the Area and adjacent Areas to interview graduates of the Area's job readiness and job training programs

The above includes taking appropriate actions to work with Area employers, local community organizations and residents to provide job readiness and job training programs that meet employers hiring needs.

[Location Map and Table 2 referred to in this Pulaski Corridor Tax Increment Financing Redevelopment Plan and Project printed on pages 3799 through 3800 of this Journal.]

[(Sub)Exhibits "B", "C", "D", "E", "F", "G", "H-1" and "H-2" of Attachment 2 -- Maps and Plan Exhibits referred to in this Pulaski Corridor Tax Increment Financing Redevelopment Plan and Project printed on pages 3801 through 3808 of this Journal.]

[(Sub)Exhibit "A" of Attachment 2 -- Maps and Plan Exhibits referred to in this Pulaski Corridor Tax Increment Financing Redevelopment Plan and Project constitutes Exhibit "E" to the ordinance and is printed on page 3851 of this Journal]

[Attachment 3 -- Legal Description referred to in this Pulaski Corridor Tax Increment Financing Redevelopment Plan and Project constitutes Exhibit "C" to the ordinance and is printed on pages 3837 through 3849 of this Journal.]

[Attachment 4 -- 1997 Estimated E.A V. by Tax Parcel referred to in this Pulaski Corridor Tax Increment Financing Redevelopment Plan and Project printed on pages 3809 through 3831 of this Journal.]

Attachment 1 -- Eligibility Study referred to in this Pulaski Corridor Tax Increment Financing Redevelopment Plan and Project reads as follows:

Attachment One.
(To Pulaski Corridor Tax Increment Financing
Redevelopment Plan And Project)

Eligibility Study.

Pulaski Corridor Tax Increment Financing
Redevelopment Plan And Project

City Of Chicago

January 26, 1999.

I.

Introduction.

PGAV Urban Consulting (the "Consultant") has been retained by the City of Chicago (the "City") to prepare a tax increment redevelopment plan for the proposed redevelopment project area known as the Pulaski Corridor, Chicago, Illinois (the "Area"). Prior to preparation of the redevelopment plan, the Consultant undertook various surveys and investigations of the Area to determine whether the Area, containing all or part of 114 full or partial City blocks and nearly 383 acres, qualifies for designation as a tax increment financing district, pursuant to the Illinois Tax Increment Allocation Redevelopment Act, 65 ILCS 5/11-74.4-1, et seq., (1996 State Bar Edition), as amended (the "Act"). This report summarizes the analyses and findings of the Consultant's work. This assignment is the responsibility of the Consultant who has prepared this Eligibility Study with the understanding that the City would rely: 1) on the findings and conclusions of this Eligibility Study in proceeding with the designation of the Area as a redevelopment project area under the Act,

and 2) on the fact that the Consultant has obtained the necessary information to conclude that the Area can be designated as a redevelopment project area in compliance with the Act.

Following this introduction, Section II presents background information of the Area including the geographic location, description of current conditions and area data; Section III documents the building condition assessment and qualifications of the Area as a conservation area under the Act. Section IV, Summary and Conclusions, documents the findings of the Eligibility Study.

This Eligibility Study is a part of the overall tax increment redevelopment plan (the "Plan") for the Area. Other portions of the Plan contain information and documentation as required by the Act for a redevelopment plan.

II.

# Background Information.

## A. Location And Size Of Area.

The Area is located four (4) miles west of downtown Chicago and approximately two (2) miles north of the Eisenhower Expressway. The Area contains nearly three hundred eighty-three (383) acres and consists of one hundred fourteen (114) (full and partial) blocks.

The Area is generally linear in shape and parallels the former Chicago, Milwaukee, St. Paul and Pacific (C.M.S.P. & P.) railroad right-of-way between West Belmont and West North Avenues along its north/south axis. There are also several linear corridors extending from this main spine. The corridors are aligned along the following arterial streets: West Fullerton Avenue between North Springfield Avenue and North Kostner Avenue; West North Avenue between North Lowell Avenue and North Ridgeway Avenue; and West Grand Avenue between North Hamlin Avenue and North Lowell Avenue.

The boundaries of the Area are described in the Plan, Legal Description (Attachment Three -- Appendix) and are geographically shown on Plan, (Sub)Exhibit A, Boundary Map (Attachment Two -- Appendix). The existing land uses are identified on Plan, (Sub)Exhibit B, Existing Land-Use Assessment Map (Attachment Two -- Appendix).

# B. Description Of Current Conditions.

The Area consists of one hundred fourteen (114) (full and partial) city blocks, five hundred twelve (512) buildings and approximately eight hundred eighty-three (883) parcels covering nearly three hundred eighty-three (383) acres. Of the nearly three hundred eighty-three (383) acres in the Area, the gross land-use percentage breakdown is as follows: industrial -- forty-five and nine-tenths percent (45.9%); commercial -- five and nine-tenths percent (5.9%); residential -- one and six-tenths percent (1.6%); institutional and related -- five and four-tenths percent (5.4%); vacant undeveloped parcels -- one and nine-tenths percent (1.9%); and public right-of-way -- thirty-nine and three-tenths percent (39.3%).

Much of the Area is in need of redevelopment, rehabilitation and revitalization and is characterized by:

- -- deteriorated buildings and site improvements;
- -- obsolescence;
- -- excessive land coverage;
- -- excessive vacancies;
- depreciation of physical maintenance;
- -- deleterious land-use and layout; and
- -- lack of community planning.

The Area on the whole has not been subject to growth and development through investment by private enterprise and would not be reasonably anticipated to be developed without the adoption of the Plan. Age and the requirements of contemporary commercial and industrial tenants have caused portions of the Area and its building stock to become obsolete and may result in further disinvestment in the Area. Several industries have left the Area or reduced their work force substantially in the last two (2) decades (Fertig-March, Wells-Gardner Electric, American Decal, Allside Lumber). In some instances viable areas are declining due to deteriorating public improvements, inadequate public parking areas for commercial properties or industrial employees and deteriorating site improvements associated with vacant properties. Prior efforts by the City, Area leaders and residents, businesses and groups such as Greater North Pulaski Development Corporation have, in some instances, met with

limited success and are in need of additional support to prevent the spread of decline throughout the Area. The City has prepared a Transportation Plan and Program for the North Pulaski Industrial Corridor. The Greater North Pulaski Development Corporation developed the Pulaski Industrial Corridor Strategic Development Plan in an attempt to attract new growth and development. In addition, in an effort to retain existing businesses and industry, the City has begun to implement limited capital improvements for street and alley repair and repaving.

The City and the State of Illinois ("State") have designated a portion of this section of the community as an Enterprise Zone (see Plan, Appendix -- Attachment Two, (Sub)Exhibit G, Enterprise Zone Map). As noted on the map, a substantial portion of the Area qualifies under the various provisions of the State of Illinois Enterprise Zone Act. This initiative may be responsible in part, for creating some stabilized "pockets" in the Area but has not eliminated further decline. However, in the future, the Enterprise Zone in conjunction with components of this tax increment finance strategy, will greatly assist in addressing Area problems.

In the period of 1991 through 1997, the City of Chicago equalized assessed value increased from Twenty-seven Billion Four Hundred Million Dollars (\$27,400,000,000) to Thirty-three Billion Four Hundred Million Dollars This represents a gain of Six Billion Dollars (\$33,400,000,000). (\$6,000,000,000) (annual average of three and six-tenths percent (3.6%) during this six (6) year period. Cook County equalized assessed valuation ("E.A.V.") increased from Sixty Billion Dollars (\$60,000,000,000) in 1992 to Seventy-five Billion Five Hundred Million Dollars (\$75,500,000,000) in 1997 for a gain of Fifteen Billion Five Hundred Million (\$15,500,000,000) four and three-tenths percent (4.3%) during this six (6) year period. In 1997, the E.A.V. of the Area was Eighty-one Million Nine Hundred Thousand Dollars (\$81,900,000). This represents an average annual growth rate of approximately one and eight-tenths percent (1.8%) during the six (6) year period between 1991 and 1997. Further, approximately one and six-tenths percent (1.6%) of the properties in the Area are delinquent in the payment of 1996 real estate taxes and two hundred forty-one (241) building code violations have been issued on buildings in the Area since July of 1993.

Of the approximately five hundred twelve (512) buildings and three hundred eighty-three (383) acres in the Area, only twelve (12) major new buildings have been built in the past decade according to building permit information provided by the City. Of these twelve (12) buildings only three (3) are industrial buildings. Approximately ninety-one percent (91%) of the buildings in the Area exceed thirty-five (35) years of age.

Long-term (more than one (1) year) vacancies exist in some buildings and two (2) large vacant tracts of land exist that have not generated private development interest. The two (2) vacant tracts and over four hundred fifty thousand (450,000) square feet of vacant industrial floor area add significantly to the view that the Area may experience additional evidence of blight and that market acceptance of portions of the Area is not favorable.

It is clear from the study of this Area and documentation in this Eligibility Study (long-term vacancies, properties that are tax delinquent, absence of new development occurring, stagnant E.A.V., et cetera) that private investment in revitalization and redevelopment has not occurred to overcome the blighted conditions that currently exist. The Area is not reasonably expected to be developed without the aggressive efforts and leadership of the City, including the adoption of the Plan.

#### C. Area Data And Profile.

As a part of the City's overall strategy to: address blighted conditions in targeted areas, increase property values, retain viable businesses; recruit new businesses into the City and check the loss of industrial jobs from the inner-City, the City designated various industrial corridors (in 1994) for programs of planning and capital improvements. Each of these corridors has received or will receive funding for planning and capital improvement programs.

Overall goals of the Strategic Development Plan (December, 1996) for the Pulaski Corridor addressed the five (5) requirements of the industrial corridor planning process as developed by the City.

These goals are in addition to those of the tax increment finance program:

- improve safety and security;
- 2. improve accessibility and functionality;
- develop a management entity;
- 4. improve the appearance and establish an identity; and
- 5. increase the Area's marketability and competitiveness.

The Pulaski Corridor is one (1) of twenty-two (22) industrial corridors identified by the City. It is located approximately five (5) miles west of Downtown Chicago.

The corridor is approximately three (3) miles north of the Eisenhower Expressway (I-290) and one (1) mile south of the Kennedy Expressway (I-94).

As noted in the Introduction, the Area is generally linear in shape and parallels the former Chicago Minneapolis St. Paul and Pacific (C.M.S.P.&P.) railroad right-of-way between Belmont and North Avenues along its north/south axis. There are also two (2) linear sections in the Area aligned in east/west orientations that stretch westward along Fullerton and North Avenues.

The Pulaski Corridor contains approximately eighty-five (85) manufacturing firms that employ more than five thousand four hundred (5,400) workers. The two (2) most prevalent types of industrial businesses are fabricated metal products and wholesale trade/durable goods. The largest employment sector is fabricated metal products with the trucking and warehousing sector strong as well. The commercial corridors along Fullerton Avenue, Pulaski Road and North Avenue are home to approximately two hundred fifty (250) commercial businesses and provide employment opportunities to residents in surrounding neighborhoods.

# Public Transportation.

A description of the transportation network of the Area is provided to document the availability of public transportation at the present and for future potential needs of the Area. Included in the following discussion is information as to the needs of the Area derived from the Transportation Plan and Program for the North Pulaski Industrial Corridor prepared in February 1998 for the City of Chicago. Review of this document indicates that the Pulaski Corridor is generally well served by public transportation, including Chicago Transit Authority ("C.T.A.") bus, C.T.A. rail and Metra commuter rail service.

The Pulaski Corridor developed around two (2) major rail lines: the C.M.S.P.& P. and the Soo Line. The former C.M.S.P.& P. line now provides commuter rail service along the Metra Milwaukee District North Line to Fox Lake and there is a Metra station (Healy) located on Fullerton Avenue one (1) block west of Pulaski Road. The Soo Line traverses the southern portion of the Area from east to west and provides only freight service. Currently freight traffic is intermittent along this segment of Soo Line track.

As noted above access to Metra commuter rail service is provided via the Healy station located on Fullerton Avenue west of Pulaski Road in the heart of the Area. C.T.A. bus routes that traverse the corridor and areas surrounding the corridor include:

# North/South Routes

-- Route 53: Pulaski Road

- Route 65: Grand Avenue (northwest/southeast)

-- Route 56: Milwaukee Avenue (northwest/southeast)

-- Route 82: Kimball Avenue

# East/West Routes

-- Route 77: Belmont Avenue

-- Route 76: Diversey Avenue

-- Route 74: Fullerton Avenue

- Route 73: Armitage Avenue

-- Route 72: North Avenue

Route 74 (Fullerton) provides a direct connection to the Metra commuter line at the Healy station. Route 53 (Pulaski) provides direct connections to the C.T.A. Blue and Green Lines south of the Area. Routes 56 (Milwaukee) and 76 (Diversey) connect with the C.T.A. Blue Line at the Logan Square Station to the east. The remaining routes all have various direct connections or are within a short distance of other C.T.A. rail service lines. The frequent spacing of bus lines, direct connection service to various C.T.A. train station locations, and Metra commuter service at the Healy Station, provides all sections of the Area with a variety of commuter transit alternatives.

In neighboring industrial areas, ten (10) to fifteen (15) percent of employees utilize C.T.A. buses for transportation to and from their place of work. Applying this factor to the Pulaski corridor would translate into some one thousand one hundred (1,100) to one thousand six hundred (1,600) employees per day utilizing C.T.A. buses for transportation to and from work. Ridership on Metra is much lower. The number of boarding and alighting passengers at the Metra Healy Station was five hundred six (506) in 1995. This 1995 figure is a significant decline from the eight hundred sixty-four (864) passengers counted in 1979. The factors influencing the use of transit include environmental (safety and security) conditions at stations and stops and the accessibility of transit service

to places of employment in the Area.

Street System.

Regional. Access to the regional street system is primarily provided via the Kennedy Expressway (I-90/94) located northeast of the corridor. The Eisenhower Expressway (I-290) is located approximately three (3) miles to the south. Access to and from the corridor to the Eisenhower is more challenging for corridor businesses because the distance is greater and there is not an access ramp at the Eisenhower for Pulaski Road. Access to the Kennedy Expressway is provided via interchanges at Pulaski Road, Belmont Avenue, Diversey Avenue, Fullerton Avenue, Armitage Avenue and North Avenue. The Pulaski interchange is approximately one (1) mile north of the Area and the Belmont interchange is approximately one (1) mile to the east. The Diversey interchange is approximately one and five-tenths (1.5) miles to the east and the Fullerton, Armitage and North Avenues interchanges are approximately two (2) miles east of the corridor.

Roadway Jurisdiction. Several major arterial streets in the Area are under separate governmental jurisdictions. North Avenue and Pulaski Road are under state jurisdiction, although the City is responsible for maintaining these roadways within City limits. Diversey Avenue is under state jurisdiction east of Pulaski Road and under City jurisdiction west of Pulaski Road. Fullerton Avenue is under Cook County jurisdiction in the vicinity of the Area and the City is responsible for maintenance within the City limits. The remaining arterial, collector and local streets are under City control.

Street Classification. Truck routes are located throughout the Area. Designated north/south truck routes are: Kostner Avenue along the western flank of the Area, Pulaski Road which passes through the core of the Area, Central Park Avenue, Kimball Avenue and Kedzie Avenue which are located approximately one quarter (1/4) mile to the east of the Area. East/west truck routes are Belmont Avenue in the northern portion of the Area, Diversey, Fullerton and Armitage Avenues in the core of the Area and North Avenue along the southern flank of the Area.

Arterial streets in the Area generally have one (1) or two (2), two (2) way travel lanes and curbside parking lanes. Fullerton and North Avenues have as many as three (3) traffic lanes at some locations in each direction and provide curbside parking. The majority of arterial streets have peak-hour parking restrictions with southbound restrictions during the 7:00 A.M. to 9:00 A.M. period and northbound restrictions during the 4:00 P.M. to 6:00 P.M. period. Arterial class streets are signalized at intersections with other arterial and collector streets.

North/south collector streets in the Area are: Kimball Avenue, Keeler Avenue between Wrightwood and North Avenues, and Hamlin Avenue north of Armitage Avenue. East/west collector streets are Wrightwood east of Kostner Avenue and Palmer Street east of Kostner Avenue. Remaining Area streets are classified as local streets. Local streets in the Area are generally one-way and do not continue through the former C.M.S.P.& P. railroad right-of-way. Local streets are typically three (3) lanes wide with one (1) traffic lane and curbside parking lanes on both sides of the street.

Viaducts. Viaducts lower than the minimum height of thirteen (13) feet, six (6) inches are considered to be substandard. Low vertical clearance at viaducts can promote circuitous truck routes within the Area, as well as, along routes used to gain access to the regional road network. The Armitage viaduct at the former C.M.S.P.& P. railroad right-of-way is substandard and does not contain the required minimum clearance. Armitage Avenue is a City Department of Transportation Class II designated truck route at this location. Several other substandard viaducts are located along the former C.M.S.P.&P. and Soo Line rights-of-way. In addition, the Pulaski/Belden viaduct is a constraint to truck traffic in the Area. The viaduct is adequate in terms of height. However, the geometric layout of the viaduct and intersection and the lack of signalization are hazardous conditions that create difficult turning movements and dangerous conditions for the large trucks and vehicles that must traverse this portion of the Area.

## Internal Traffic Patterns.

Several large industrial users generate a significant portion of the industrial traffic within the Area. Marshall Field & Company is the largest employer in the Area and has a warehouse complex located northwest of the Pulaski Road/Diversey Avenue intersection. Three (3) types of truck traffic are generated by Marshall Field's activity: inner-city delivery trucks (typically six (6) wheels) used for delivery of furniture; larger tractor/trailer trucks up to fifty-three (53) feet for shipping and receiving merchandise and slave trucks used for switching operations or trailer movement to staging and/or storage areas.

The majority of Marshall Field's truck activity leaving the Area does so via the Kennedy Expressway by way of Diversey Avenue. Pulaski Road also provides access to the Kennedy north of Diversey Avenue, however a smaller percentage of Marshall Field's trucks utilize this route. An even smaller amount of traffic accesses the complex from the south along Pulaski Road.

Inner-city delivery trucks used for furniture delivery (approximately fifteen (15) or twenty (20) trucks per day) access the facility at the Diversey Avenue entrance

west of Pulaski Road. Larger merchandise receiving trucks (approximately twenty-five (25) to fifty (50) trucks per day) enter the facility on the north along George Street. George Street also serves as a portion of the northern boundary of the Area and is flanked on the north by residential uses. Larger merchandise shipping trucks (twenty-five (25) to fifty (50) trucks per day) enter the facility on Barski Lane (a private street) via Pulaski Road. Both shipping and receiving trucks exit the site via Barski Lane and turn north or south on Pulaski Road.

Marshall Field's Pulaski Road facility operates two (2) storage lots in the Area. Storage of shipping trailers is done at the southwest corner of the Karlov Avenue/Diversey Avenue intersection. Receiving trailers are stored on a surface lot along the west side of Kearsarge Avenue at Wellington Avenue. Switching operations (approximately thirty (30) switching operations occur per day for each lot) require trucks to enter and exit the complex from both the Karlov Avenue/Diversey Avenue lot and the Kearsarge Avenue lot via Barski Lane. Switching operations between the main complex and the Kearsarge Avenue lot utilize Pulaski Road, Belmont Avenue and Tripp Avenue to avoid cutting through the residential area north of George Avenue.

Newly Weds Foods also generates a large volume of industrial traffic in the Area. Newly Weds Foods is located in the western portion of the Area along Keeler Avenue between Fullerton and Wrightwood Avenues. The majority of trucks access the Newly Weds complex from the Kennedy Expressway via Fullerton Avenue, Pulaski Road and Wrightwood Avenue. All trucks (approximately thirty (30) trucks per day) enter the Newly Weds facility at the Wrightwood Avenue gate and must be checked-in at the guardhouse at this location. Trucks queue inside the complex and move to shipping and receiving docks along Keeler Avenue and Fullerton Avenue. Newly Weds Foods commonly uses forty-eight (48) foot and fifty-three (53) foot trucks for transportation of goods.

Several institutional facilities also generate internal traffic in the Area. The McAuliffe Elementary School at the southeast corner of Cortland and Springfield Avenues and the new Ames Elementary School site immediately east of the Area at Armitage and Hamlin Avenues generate traffic during morning drop-off and afternoon pick-up periods. Heavy pedestrian, school bus and private vehicle traffic causes significant short-term traffic problems during these weekday periods. Industrial operations near these educational facilities adjust delivery and shipment schedules around these weekday periods.

Parking. As stated previously, most arterial streets have peak-period parking restrictions, which can increase street capacity and improve efficiency. In the northern portion of the Area, Marshall Field's and the smaller industrial uses along Karlov, Parker and Schubert Avenues experience parking shortages.

Marshall Field's provides approximately three hundred (300) off-street parking spaces most of which are located on a surface lot southwest of the Diversey Avenue/Pulaski Road intersection. Overflow parking from Marshall Field's and the smaller industrial uses in the northern portion of the Area utilize on-street parking along Karlov, Schubert, Parker and George Avenues.

Parking in the western portion of the Area is also a concern. Newly Weds Foods provides approximately one hundred seventy-five (175) off-street spaces for its employees. Newly Weds implemented a parking policy that prohibits on-street daytime parking for employees. Newly Weds' focus is on the implementation of this policy to avoid conflict with surrounding residential areas. To the north of Newly Weds Foods, on-street, ninety (90) degree parking is permitted on both sides of Schubert Avenue and Drummond Place. These spaces meet the bulk of the parking needs for industrial uses in this portion of the Area although limited congestion and overflow parking does occur along Kildare Avenue between Wrightwood Avenue and Diversey Avenue. This congestion is mainly caused when the driving lanes on Kildare Avenue become narrow due to parking on both sides of the street.

Other portions of the Area are in need of increased parking for patrons and employees. Pockets of industrial uses along Shakespeare Avenue from Pulaski Road west to the Metra tracks, along Springfield Avenue between Armitage Avenue and Cortland Street, and on Hamlin Avenue between Armitage Avenue south to the Soo Line tracks lack adequate on-site parking for the small number of industrial users in these areas. In addition, parking for the commercial corridors that stretch along North, Grand and Fullerton Avenues is limited. Individual businesses along North, Grand and Fullerton Avenues have narrow street frontage and buildings that cover one hundred percent (100%) of the lot that prevents any on-site parking.

Because overflow parking from industrial and commercial uses spills onto local residential streets that flank industrial and commercial areas, parking is a key issue for the residential neighborhoods adjacent to the Area. Several of the residential neighborhoods that surround the Area have parking permit programs.

## Pedestrian/Bicycle Traffic.

Pedestrian traffic in the area has a major presence. The Pulaski Corridor provides a large number of jobs to the residents in surrounding neighborhoods and other areas of the City that walk to work or that utilize public transportation. Along Diversey, Fullerton, Armitage, North Avenues and Cortland Street there are large numbers of pedestrians. In the southern portion of the

Area, pedestrian activity associated with morning and afternoon school traffic is common.

In addition to pedestrian traffic, bicycle traffic is promoted in the Area. Pulaski Road and Wrightwood Avenue are listed on the Chicago Bicycle Federation regional map and on the "Share the Road" bicycle map provided by the City of Chicago.

## Area Decline.

During the past two (2) decades the Area has experienced the closure of several major industrial and manufacturing facilities and reduction in work force of several Area industrial tenants. Uniroyal, Wells-Gardner Electric, American Decal, Allside Lumber, Fertig-March and Gendex Universal Imaging are all major employers who have closed or reduced their work force in the past two (2) decades. Some of the buildings that once housed these uses are currently vacant or occupied by uses with significantly less labor needs than the previous manufacturing uses. Plant closings and work force reduction have created the need to revitalize several sites that still contain vacated buildings and two (2) prominent sites where abandoned buildings were removed. Additional support to Area industry and business through the provision of adequate and safe parking areas, improved streetscapes, elimination of blighted conditions and promoting expansion of viable Area business and industry will result in benefits for the entire Area that can revitalized unused resources and prompt investment of private sector capital.

There remains a need to eliminate the blighting conditions that exist in the corridor and address the problems that are disincentives to redevelopment. A survey of corridor industries conducted by the Greater North-Pulaski Development Corporation (G.N.P.D.C.) and presented in the Pulaski Industrial Corridor Strategic Development Plan (December 1996) found crime and parking as the two (2) most common problems in the Area. The G.N.P.D.C. survey indicates that forty percent (40%) of Area companies identified parking for employees and businesses as a problem. One-third (1/3) identified crime as a problem. Poor truck access, the need for more space and businesses currently utilizing inadequate space were also mentioned frequently in this survey. Infrastructure improvement, i.e. street improvements and viaduct improvements, were also mentioned. A key problem in the Area is that local resources are not meeting training needs. Seventy percent (70%) of the companies reported that local resources (i.e. schools, training centers and government programs) were not meeting the company training needs.

Obstacles to efficient business operations for existing Area industries include: difficulty with trucks and suppliers servicing the Area due to low viaducts; poor street maintenance; limited street access; awkward traffic arrangements; a need to improve transportation facilities and services; and a need to provide improved training programs.

The City proposes to use tax increment financing, as well as other economic development resources, when available, to address needs in the Area and induce the investment of private capital. The Area, on the whole, has not been subject to growth and development through investment by private enterprise and is not likely to do so without the adoption of this proposed Plan.

The public projects that are anticipated for the Area may include, but are not limited to: land assembly; property rehabilitation; street construction; transportation improvements; utility work; and planned improvements to various existing properties; private developer assistance; site clean-up and preparation; marketing; promotions and other T.I.F. eligible activities.

This Eligibility Study includes the documentation on the qualifications of the Area for establishing a tax increment redevelopment project area. The purpose of the Plan is to provide an instrument that can be used to guide the correction of Area problems that cause the Area to qualify, attract new growth to the Area and stabilize existing development in the Area.

# D. Existing Land-Use And Zoning Characteristics.

Below is a tabulation of land area by land-use category:

# Table One. Tabulation Of Existing Land-Use. (Gross Area)

Land-Use	Land Area Gross Acres	Percent Of Gross Land Area
Industrial (Includes Parking, Loading and Storage)	176	45.9
Commercial	23	5.9

Land-Use	Land Area Gross Acres	Percent Of Gross Land Area
Public, Institutional and Medical Social Service Semi-Public	21	5.4
Undeveloped Land	7	1.9
Public Right-of-Way	150	39.3
Residential	6	1.6
TOTAL:	383	100.0

Presently, the existing land uses itemized in Table One are predominantly industrial in nature, as seventy-five and six-tenths percent (75.6%) of the net area (exclusive of public right-of-way) is industrial. In addition to industry, the Area is home to numerous commercial uses along West Grand Avenue, West North Avenue, North Pulaski Road and West Fullerton Avenue. The portion of the Area along West Grand, West North and West Fullerton Avenues is predominately commercial with some second (2<sup>nd</sup>) floor residential and office uses. Several institutional, recreational, and residential uses are also scattered throughout the Area. The majority of property within the Area is zoned for light to medium industry as evidenced by the zoning that exists in the Area (see Appendix -- Attachment Two, (Sub)Exhibit E, Generalized Existing Zoning Map).

There are no significant multi-tenant retail shopping centers in the Area. The few pockets of residential use existing in the Area are small and isolated from surrounding residential neighborhoods by industrial or commercial land-uses. Approximately one and six-tenths percent (1.6%) of the total gross land area in the Area is residential. Along the flanks of the Area, residential uses are in close proximity to industries and businesses. The boundary separating residential and industrial uses is often a local access road or alley. These situations often create conflicts related to traffic generation and use of on-street parking by Area employees and customers.

Some employee and truck traffic flows through residential areas. This is particularly evident in the northern portion of the Area along West George Street and North Kearsarge Avenues and in the western portion of the Area along North Kildare and North Keeler Avenues. Competition for street space (on-street parking and traffic capacity) interferes with the normal functions of both

industrial and adjacent residential land-uses. The competition for parking and circulation space between mixed land-uses (including areas where vacant buildings and lots are present) has caused a decline in the viability of the corridor to support larger contemporary industrial development and limits the ability of viable corridor industries to expand.

Adequate parking is also a concern in the commercial corridors along North Pulaski Road, West North, West Grand and West Fullerton Avenues. These older commercial corridors along major transportation routes were constructed with little off-street parking for businesses or second (2<sup>nd</sup>) floor residential uses. In addition, nearly all of the commercial development along these corridors backs up to densely populated residential neighborhoods. Parking is limited because of narrow street frontages for individual businesses, dense commercial development and nearby densely populated residential side streets.

These and other conditions have created a poor environment for residents, employees and patrons of area businesses who must park on adjacent streets to access the Area. These conditions also foster property crime to vehicles and inhibit public safety and security for residents, employees and patrons that must walk several blocks to their destination.

Ш.

# Qualification Of The Area.

## A. Illinois Tax Increment Allocation Redevelopment Act.

The Act authorizes Illinois municipalities to redevelop locally designated deteriorated areas through tax increment financing. In order for an area to qualify as a tax increment financing district, it must first be designated as a Blighted Area, or a Conservation Area (or a combination of the two (2)) as defined at 5/11-74.4-3 of the Act:

(a) "'Blighted area' means any improved or vacant area within the boundaries of a redevelopment project area located within the territorial limits of the municipality where, if improved, industrial, commercial and residential buildings or improvements, because of a combination of five (5) or more of the following factors: age; dilapidation; obsolescence; deterioration; illegal use of individual structures; presence of structures below minimum code standards; excessive vacancies; overcrowding of structures and community facilities; lack of ventilation, light or sanitary facilities, inadequate utilities; excessive land coverage, deleterious land-use or layout, depreciation of physical maintenance; or lack of community planning, is detrimental to the public safety, health, morals or welfare, or if vacant, the sound growth of the taxing districts is impaired by, (1) a combination of two (2) or more of the following factors obsolete platting of the vacant land, diversity of ownership of such land; tax and special assessment delinquencies on such land; flooding on all or part of such vacant land; deterioration of structures or site improvements in neighboring areas adjacent to the vacant land, or (2) the area immediately prior to becoming vacant qualified as a blighted improved area, or (3) the area consists of an unused quarry or unused quarries, or (4) the area consists of unused railyards, rail tracks or railroad rights-of-way, or (5) the area, prior to its designation, is subject to chronic flooding which adversely impacts on real property in the area and such flooding is substantially caused by one (1) or more improvements in or in proximity to the area which improvements have been in existence for at least five (5) years, or (6) the area consists of an unused disposal site, containing earth, stone, building debris or similar material, which were removed from construction, demolition, excavation or dredge sites, or (7) the area is not less than fifty (50) nor more than one hundred (100) acres and seventy-five percent (75%) of which is vacant, notwithstanding the fact that such area has been used for commercial agricultural purposes within five (5) years prior to the designation of the redevelopment project area, and which area meets at least one (1) of the factors itemized in provision (1) of this subsection (a), and the area has been designated as a town or village center by ordinance or comprehensive plan adopted pnor to January 1, 1982, and the area has not been developed for that designated purpose.

(b) 'Conservation area' means any improved area within the boundaries of a redevelopment project area located within the territorial limits of the municipality in which fifty percent (50%) or more of the structures in the area have an age of thirty-five (35) years or more. Such an area is not yet a blighted area but because of a combination of three (3) or more of the following factors. dilapidation; obsolescence; deterioration, illegal use of individual structures; presence of structures below minimum code standards; abandonment; excessive vacancies; overcrowding of structures and community facilities; lack of ventilation, light or sanitary facilities, inadequate utilities; excessive land coverage, deleterious land-use or layout; depreciation of physical maintenance, lack of community planning, is detrimental to the public safety, health, morals or welfare and such an area may become a blighted area "

The Act also states at 65 ILCS 5/11-74.4-3(n) that:

"... No redevelopment plan shall be adopted unless a municipality ... finds that the redevelopment project area on the whole has not been subject to growth and development through investment by private enterprise and would not reasonably be anticipated to be developed without the adoption of the redevelopment plan".

Vacant areas may also qualify as blighted. In order for vacant land to qualify as blighted, it must first be found to be vacant. Vacant land as described at 65 1LCS 5/11-74.4-3 (v) is:

". . . any parcel or combination of parcels of real property without industrial, commercial, and residential buildings which has not been used for commercial agricultural purposes within five years prior to the designation of the redevelopment area unless the parcel is included in an industrial park conservation area or the parcel has been subdivided; . . ."

As vacant land, the property may qualify as blighted if the:

"... sound growth of the taxing districts is impaired by (1) a combination of two (2) or more of the following factors: obsolete platting of the vacant land; diversity of ownership of such land; tax and special assessment delinquencies on such vacant land; flooding on all or part of such land; deterioration of structures or site improvements in neighboring areas adjacent to the vacant land, or (2) the area immediately prior to becoming vacant qualified as a blighted improved area, or (3) the area consists of an unused quarry or unused quarries, or (4) the area consists of unused railyards, rail tracks or railroad rights-of-way, or (5) the area, prior to its designation, is subject to chronic flooding which adversely impacts on real property in the area and such flooding is substantially caused by one (1) or more improvements in or in proximity to the area which improvements have been in existence for at least five (5) years, or (6) the area consists of an unused disposal site, containing earth, stone, building debris or similar materials which were removed from construction, demolition, excavation or dredge sites, or (7) the area is not less than fifty (50) nor more than one hundred (100) acres and seventy-five percent (75%) of which is vacant, notwithstanding the fact that such area has been used for commercial agricultural purposes within five (5) years prior to the designation of the redevelopment project area and which area meets at least one (1) of the factors itemized in provision (1) of this subsection (a), and the area has been designated as a town or village center by ordinance or comprehensive plan adopted prior to January 1, 1982, and the area has not been developed for that designated purpose." (65 ILCS 5/11-74.4-3(a)) (1996 State Bar Edition), as amended.

On the basis of these criteria, the Area is considered eligible and would be qualified in two (2) ways. Three (3) parcels referred to as vacant in the Redevelopment Project Area will be qualified as a vacant Blighted Area. The remaining eight hundred eighty (880) parcels in the Redevelopment Project Area will be referred to as the improved portion of the Redevelopment Project Area and will be qualified as an improved Conservation Area within the requirements of the Act as documented below.

#### B. Survey, Analysis And Distribution Of Eligibility Factors.

Exterior surveys of observable conditions were conducted of all of the properties located within the Area. An analysis was made of each of the conservation area eligibility factors contained in the Act to determine their presence in the Area. This survey examined not only the condition and use of buildings but also included conditions of streets, sidewalks, curbs, gutters, lighting, vacant land, underutilized land, parking facilities, landscaping, fences and walls and general maintenance. In addition, an analysis was conducted on existing site coverage, parking and land uses, and their relationship to the surrounding Area.

It was determined that the Area qualifies as a Conservation Area consistent with provisions of the Act that apply to "improved" areas. Approximately seven (7) acres of the three hundred eighty-three (383) acres in the Area are currently vacant. Vacant or undeveloped tracts of land comprise one and nine tenths percent (1.9%) of the land in the Area.

A property-by-property analysis of the one hundred fourteen (114) blocks was conducted to identify the eligibility factors for the Area (see Blighting Factors Matrix, Table Two, contained on the following page and narrative regarding vacant areas contained in this section). Each of the factors relevant to making a finding of eligibility is present as stated in the tabulations.

#### C. Building Evaluation Procedure.

This section identifies how the properties within the Area were evaluated.

During the field survey, all components of and improvements to the subject

properties were examined to determine the presence and extent to which blighting factors existed in the Area. Field investigators by the Consultant's staff included a registered architect and professional planners. They conducted research and inspections of the Area in order to ascertain the existence and prevalence of the various blighting factors described in the Act and Area needs. These inspectors have been trained in T.I.F. survey techniques and have extensive experience in similar undertakings. The Consultant's staff was assisted by information and various studies obtained from: the City; the Greater North/Pulaski Development Corporation and materials from various consultants employed by these entities. Based on these investigations and qualification requirements and the determination of needs and deficiencies in the Area the qualification and the boundary of the Area were determined.

#### D. Investigation And Analysis Of Blighting Factors.

In determining whether or not the proposed Area meets the eligibility requirements of the Act, various methods of research were used in addition to the field surveys. The data includes information assembled from the sources below:

- 1. Contacts with local individuals knowledgeable as to Area conditions and history, age of buildings and site improvements, methods of construction, real estate records and related items, as well as examination of existing studies and information related to the Area. Previous planning studies and reports have been utilized as noted previously in this section. Aerial photographs, sidwell block sheets, et cetera, were also utilized.
- 2. Inspection and research as to the condition of local buildings, streets, utilities, et cetera.
- 3. On-site field inspection of the proposed Area conditions by experienced property inspectors of the Consultant and others as previously noted. Personnel of the Consultant are trained in techniques and procedures of determining conditions of properties, utilities, streets, et cetera, and determination of eligibility of designated areas for tax increment financing.
- 4. Use of accepted definitions and guidelines to determine area eligibility as established by the Illinois Department of Revenue manual in conducting eligibility compliance review for State of Illinois Tax Increment Finance Areas in 1988.

- 5. Adherence to basic findings of need as established by the Illinois General Assembly in establishing tax increment financing which became effective on January 10. 1977. These are:
  - i. There exists in many Illinois municipalities areas that are conservation or blighted areas, within the meaning of the Act.
  - ii. The eradication of blighted areas and the treatment of conservation areas by redevelopment projects are essential to the public interest.
  - iii. These findings are made on the basis that the presence of blight or conditions which lead to blight, is detrimental to the safety, health, welfare and morals of the public.

#### E. Analysis Of Conditions In The Conservation/Improved Area.

In making the determination of eligibility, each and every property or building in the Area is not required to be blighted or otherwise qualify. It is the Area as a whole that must be determined to be eligible.

The report stated below was developed from surveys and research undertaken by the Consultant in November 1998 and details conditions which cause the Area to qualify under the Act, as a Conservation/Improved Area:

#### Age Of Structures -- Definition.

Age is not one (1) of the fourteen (14) blighting factors used to establish a conservation area under the Act. The age of structures is used as a threshold that an area must meet in order to qualify. In order for an Area to qualify as a Conservation Area, the Act requires that "fifty percent (50%) or more of the structures in the area have an age of thirty-five (35) years or more". In a Conservation Area, according to the Act, the determination must be made that the Area is, "not yet a blighted area", but because of the presence of certain factors, "may become a blighted area".

Age presumes the existence of problems or limiting conditions resulting from normal and continuous use of structures and exposure to the elements over a period of many years. As a rule, older buildings typically exhibit more problems than buildings constructed in later years because of longer periods of active usage (wear and tear) and the impact of time, temperature and moisture. Additionally, older buildings tend not to be ideally suited for meeting modern-day space and development standards. These typical

problematic conditions in older buildings can be the initial indicators that the factors used to qualify the Area may be present.

#### Summary Of Findings Regarding Age.

The Area contains a total of five hundred twelve (512) main buildings, of which ninety-one percent (91.0%) or four hundred sixty-six (466) buildings are thirty-five (35) years of age or older as determined by field surveys and local research.

Thus the Area meets the threshold requirement for a Conservation Area in that fifty percent (50%) or more of the structures in the Area exceed thirty-five (35) years of age.

#### 1. Dilapidation -- Definition.

Dilapidation refers to an "advanced" state of disrepair of buildings or improvements, or the lack of necessary repairs, resulting in the building or improvement falling into a state of decay. Dilapidation as a factor is based upon the documented presence and reasonable distribution of buildings and improvements that are in an advanced state of disrepair. At a minimum, dilapidated buildings should be those with critical defects in primary structural components (roof, bearing walls, floor structure and foundation), building systems (heating, ventilation, lighting and plumbing) and secondary structural components in such combination and extent that:

- a. major repair is required; or
- b. the defects are so serious and so extensive that the buildings must be removed.

#### Summary Of Findings Regarding Dilapidation.

Dilapidation was found to a minor extent. Of the five hundred twelve (512) main buildings in the Area, nine (9) buildings, or one and eight-tenths percent (1.8%), were found to exhibit an advanced state of disrepair. The exterior field survey of main buildings in the Area found structures with critical defects in primary structural components such as roofs, bearing walls, floor structure and foundations and in secondary structural components to an extent that major repair or the removal of such buildings is required.

#### 2. Obsolescence -- Definition.

An obsolete building or improvement is one which is becoming obsolete or going out of use -- not entirely disused, but gradually becoming so. Thus, obsolescence is the condition or process of falling into disuse.

Obsolescence, as a factor, is based upon the documented presence and reasonable distribution of buildings and other site improvements evidencing such obsolescence.

#### Examples, which may be cited, include:

- a. Functional Obsolescence: Structures are typically built for specific uses or purposes and their design, location, height and space arrangement are each intended for a specific occupancy at a given time. Buildings are obsolete when they contain characteristics or deficiencies, which limit the use and marketability of such buildings. The characteristics may include loss in value to a property resulting from an inherent deficiency existing from poor design or layout, improper orientation of building on site, et cetera, which detracts from the overall usefulness or desirability of a property. Obsolescence in such buildings is typically difficult and expensive to correct.
- b. Economic Obsolescence: Economic obsolescence is normally a result of adverse conditions that cause some degree of market rejection, and hence, depreciation in market values. Typically, buildings classified as dilapidated and buildings that contain vacant space are characterized by problem conditions, which may not be economically curable, resulting in net rental losses and/or depreciation in market value.
- c. Obsolete Platting: Obsolete platting would include parcels of limited or narrow size and configuration or parcels of irregular size or shape that would be difficult to develop on a planned basis and in a manner compatible with contemporary standards and requirements. Plats that created inadequate right-of-way widths for streets, alleys and other public right-of-ways or which omitted easements for public utilities, should also be considered obsolete.
- d. Obsolete Site Improvements: Site improvements, including sewer and water lines, public utility lines (gas, electric and telephone), roadways, parking areas, parking structures, sidewalks, curbs and

gutters, lighting, et cetera, may also evidence obsolescence in terms of their relationship to contemporary development standards for such improvements. Factors of this obsolescence may include inadequate utility capacities, outdated designs, et cetera.

#### Summary Of Findings Regarding Obsolescence.

Obsolescence is present to a major extent. The field survey of main buildings and parcels in the Area found that certain buildings and parcels exhibit characteristics of obsolescence. Obsolete buildings or site improvements were found in and on eighty-four and two-tenths percent (84.2%) or four hundred thirty-one (431) of the five hundred twelve (512) main buildings in the Area. Obsolete site improvements also exist along streets caused by obsolete construction of streets. Narrow streets or driveways, irregular widths, poor or inadequate turning radii or sight lines and lack of paved surfaces on driveways and service areas exist throughout the Area.

#### Deterioration -- Definition.

Deterioration refers to physical deficiencies or disrepair in buildings or site improvements requiring treatment or repair. While deterioration may be evident in basically sound buildings (i.e., lack of painting, loose or missing materials, or holes and cracks over limited areas), such deterioration can be corrected through normal maintenance. Such deterioration would not be sufficiently advanced to warrant classifying a building as being deteriorated or deteriorating within the purposes of the Act.

Deterioration, which is not easily correctable in the course of normal maintenance, may also be evident in buildings. Such buildings may be classified as deteriorating or in an advanced stage of deterioration, depending upon the degree or extent of defects. This would include buildings with major defects in the secondary building components (i.e., doors, windows, porches, gutters and downspouts, fascia materials, et cetera), and major defects in primary building components (i.e., foundations, frames, roofs, et cetera), respectively.

The conditions of roadways, alleys, curbs, gutters, sidewalks, off-street parking and surface storage areas may also evidence deterioration: surface cracking, crumbling, potholes, depressions, loose paving materials, weeds protruding through the surface, etc.

The field survey documents the location, extent and distribution of deteriorating buildings and other site improvements.

Deterioration is the presence of structural and non-structural defects which are not correctable by normal maintenance efforts, but which require rehabilitation.

Summary Of Findings Regarding Deterioration.

Deterioration was found to a minor extent. Throughout the Area, deteriorating conditions were recorded in twenty and one-tenth percent (20.1%) or one hundred three (103) of the five hundred twelve (512) main buildings. The exterior field survey of main buildings in the Area found structures with major defects in the secondary structural components, including windows, doors, gutters, downspouts, porches, chimneys, fascia materials, parapet walls, et cetera.

Several sections of streets, sidewalks and curbs in the Area also exhibit signs of deterioration. These include:

- -- Kearsarge Avenue and Tripp Avenue need repaving between George Street and Fletcher Street;
- -- Kenosha Avenue needs repaving;
- broken curbs exist along Schubert Avenue, between Pulaski Road and Karlov Avenue and on Karlov Avenue, between Parker Avenue and Schubert Avenue.
- Parker Avenue west of Pulaski Road needs repaving;
- -- sidewalks and curbs along Pulaski Road, between Altgeld Street and Schubert Avenue are broken and severely deteriorated;
- -- Keeler Avenue, between Fullerton Avenue and Wrightwood Avenue needs repaying;
- -- Hamlin Avenue south of Cortland Street is severely deteriorated.
- 4. Illegal Use Of Individual Structures -- Definition.

This factor applies to the use of structures in violation of applicable

national, state or local laws, and not to legal, nonconforming uses. Examples of illegal uses may include, but not be limited to, the following:

- a. illegal home occupations;
- b. conduct of any illegal vice activities such as gambling or drug manufacture;
- c. uses not in conformance with local zoning codes and not previously grandfathered in as legal nonconforming uses;
- d. uses involving manufacture, sale, storage or use of dangerous explosives and firearms.

Summary Of Findings Regarding Illegal Use Of Individual Structures.

Illegal use of individual structures was found to a minor extent. Illegal use of individual structures were recorded in six-tenths percent (0.6%) or three (3) of the five hundred twelve (512) main structures in the Area.

5. Presence Of Structures Below Minimum Code Standards -- Definition.

Structures below minimum code standards include all structures that do not meet the standards of zoning, subdivision, State building laws and regulations. The principal purposes of such codes are to require buildings to be constructed in such a way as to sustain safety of loads expected from various types of occupancy, to be safe for occupancy against fire and similar hazards and/or establish minimum standards essential for safe and sanitary habitation. Structures below minimum code are characterized by defects or deficiencies that presume to threaten health and safety.

Summary Of Findings Regarding Presence Of Structures Below Minimum Code Standards.

Presence of structures below minimum code standards was found to a minor extent. Throughout the Area, structures below minimum code were recorded in two and five-tenths percent (2.5%) or thirteen (13) of the five hundred twelve (512) main buildings. The exterior field survey of main buildings in the Area found structures not in conformance with local zoning codes and structures not safe for occupancy because of fire and similar

hazards.

#### 6. Abandonment -- Definition.

This factor only applies to "conservation area" designation. Abandonment usually refers to the relinquishing of all rights, title, claim and possession with intention of not reclaiming the property or resuming its ownership, possession or enjoyment. However, in some cases a determination of abandonment is appropriate if the occupant walks away without legally relinquishing title. For example, a structure not occupied for twelve (12) months should probably be characterized as abandoned.

#### Summary Of Findings Regarding Abandonment.

Abandonment was found to a minor extent. The field investigation indicates that two (2) buildings, four-tenths percent (0.4%) of the total five hundred twelve (512) main buildings, have been abandoned due to being vacant for more than twelve (12) months. It should be noted that these buildings represent a significant portion of the total vacant floor space in the Area.

#### 7. Excessive Vacancies -- Definition.

Establishing the presence of this factor requires the identification, documentation and mapping of the presence of vacant buildings which are unoccupied or underutilized and which represent an adverse influence on the Area because of the frequency, extent or duration of such vacancies. It includes properties which evidence no apparent effort directed toward occupancy or utilization and partial vacancies.

#### Summary Of Findings Regarding Excessive Vacancies.

Excessive vacancies were found to a minor extent. The field investigation indicates that sixty-seven (67) buildings, thirteen and one-tenth percent (13.1%) of the total five hundred twelve (512) main buildings, have excessive vacancy of floor space. There is in excess of four hundred fifty thousand (450,000) square feet of vacant floor space in the Area. In some instances this vacant floor space has not been utilized for extended time periods.

#### 8. Overcrowding Of Structures And Community Facilities -- Definition.

Overcrowding of structures and community facilities refers to utilization of public or private buildings, facilities or properties beyond their reasonable or legally permitted capacity. Overcrowding is frequently found in buildings and improvements originally designed for a specific use and later converted to accommodate a more intensive use of activities without adequate provision for minimum floor area requirements, privacy, ingress and egress, loading and services, capacity of building systems, et cetera.

Summary Of Findings Regarding Overcrowding Of Structures And Community Facilities.

No evidence of this factor is documented in the Area.

9. Lack Of Ventilation, Light Or Sanitary Facilities -- Definition.

Many older structures fail to provide adequate ventilation, light or sanitary facilities. This is also a characteristic often found in illegal or improper building conversions and in commercial buildings converted to residential usage. Lack of ventilation, light or sanitary facilities is presumed to adversely affect the health and building occupants (i.e., residents, employees or visitors).

Typical requirements for ventilation, light and sanitary facilities include:

- a. adequate mechanical ventilation for air circulation in spaces/rooms without windows (i.e., bathrooms, dust, odor or smoke-producing activity areas);
- adequate natural light and ventilation by means of skylights or windows for interior rooms/spaces, and proper window sizes and amounts by room area to window area ratios;
- c. adequate sanitary facilities (i.e., garbage storage/enclosure, bathroom facilities, hot water and kitchen); and
- d. adequate ingress and egress to and from all rooms and units.

Summary Of Findings Regarding Lack Of Ventilation, Light Or Sanitary Facilities.

Lack of ventilation, light or sanitary facilities were found to a minor extent. The exterior field survey of main buildings in the Area found structures without adequate mechanical ventilation, natural light and proper window area ratios in the Area. Structures exhibiting a lack of ventilation, light or sanitary facilities were recorded in five and seven-tenths percent (5.7%) or twenty-nine (29) of the five hundred twelve (512) main buildings.

#### 10. Inadequate Utilities -- Definition.

Inadequate utilities refers to deficiencies in the capacity or condition of utilities which service a property or area, including, but not limited to, storm drainage, water supply, electrical power, sanitary sewers, gas and electricity.

Summary Of Findings Regarding Inadequate Utilities.

No evidence of this factor is documented in the Area.

#### 11. Excessive Land Coverage -- Definition.

This factor may be documented by showing instances where building coverage is excessive. Excessive coverage refers to the over-intensive use of property and the crowding of buildings and accessory facilities onto a site. Problem conditions include buildings either improperly situated on the parcel or located on parcels of inadequate size and/or shape in relation to present-day standards of development for health and safety; and multiple buildings on a single parcel. The resulting inadequate conditions include such factors as insufficient provision for light and air, increased threat of fire due to close proximity to nearby buildings, lack of adequate or proper access to a public right-of-way, lack of required off-street parking and inadequate provision for loading or service. Excessive land coverage has an adverse or blighting effect on nearby development as problems associated with lack of parking or loading areas impact adjoining properties.

Summary Of Findings Regarding Excessive Land Coverage.

Excessive land coverage is present to a major extent. Structures exhibiting one hundred percent (100%) lot coverage with party or fire walls separating

one (1) structure from the next is a historical fact of high density urban development. This situation is common throughout the Pulaski Corridor.

Numerous commercial and industrial businesses are located in structures that cover one hundred percent (100%) of their respective lots. Other businesses are utilizing one hundred percent (100%) of their lot for business operations. These conditions typically do not allow for off-street loading facilities for shipping operations or do not provide parking for patrons and employees. This has prompted overflow parking and truck traffic associated with normal business operations to utilize surrounding residential areas for parking and access. In some instances cars were illegally parked across sidewalks and on top of curbs along the narrow local streets that flank industrial portions of the Area. In addition, numerous delivery trucks were observed to be blocking alleys and streets while performing normal delivery operations or accessing shipping facilities. In the Area, eighty-seven and seven-tenths percent (87.7%) or four hundred forty-nine (449) of the five hundred twelve (512) structures revealed some evidence of excessive land coverage.

#### 12. Deleterious Land-Use Or Layout -- Definition.

Deleterious land uses include all instances of incompatible land-use relationships, buildings occupied by inappropriate mixed uses or uses which may be considered noxious, offensive or environmentally unsuitable.

#### Summary Of Findings Regarding Deleterious Land-Use Or Layout.

Deleterious land-use or layout was found to a minor extent. In an area such as the Pulaski Corridor where its character has evolved over the years, industrial uses have merged with residential uses. It is not unusual to find small pockets or isolated residential buildings within a predominantly industrial area. Although these areas may be excepted by virtue of age ("grandfather" clauses) as legal non-conforming uses, they are, nonetheless, incompatible land uses inasmuch as the predominant character of the Area is industrial. As noted previously, seventy-five and six-tenths percent (75.6%) of the net acreage of the Area (minus streets and public right-of-way) is used for industrial purposes and five and nine-tenths percent (5.9%) is used for commercial purposes. The Area contains approximately thirty-nine (39) freestanding homes or dwellings, which exist in neighborhoods that, are predominantly nonresidential. In addition, along the commercial corridors of the Area, second floor residential uses are common. The combination of limited on-site parking and high density industrial, commercial and

residential development in close proximity causes conflicts in traffic, parking and environmental conditions that has promoted deleterious use of land in some portions of the Area. Ten and nine-tenths percent (10.9%) or fifty-six (56) of the five hundred twelve (512) structures in the Area were considered to be deleterious uses.

#### 13. Depreciation Of Physical Maintenance -- Definition.

This factor considers the effects of deferred maintenance and the lack of maintenance of buildings, improvements and grounds comprising the Area. Evidence to show the presence of this factor may include, but is not limited to, the following:

- a. Buildings: unpainted or unfinished surfaces; paint peeling; loose or missing materials; sagging or bowing walls, floors, roofs and porches; cracks; broken windows; loose gutters and downspouts; loose or missing shingles; damaged building areas still in disrepair; et cetera. This information may be collected as part of the building condition surveys undertaken to document the existence of dilapidation and deterioration.
- b. Front yards, side yards, back yards and vacant parcels: accumulation of trash and debris; broken sidewalks; lack of vegetation; lack of paving and dust control; potholes; standing water; fences in disrepair; lack of mowing and pruning of vegetation, et cetera.
- c. Public or private utilities.
- d. Streets, alleys and parking areas: potholes; broken or crumbling surfaces; broken curbs and/or gutters; areas of loose or missing materials; standing water, et cetera.

Summary Of Findings Regarding Physical Maintenance.

Depreciation of physical maintenance is present to a major extent. Depreciation of physical maintenance is widespread throughout the Area. A majority of the parcels in the Area exhibit characteristics that show a depreciation of physical maintenance. Of the five hundred twelve (512) main

buildings in the Area, seventy-seven and three-tenths (77.3%) or three hundred ninety-six (396) of the buildings are impacted by a depreciation of physical maintenance, based on the field surveys conducted. These are combined characteristics in building and site improvements.

Yard areas in the Area exhibit signs of depreciation of physical maintenance due to a lack of paving and dust control; lack of mowing, debris storage, abandoned vehicles and pruning of vegetation. Streets and curbs, off-street parking areas and sidewalks throughout the Area exhibit signs of depreciation of physical maintenance due to broken or cracked surfaces and areas of loose or missing materials. Examples include:

- -- overgrown weeds are present along the Metra tracks north of KenWell Playground Park and along the Metra tracks between Wrightwood and Schubert Avenues;
- along Lawndale Avenue south of Cortland Avenue weeds and debris are present;
- debris is stored along the Metra tracks west of Kearsarge Avenue and south of Wrightwood Avenue;
- -- trash, debris and an abandoned vehicle exist along the Metra tracks south of Parker Avenue; and
- -- trash, debris and abandoned vehicles exist in several locations along Grand Avenue.

#### 14. Lack Of Community Planning -- Definition.

This may be counted as a factor if the Area developed prior to or without the benefit or guidance of a community plan. This means that no community plan existed or it was considered inadequate, and/or was virtually ignored during the time of the area's development. Indications of a lack of community planning include:

- 1. Streets in the industrial and commercial areas that are too narrow to accommodate truck movements.
- 2. Street intersections that do not conform to modern traffic engineering standards and practices.

- 3. One-way street systems that exist with little regard for overall systematic traffic planning.
- 4. Street parking existing on streets that are too narrow to accommodate two-way traffic and street parking.
- 5. Viaducts that are lower than minimum height requirements creating truck clearance problems.
- 6. Some larger tracts of land suffer from improper platting that has led to some parcels having awkward configuration and/or unusual dimensions for their use.
- 7. Some properties in the Area do not enjoy good access to public streets.
- 8. Some pockets of residential land-use and residential zoning exist that present incompatible relationships in areas with a heavy industrial environment.
- 9. Numerous commercial/industrial properties exist that are too small to adequately accommodate appropriate off-street parking and loading requirements.

#### Summary Of Findings Regarding Lack Of Community Planning.

Lack of community planning is present to a major extent. The field investigation indicates that eighty-seven and nine-tenths percent (87.9%) or four hundred fifty (450) of the five hundred twelve (512) main buildings in the Area exhibit a lack of community planning. In addition, conditions exist that indicate community planning has been inadequate with respect to public improvements:

-- the Wabansia Avenue, Cortland Street and Palmer Street viaducts do not meet the minimum clearance of thirteen (13) feet, six (6) inches and the Wrightwood Avenue overpass is posted with the minimum thirteen (13), six (6) inches clearance;

- -- none of the viaducts located along the Soo Line tracks between Springfield Avenue and Kedzie Avenue meet the minimum clearance standard of thirteen (13) feet, six (6) inches;
- -- the Pulaski Road/Belden Avenue viaduct is posted with the minimum thirteen (13) feet, six (6) inches clearance and is awkwardly designed and unsignalized; and
- -- overflow employee parking from industrial uses utilize street parking along George Street, Schubert and Kildare Avenues. In addition, in some of these instances where street widths were limited, vehicles were parked across sidewalks and curbs to expand the capacity of the street to allow for traffic flow and parking. This situation has caused deterioration of some of the curbs and sidewalks in these areas.

#### F. Analysis Of Undeveloped Or Vacant Property.

Summary of Findings Regarding Undeveloped or Vacant Property:

Approximately seven (7) acres or one and nine-tenths percent (1.9%) of the three hundred eighty-three (383) acre Area was identified as vacant. Two (2) tracts of land comprise the bulk of the vacant land (six and five-tenths (6.5) acres) in the Area. These two (2) sites are known as the Schwinn site and the Acme Frame/Silite site. Blighted buildings once existed on these two (2) sites and demolition of these structures has occurred. There has been little development interest for these two (2) vacant lots in their present size and configuration. A discussion of the relevant eligibility consideration for these areas is stated below. The vacant parcels are illustrated on the Plan, Appendix -- Attachment Two, (Sub)Exhibit B, Existing Land-Use Assessment Map, and summarized in the discussion below:

The following discussion (paragraphs i. and ii. below) identifies two (2) tracts of land totaling six and five-tenths (6.5) acres of land. These are tracts of land that have been on the market for some time and available for development with little private sector interest:

i. A four (4) acre vacant tract of land exists on the southwest quadrant of Cortland and Lawndale Avenues. This tract has been vacant since 1997 and was formerly occupied by a warehouse owned by the Schwinn Bicycle Company. The building was a multi-storwarehouse constructed of reinforced concrete containing some three hundred

fifty thousand (350,000) square feet. The building had been vacant for more than five (5) years prior to demolition and therefore would have also been considered abandoned. The building had been stripped of all internal systems and equipment and contained numerous broken windows and damaged doors. The building and site were unable to be secured because of the deteriorating conditions of the building and access to the building and site was not controlled. The site exhibited multiple blighting characteristics including excessive vacancy, depreciation of maintenance, deterioration of building and site improvements and dilapidation. In addition, historic plats of the site indicate that the property and building exhibited obsolete platting, obsolete site layout and excessive land coverage factors typical of warehouse construction more than thirty-five (35) years old. Hence, this site qualified as a vacant and blighted improved area immediately before becoming vacant.

ii. The two and five-tenths (2.5) acre tract located at 2600 North Pulaski Road has been vacant since 1995. Immediately prior to being vacant the property was the site of the Acme Frame/Silite building. The Acme building contained approximately one hundred thousand (100,000) square feet and had been vacant for more than five (5) years and therefore would have also been considered abandoned. Prior to demolition the site and building exhibited depreciation of maintenance and deteriorating building and site improvements. In addition, the site exhibited obsolete platting, obsolete site layout and excessive land coverage factors typical of buildings more than thirty-five (35) years old. Hence, the area immediately before becoming vacant qualified as a vacant and blighted improved area.

Both of these sites, immediately prior to becoming vacant, exhibited numerous blighting factors specified in the Act that would qualify these areas as blighted/vacant areas.

G. Conclusion Of Investigation Of Blighting Factors For The Redevelopment Project Area.

The Redevelopment Project Area is impacted by a number of blighting factors. It was determined in the Investigation and Analysis of Blighting Factors in the Area that the improved portion of the Area qualifies as a Conservation Area and

the two (2) large vacant tracts identified as the Schwinn site and Acme Metals site qualify as vacant Blighted Areas. As documented, this is due to conditions found to exist in the "improved" area and in the "vacant" area. The tax increment program and Redevelopment Plan include measures designed to reduce or eliminate the deficiencies which cause the Area to qualify consistent with the strategy of the City of Chicago for revitalizing the twenty-two (22) designated industrial corridors.

The loss of businesses from this Area, mirroring the experience of other large urban centers, further illustrates the trend line and deteriorating conditions of the neighborhood. Closures and abandonment of various industrial plants are further evidence of declining conditions in the Area, lack of private investment and little interest in the Area by the private market.

The City and the State of Illinois have designated sixty-nine percent (69%) of the Area as a State of Illinois Enterprise Zone (Zone Number 5) as a further response to deteriorating conditions in the Area, recognition of the significant needs, and realization that financial incentives are required to attract private investment. The Area, as previously noted, is one of the twenty-two (22) industrial corridors identified by the City as reported in the Pulaski Corridor -- Strategic Development Plan. (See Plan, Appendix -- Attachment Two, (Sub)Exhibit G, Enterprise Zone Map and (Sub)Exhibit D, Strategic Plan Boundary Map (per December 1996 Strategic Plan).

IV.

#### Summary And Conclusion.

The conclusion of PGAV Urban Consulting is that the number, degree and distribution of conservation and building eligibility factors in the Area as documented in this Eligibility Study warrant the designation of the improved portion of the Area as an improved Conservation Area and the vacant portion of the Area as a vacant Blighted Area as set forth in the Act. Specifically:

Below are summary tables highlighting the factors found to exist in the Area which cause it to qualify as a blighted area.

#### A Conservation Area Statutory Factors

	Factor <sup>1</sup>	Existing in Area
	Age <sup>2</sup>	Ninety-one percent (91.0%) of buildings exceed thirty-five (35) years of age.
1	Dilapidation	Minor Extent
2.	Obsolescence	Major Extent
3	Deterioration	Minor Extent
4	Illegal use of individual structures	Minor Extent
5	Presence of structures below minimum code standards	Minor Extent
6	Abandonment	Minor Extent
7	Excessive vacancies	Minor Extent
8	Overcrowding of structures and community facilities	
9	Lack of ventilation, light or sanitary facilities	Minor Extent
10.	Inadequate utilities	

Only three (3) factors are required by the Act for eligibility Twelve (12) factors are present in the Area Four (4) factors were found to exist to a major extent and eight (8) were found to exist to a minor extent

<sup>&</sup>lt;sup>2</sup> Age is not a blighting factor for designation but rather a threshold that must be met before an area can qualify as a Conservation Area

Factor1

Existing in Area

11. Ex	ccessive land coverage	Major Extent
12. De	eleterious land-use or layout	Minor Extent
13. De	epreciation of physical maintenance	Major Extent
14. La	ck of community planning	Major Extent
B. Va	cant/Unimproved Land Statutory Fact	tors.
Fac	tor	Existing In Vacant/ Unimproved Portion Of Area
1. Two	o (2) or more of the following factors:	<del></del>
i.	obsolete platting (Does not Exist);	. <del></del>
.ii.	diversity of ownership (Does not Exist);	
iii.	tax and assessment delinquencies (Does not Exist);	<del></del> ,·
iv.	flooding (Does not Exist);	
	or	

<sup>&</sup>lt;sup>1</sup> Only three (3) factors are required by the Act for eligibility. Twelve (12) factors are present in the Area. Four (4) factors were found to exist to a major extent and eight (8) were found to exist to a minor extent.

	Factor	Existing In Vacant/ Unimproved Portion Of Area
2.	area immediately prior to becoming vacant qualified as a blighted improved area;	yes
	or	
3.	area consists of unused quarry or quarries;	
	or	
4	area consists of unused rail yards, rail tracks or railroad right-of-way;	·
	or	•
5.	area prior to designation is subject to chronic flooding caused by improvements;	<del></del>
	or	
6.	area consists of unused disposal site containing earth, stone, building debris et cetera,	
	or	
7	area is not less than fifty (50) nor more than one hundred (100) acres and seventy-five percent is vacant.	

Although it may be concluded that the mere presence of the stated eligibility factors noted above may be sufficient to make a finding of qualification as a Conservation Area, this evaluation was made on the basis that the factors must be present to an extent that would lead reasonable persons to conclude that public intervention is appropriate or necessary. Secondly, the distribution of Conservation Area eligibility factors throughout the Area must be reasonable so that a basically good area is not arbitrarily found to be a Conservation Area simply because of proximity to an area which exhibits blighting factors.

Additional research indicates that the Area on the whole has not been subject to growth and development as a result of investment by private enterprise and will not be developed without action by the City. These have been previously documented. All properties within the Area will benefit from the T.I.F. program.

The conclusions presented in this Eligibility Study are those of the Consultant. The local governing body should review this Eligibility Study and, if satisfied with the summary of findings contained herein, adopt a resolution making a finding of a Conservation Area and making this Eligibility Study a part of the public record.

The analysis continued herein was based upon data assembled by PGAV Urban Consulting. The study and survey of the Area indicate that requirements necessary for designation as an improved Conservation Area and a vacant Blighted Area are present. Therefore, the Area qualifies in two (2) ways. The vacant portion of the Area qualifies as a Blighted Area and the improved portion of the Area qualifies as a Conservation Area to be designated as a redevelopment project area and eligible for Tax Increment Financing under the Act.

[Table Two referred to in this Pulaski Corridor Tax Increment
Financing Redevelopment Plan and Project Eligibility
Study constitutes Table Two to the Pulaski
Corridor Tax Increment Financing
Redevelopment Plan and Project
and is printed on page
3800 of this
Journal.]

Location Map.
(To Pulaski Corridor Tax Increment Financing Redevelopment Plan And Project)

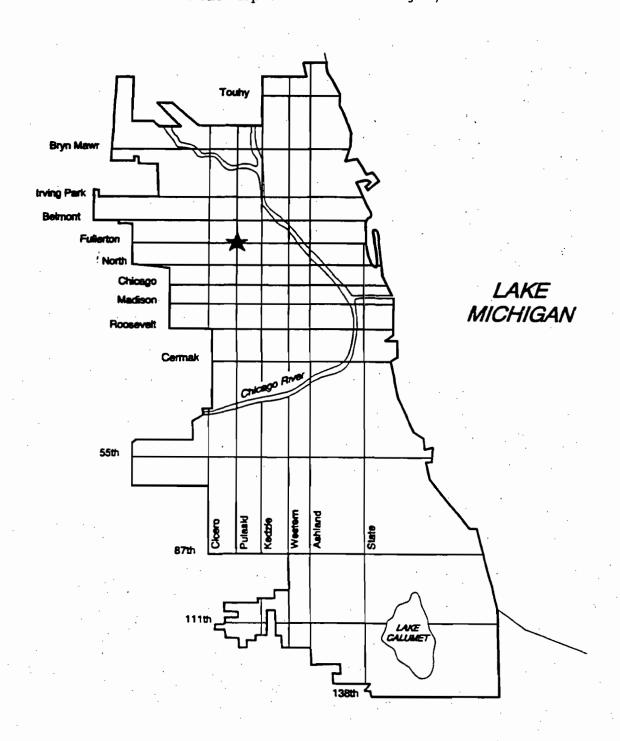
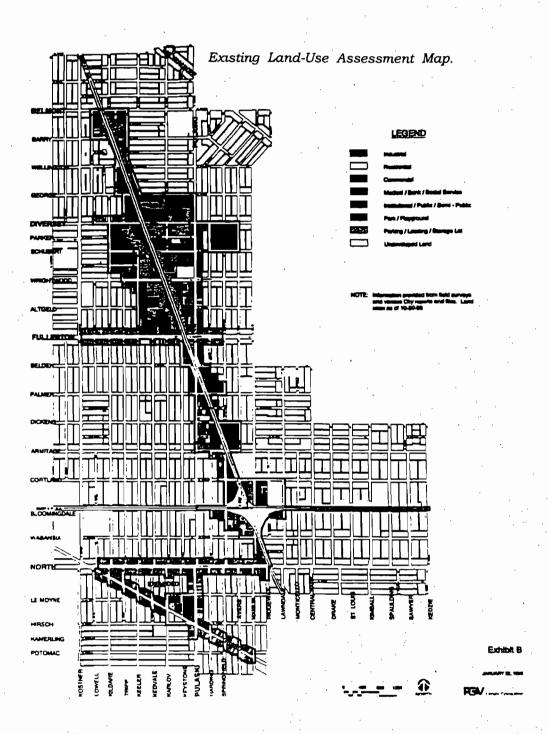


Table Two.
(To Pulaski Corridor Tax Increment Financing Redevelopment Plan And Project)

Conservation Factors Matrix Of Improved Area.

					5 1	أحير يعج									
	Number of Buildings	<u>e</u>	=	20	Ŗ.	E	-	÷	32	=	12	E	105	819	
		Yes	,,	Yen	Yes	, , , , , , , , , , , , , , , , , , ,	Yes	Yen	Yes	Yes	Yee	Yes	.Yes		
		8	=	•	=	-	•	9	ũ	<b>B</b> .	6	12	11		
11	7	2	=	2	7	71	21	45	2.0	11	5	129	8	450	
13	Appereisten of Physical Releasers	,,	-	ي ا	<u>=</u>	-	22	45	13	34	<b>x</b>	Ŧ	99	396	
11	Peterstan Land Use and Lapan	-		<u> </u>	-	-			-	12	1	•	21	918	
	]	61	=	Ξ		. =	13	\$	20	1.	\$1	901	96	449	
•	landequate Unitribes			:		<u> </u>					•			•	
•	Vendedon. Vendedon. Ught or Sentery Facilities		-	,			~	*1	<b>.</b>	-		₹.	. 92	ä	n age of 15 yea
-	ther counding of Structure and Community Facilities							 		·   ·				•	iotes Apr n net a bhighling fortor. Fat an arra la qualify as a conservation arra 50°, as more of the airmitutes in the arra must have an age of 35 years or more
-	tarentire Verner	-	-	-	· =	. <b>-</b>		-	-		-	5	52	11	and an other
•	Abandan	-		i			! <b>-</b>		i i 	. · I			   	•	re of the street
	Presence of Structures Belgie Min Code Structures	-	٠.					ļ. :	-	<b>~•</b> .	-	••	-	13	
- ;	Hegel Her of Individual Separates	٠.	-						. · 			-	-	,	e mustrane
<b>-</b> :	fleteria calisa	2		-	٤	٠.	: -	= .	-	\$	-	11	96	101	adify as a c
*	i bades erec	=	۶,	£.	· <del>=</del> ,	2	: 22	\$	1.2	. 24	- 22	Ξ	69	150	an arra to
- ;	lidageda tea	-	-			: :	i . I		.		-	-		-	ferior Fer
•	Buildings 18 Vent of Age and Older	. *	Ŧ	= .	Ħ	=	=	=	21	32	23	₹	8	ŧ	. blighting
	: 1-4		-	•	-	-	•	٦.	-	•	2	=	=	TOTAL	. Ver : 104

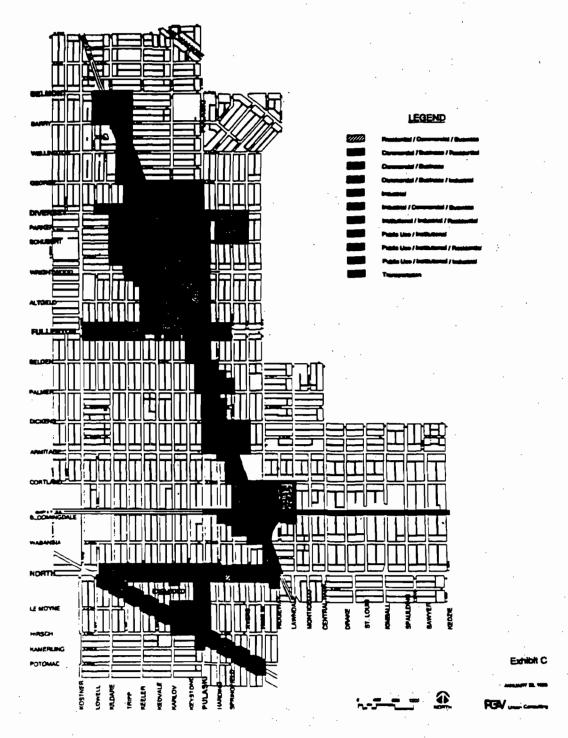
Attachment Two -- (Sub)Exhibit "B". (To Pulaski Corridor Tax Increment Financing Redevelopment Plan And Project)



Attachment Two -- (Sub)Exhibit "C".

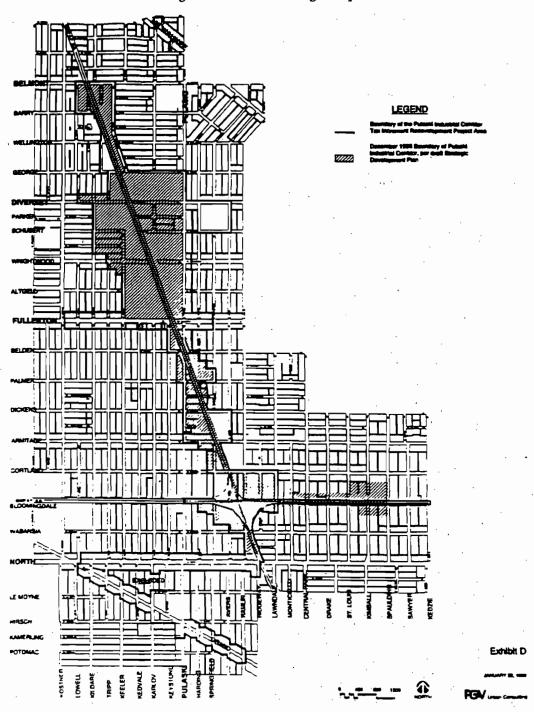
(To Pulaski Corridor Tax Increment Financing Redevelopment Plan And Project)

Generalized Land-Use Plan.



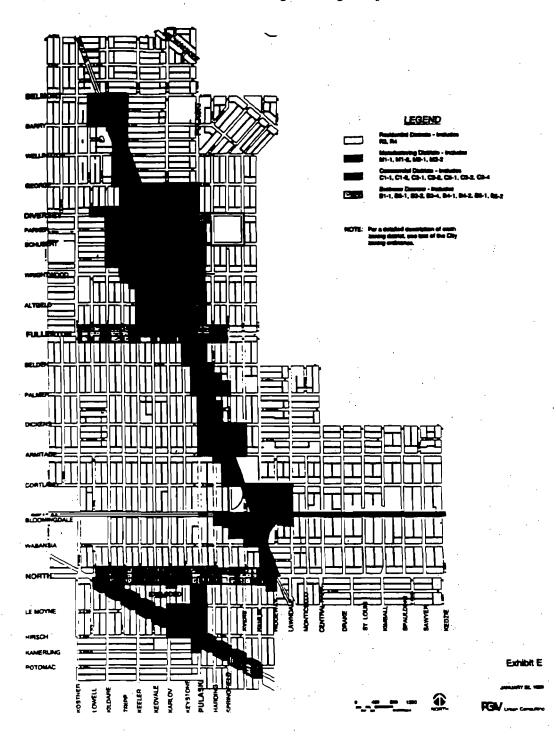
#### Attachment Two – (Sub)Exhibit "D". (To Pulaski Corridor Tax Increment Financing Redevelopment Plan And Project)

Strategic Plan Boundary Map.



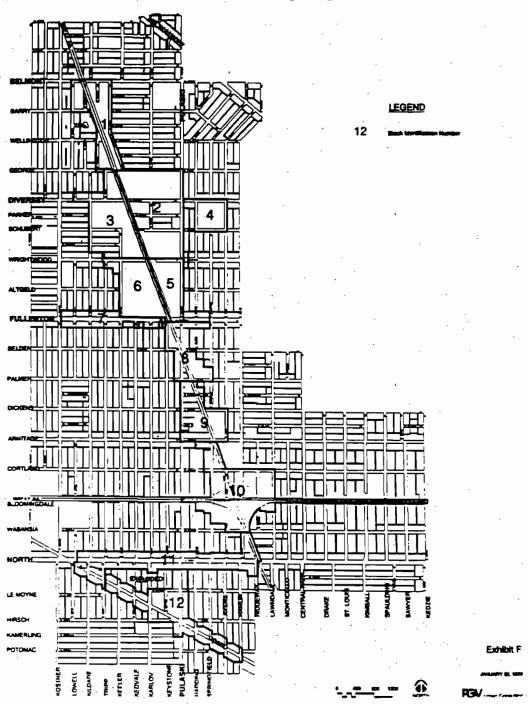
Attachment Two -- (Sub)Exhibit "E". (To Pulaski Corridor Tax Increment Financing Redevelopment Plan And Project)

Generalized Existing Zoning Map.



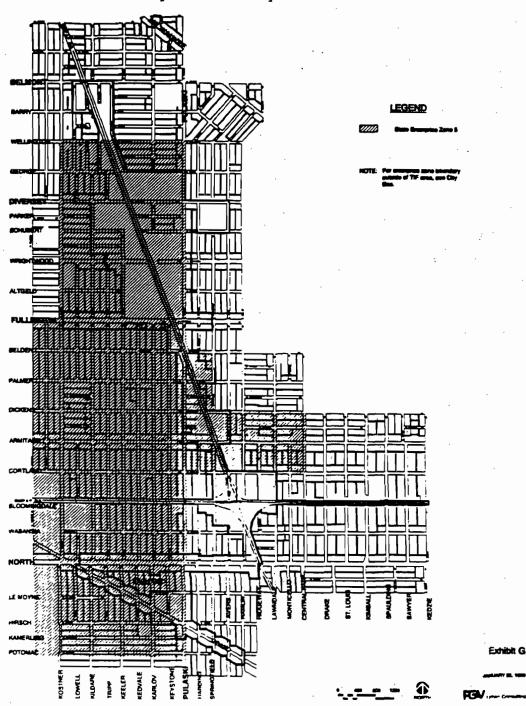
### Attachment Two -- (Sub)Exhibit "F". (To Pulaski Corridor Tax Increment Financing Redevelopment Plan And Project)

Block Number Key Map.



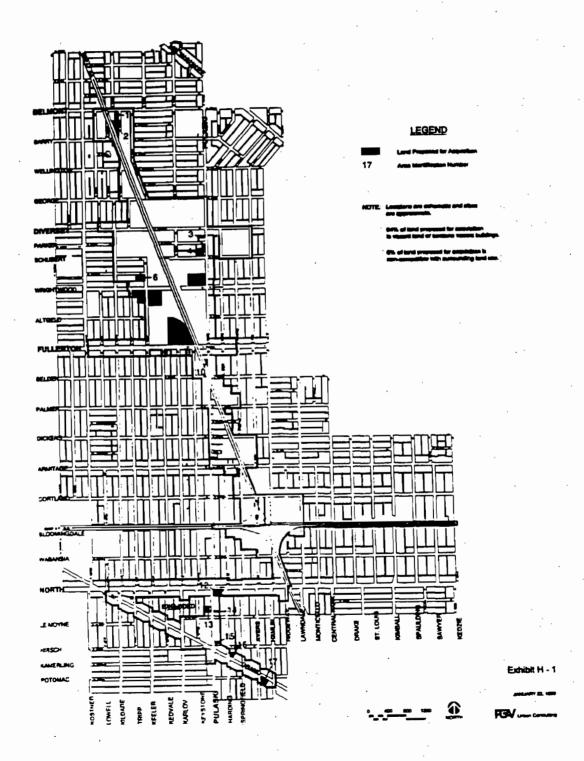
#### Attachment Two -- (Sub)Exhibit "G". (To Pulaski Corridor Tax Increment Financing Redevelopment Plan And Project)

Enterprise Zone Map.



### Attachment Two -- (Sub)Exhibit "H-1" (To Pulaski Corridor Tax Increment Financing Redevelopment Plan And Project)

Land Acquisition Map.



#### Attachment Two -- (Sub)Exhibit "H-2". (To Pulaski Corridor Tax Increment Financing Redevelopment Plan And Project)

Parcels That May Be Acquired By The City.

AREA IDENTIFICATION		
NUMBER	PIN NUMBER	EAV 1997 ACTUAL
1	1327202002	83,440
2	1327202005	12,133
2	1327202007	87,093
3	1327404031	120,291
3	1327404038	189.028
3	1327404039	74,997
4	1327406035	156,188
4	1327406036	116,644
4	1327406039	40,395
· 4	1327406042	12,264
4	1327406043	12,277
5	1327402040	85,687
5 "	1327402041 (TO BE SPLIT)	805,079
6	1327410018	8,056
6	1327410019	8,056
6	1327410020	8,056
6	1327410021	8.056
6	1327410022	8,056
6	1327410023	8,316
6	1327410043	16,119
7	1327414001	508,655
7	1327414016	13.461
7	1327414017	9,380
7 .	1327414018	9,380
7	1327414019	9,331
7	1327414020	11,587
8 .	1327415001	335,102
9	1327415001	1,392,206
10	1334208010	
10	1334208011	24,727 24.042
10		- ·
· -	1334208012	14,243
11	1335301031	89,184
12 ·	1602100001	10,792
. 12	1602100002	162,852
12	1602100003	43,236
12	1602100004	44,729
13	1603210029	5.059
13	1603210030	5,059
13	1603210031	19,963
13	1603210032	101,937
. 14	1602100017	5,583
15	1602108016	7,493
15	1602108017	7,755
16	1602116009	8,391
16	1602116010	61,317
17	1602128001	11,168
17	16021 <b>280</b> 02	16,465
. 17	1602128003	13,615
		4,826,943

# Attachment Four -- 1997 Estimated E.A.V. By Tax Parcel. (To Pulaski Corridor Tax Increment Financing Redevelopment Plan And Project) (Page 1 of 23)

		1997	EXEMPT OR
COUNT	PIN NUMBER	EAV	RAILROAD
1	1326300003	\$26,277	
2	1326300004	133,371	
3	1326300005	157,873	
4	1326300006	31,221	
5	1326300007	69,001	
6	1326300008	206,526	
7.	1326300009	155,346	
8	1326300011	131,511	
9	1 <b>32630002</b> 6	157,461	
10,	1326300027	220,193	
11	1326300028	146,512	
12	1326301001	EXEMPT	EXEMPT
13	1326307001	166,561	
14	1326307008	70,535	
15	1326307023	219,744	
16	1326307029	236,736	
17	1326315001	143,200	
18	1326315002	6,720	
19	1326315007	88,477	
20	1326315008	75,441	
21	1326315009	142,433	
22	1326315010	85,965	
23	1326315013	30,925	
24	1326315014	5,922	
25	1326315015	5,439	
26	1326315016	74,664	
27	1326315017	74,664	
28	1326315018	100,394	
29	1326315019	107,215	<u> </u>
30	1326315033	85,881	
31	1326315034	93,881	
32	1326323001	82,554	
33	1326323002	4,801	
34	1326323003	62,204	
35	1326323004	9,995	
36	1326323005	9,416	
37	1326323006	18,992	<del> </del>
38	1326323007	42,686	

## Attachment Four -- 1997 Estimated E.A.V. By Tax Parcel. (To Pulaski Corridor Tax Increment Financing Redevelopment Plan And Project) (Page 2 of 23)

		<u> </u>	
		1997	EXEMPT OR
COUNT	PIN NUMBER	EAV	RAILROAD
39	1326323008	64,415	
40	1326323009	64,415	
41	1326323010	64,415	
42	1326323011	64,415	
43	1326323012	38,530	
44 ·	1326323013	96,180	
45	1326323014	41,328	
46	1326323015	69,715	
47	1326323030	435,294	
48	1326323031	266,801	
i			
49	1326324030	EXEMPT	EXEMPT
50	1326324031	108,896	
51	1326324032	175,565	
52	1326324033	124,082	
53	1326324034	27,024	
54	1326324035	110,477	
<b>5</b> 5	1327201013	332,272	
56	1327201014	527,963	
57	1327201015	74,419	
	<del>.</del>		·
5B	1327202002	83,440	
59	1327202004	55,182	
60	1327202005	12,133	
61	1327202006	323,816	
62	1327202007	87,093	
63	1327202008	4,652	
	:	.,	
64	1327203003	32,827	
65	1327203004	32,827	<del></del>
<b>6</b> 6	1327203008	57,113	•
67	1327203009	596,135	
68	1327203010	42,587	•
69	1327203011	479,342	
	1327203011	4/3,542	
. 70	1327209041	RR	RR
. 10	1021203041	- NK	- KK
71	1327211002	296,215	
72			EVENDE
73	1327211005	EXEMPT	EXEMPT
	1327211006	64,321	· ·
74	1327211008	6,947	
75	1327211010	53,338	·

## Attachment Four -- 1997 Estimated E.A.V. By Tax Parcel. (To Pulaski Corridor Tax Increment Financing Redevelopment Plan And Project) (Page 3 of 23)

		1997	EXEMPT OR
COUNT	PIN NUMBER	EAV	RAILROAD
76	1327211011	103,457	
77	1327219015	EXEMPT	EXEMPT
78	1327219028	4,205	<u> </u>
79	1327219029	EXEMPT	EXEMPT
80	1327219030	EXEMPT	EXEMPT
<u>81</u>	1327219031	EXEMPT	EXEMPT
82	1327219032	EXEMPT	EXEMPT
83	1327219033	EXEMPT	EXEMPT
84 .	1327225031	16,544	<u> </u>
85	1327225032	11,258	
86	1327225033	11,451	
87	1327225034	11,451	
88	1327225035	11,451	
89	1327225036	10,972	
90	1327225037	11,346	•
91	1327225038	11,327	•
92	1327225039	11,346	
93	1327225040	15,453	
94	1327226032	13,001	
95	1327226035	57,844	
96	1327226036	57,844	
97	1327226037	57,844	
98	1327226038	57,844	1
99	1327226039	60,784	
100	1327226040	222,946	
101	1327228001	109,918	
102	1327228007	1,665,423	•
103	1327228008	558,319	
104	1327228014	4,531,067	
105	1327 <u>22</u> 8015	1,598,180	
106	1327228016	939,162	
107	1327229004	EXEMPT	EXEMPT
108	1327229005	221,195	
109	1327402001	185,235	
110	. 1327402002	220,671	
111	1327402004	266,756	
112	1327402007	281,065	

Attachment Four -- 1997 Estimated E.A.V. By Tax Parcel.
(To Pulaski Corridor Tax Increment Financing
Redevelopment Plan And Project)
(Page 4 of 23)

COUNT	PIN NUMBER	1997 EAV	EXEMPT OR RAILROAD
113	1327402009	RR	RR
114	1327402014	277,316	
115	1327402017	1,142,398	
116	1327402018	946,436	
- 117	1327402022	5,106	
118	1327402024	415,801	
119	1327402025	796,634	
120	1327402026	186,600	
121	1327402027	178,088	
122	1327402030	111,616	
123,	1327402031	793,630	
124	1327402035	21,809	•
125	1327402037	72,944	•
126	1327402038	63,650	
127	1327402039	36,205	
128	1327402040	<b>B5,687</b>	
129	1327402041	805,079	•
130	1327402042	34,797	
131	1327402043	5,114	
132	1327403017	148,147	
133	1327403028	131,672	
134	1327403029	78,697	
135	1327404010	8,800	
136	1327404015	60,264	
137	1327404016	60,264	
138	1327404020	57,399	
139	1327404021	57,399	
140	1327404027	8,200	
141	1327404028	8,200	
142	1327404031	120,291	
143	1327404035	8,815	
144	1327404036	9,092	
145	1327404037	4,801	
146	1327404038	189,028	
147	1327404039	74,997	
148	1327404040		· · · · · · · · · · · · · · · · · · ·
149	1327404042	24,702	· · · · · · · · · · · · · · · · · · ·
150	1327404044	<u> </u>	<u> </u>
.151	1327404045	257,314 257,314	
152	1327404045		<del></del>
152		42,883	<u> </u>
	1327404047	16,467	· · · · · · · · · · · · · · · · · · ·

Attachment Four -- 1997 Estimated E.A.V. By Tax Parcel.
(To Pulaski Corridor Tax Increment Financing
Redevelopment Plan And Project)
(Page 5 of 23)

COUNT	PIN NUMBER	1997 EAV	EXEMPT OR RAILROAD
154	1327404048	127,754	
155	1327404051	17,200	
156	1327404052	8,600	
157	1327405001	390,814	······································
158	1327405002	171,643	
159	1327405004	53,473	
160	1327405005	39,235	
161	1327405006	39,301	
162	1327405007	37,137	
163	1327405008	126,557	
164	1327405009	79,449	
165	1327406004	24,525	<del></del>
166	1327406005	25,810	
167	1327406006	30,931	
168	1327406007	25,524	
169	1327406008	29,045	
170	1327406009	26,732	
171	1327406010	5,624	
172	1327406011	19,780	
173	1327406012	16,671	
174	1327406013	23,103	
175	1327406014	5,624	
176	1327406015	4,089	
177	1327406016	20,977	•
178	1327406017	2,063	
179	1327406018	67,660	
180	1327406019	282,376	
181	1327406020	89,532	
182	1327406021	19,751	
183	1327406022	28,166	
184	1327406023	28,166	
185	1327406024	28,800	
186	1327406025	13,549	
187	1327406026	13,549	
188	1327406027	13,740	
189	1327406028	52,128	
190	1327406035	156,188	
191	1327406036	116,644	
192	1327406037	97,382	
193	1327406039	40,395	· · · · · · · · · · · · · · · · · · ·
194	1327406040	1,229	

### Attachment Four -- 1997 Estimated E.A.V. By Tax Parcel. (To Pulaski Corridor Tax Increment Financing Redevelopment Plan And Project) (Page 6 of 23)

TNUC	PIN NUMBER	1997 EAV	EXEMPT OR RAILROAD
195	1327406041	271,232	
196	1327406042	12,264	
197_	1327406043	12,277	
198	1327408001	350,894	
199	1327408006	EXEMPT	EXEMPT
200	1327408011	227,233	
201	1327408012	337,229	
202	1327408013	113,266	
203	1327410018	8,056	
204	1327410019	8,056	
205	1327410020	8,056	
206	1327410021	8,056	
207	1327410022	8,056	
208	_1327410023	8,316	
209	1327410032	19,355	
210	1327410033	19,355	
211	1327410043	16,119	
212	1327410045	8,149	
213	1327410046	EXEMPT	EXEMPT
214	1327410047	483,116	
215	1327410048	348,025	
216	1327414001	508,655	
217	1327414016	13,461	
218	1327414017	9,380	
219	1327414018	9,380	
220	1327414019	9,331	
221	1327414020	11,587	
222	1327415001	335,102	
223	1327415002	76,120	
224	1327415003	30,626	<del> </del>
225	1327415004	196,104	
226	1327415005	392,628	
227	1327415007	1,571,927	
228	1327415008	8,278	
229	1327415010	30,231	
230	1327415012	13,785	
231	1327415013	RR	RR
232	1327415015	113,731	
233	1327415018	24,646	

### Attachment Four -- 1997 Estimated E.A.V. By Tax Parcel. (To Pulaski Corridor Tax Increment Financing Redevelopment Plan And Project) (Page 7 of 23)

COUNT	PIN NUMBER	1997 EAV	EXEMPT OR RAILROAD
234	1327415019	590,455	
235	1327415021	1,392,206	
236	1327415022	RR	RR
237	1327415026	375,967	
238	1327415027	382,412	
239	1327415034	348,476	
240	1327415038	595,632	
241	1327415039	83,253	
242	1327415040	552,261	<del></del>
243	1327415041	RR	RR
244;	1327415043	107,482	
245	1327415044	737,139	
246	1327415047	172,196	
247	1327415048	22,832	1
248	1327415049	132,482	
249	1 <b>3274150</b> 50	34,460	
250	1327415051	51,232	
251	1327415052	136,795	
252	1 <b>3274150</b> 54	298,854	
253	1327415055	726,928	
254	1327416027	237,329	
255	1327416028	89,390	
256	1327416029	26,038	
257	1327416030	226,490	
258	1327416032	25,130	
259	1327416033	21,373	
260	1327417031	191,766	
261	1327417032	58,162	
262	1327417033	31,971	
263	1327417034	26,973	_
264	1327417035	66,564	
265	1327417036	65,468	
266	1327417037	246,071	
267	1327418027	142,829	<del></del>
268	1327418028	61,192	
269	1327418029	13,747	
270	1327418030	34,713	
271	1327418031	29,427	
272	1327418032	28,950	
273	1327418033	77,244	

Attachment Four -- 1997 Estimated E.A.V. By Tax Parcel.

(To Pulaski Corridor Tax Increment Financing
Redevelopment Plan And Project)

(Page 8 of 23)

COUNT	PIN NUMBER	1997 EAV	EXEMPT OR RAILROAD
274	1327418034	106,850	· · · · · · · · · · · · · · · · · · ·
217			
275	1327419029	144,642	•
276	1327419030	11,871	
277	1327419031	11,871	
278	1327419032	91,264	
279	1327419033	12,032	• • •
280	1327419034	12,032	
281	1327419035	94,655	· .
282,	1327500002	EXEMPT	EXEMPT
283	1327500009	EXEMPT	EXEMPT
284	1327500010	EXEMPT	EXEMPT
285	1327500016	EXEMPT	EXEMPT
<b>28</b> 6	1327500017	EXEMPT	EXEMPT
287	1327500018	EXEMPT	EXEMPT
<b>28</b> 8	1327500019	EXEMPT	EXEMPT
289	1327500020	EXEMPT	EXEMPT
290	1327500021	EXEMPT	EXEMPT
291	1327500022	EXEMPT	EXEMPT
292	1327500023	EXEMPT	EXEMPT
293	1334200001	119,215	
294	1334200002	116,041	·
295	1334200003	115,564	
296	1334200004	56,583	
297	1334200005	60,930	
298	1334200006	38,691	
299	1334200007	72,863	
300	1334201001	155,277	·
301	1334201007	73,935	
302	1334201002	105,051	
303	1334201003	115,005	
304	1334201005	80,100	<u> </u>
305	1334201005	89,830	
306	1334201000	71,644	
307	1334201007	69,128	
301	1334201000	09,120	
308	1334202001	71,444	
309	1334202002	64,886	·
310	1334202003	67,727	
311	1334202004	49,089	

# Attachment Four -- 1997 Estimated E.A.V. By Tax Parcel. (To Pulaski Corridor Tax Increment Financing Redevelopment Plan And Project) (Page 9 of 23)

		1997	EXEMPT OR
COUNT	PIN NUMBER	EAV	RAILROAD
312	1334202005	89,745	
313	1334202006	89,179	
314	1334202007	90,510	
315	1334202008	42,368	
316	1334203002	103,560	<del></del> -
317	1 <b>33420300</b> 3	6,509	
318	1334203004	235,281	
319	1334203040	35,092	
320	1334203041	79,279	<u> </u>
321;	1334203042	24,876	
322	1334203043	55,055	<del>.</del>
323	1334204001	68,973	<del></del> - · · · · · · · · · · · · · · · · ·
324	1334205001	72,882	
325	1334205005	5,909	
326	1334205006	5,909	<del>-</del>
327	1334205039	213,891	
	100-120000	210,001	
328	<b>13342060</b> 01	15,786	
329	1334206002	11,956	
330	1334206003	187,625	•
331	1334206006	70,864	-
332	1334207001	416,311	
<b>33</b> 3	1334207002	87,237	
334	1334208001	28,140	
335	1334208002	37,644	
336	1334208003	49,691	· · · · · · · · · · · · · · · · · · ·
337	1334208004	45,640	
. 338	1334208005	47,847	<del></del>
339	1334208006	8,278	
340	1334208007	7,551	
341	1334208008	42,316	· ·
342	1334208009	41,671	
343	1334208010	24,727	
344	1334208011	24,042	· ·
345	1334208012	14,243	
	*. <u> </u>		
346	1334216021	82,872	
347	1334216022	35,788	

Attachment Four -- 1997 Estimated E.A.V. By Tax Parcel.

(To Pulaski Corridor Tax Increment Financing
Redevelopment Plan And Project)

(Page 10 of 23)

		1997	<b>EXEMPT OR</b>
COUNT	PIN NUMBER	EAV	RAILROAD
348	1334216023	36,609	
349	1334216024	46,857	
350	1334216025	72,974	
351	1334216026	32,223	
352	1334216027	92,583	
353	1334216028	58,325	
354	1334424034	39,078	
355	1334424035	241,390	
356	1334424039	170,204	
357	1334425029	13,710	
358	1334425030	185,772	
359	1334425031	55,562	
360	1334425032	61,024	
361	1334425033	186,772	
362	1334426031	27,338	
363	1334426032	139,891	
364	1334426033	111,042	
365	1334426034	148,515	
366	1334426035	311,068	•
367	1334426036	11,583	
368	1334427033	101,308	
369	1334427034	49,051	
370	1334427035	107,980	
371	1334427036	51,827	
372	1334427037	66,616	1
373	1334427038	41,471	
374	1334427039	76,129	
375	1334427040	EXEMPT	EXEMPT
376	1334427041	127,645	
377	1334428030	66,038	·
378	1334428031	85,230	
379	1334428032	48,114	·
380	1334428033	72,521	<del></del>
381	1334428034	75,951	
382	1334428035	102,352	
383	1334428036	73,716	<del> </del>
384	1334428037	40,453	<u> </u>
385	1334428038	52,094	

## Attachment Four -- 1997 Estimated E.A.V. By Tax Parcel. (To Pulaski Corridor Tax Increment Financing Redevelopment Plan And Project) (Page 11 of 23)

COUNT	PIN NUMBER	1997 EAV	EXEMPT OR RAILROAD
386	1334428039	84,652	
387	1334429027	324,104	
388	1334429028	64,190	
389	1334429029	46,517	
390	1334429030	49,510	
391	1334429031	145,077	
392	1334429032	85,096	
393	1334429033	119,930	
204	1224420020	447 E77	<u> </u>
394, 395	1334430030 1334430031	117,577	· · · · · · · · · · · · · · · · · · ·
		34,915	
396	1334430032	36,183	
397	1334430033	95,465	
398 399	1334430034	72,465	
399	1334430035	967,650	· ·
400	1334500004	EXEMPT	EXEMPT
	100510000	404.405	
401	1335100003	104,125	· · · · ·
402	1335100004	30,828	<del> </del>
403	1335100005	30,828	
404	1335100006	35,861	<del></del>
405	1335100007	156,292	
406	1335100008	41,710	
407	1335100009	41,641	<u> </u>
408	1335100010	42,692	
409	1335100011	67,022	
410	1335100013	44,308	
411	1335100014	54,107	<u> </u>
412	1335100030	215,524	
413	1335100031	149,101	<u> </u>
414	1335100032	185,738	
415	1335101001	81,873	
416	1335101001	149,093	· · · · · · · · · · · · · · · · · · ·
417	1335101002		<del></del>
		78,996	· · · · · · · · · · · · · · · · · · ·
418	1335101004	61,080	
419	1335101005	61,080	<u> </u>
420	1335101006	85,094	
421	1335101007	64,935	· · · · ·
422	1335108001	142,928	<del></del>

Attachment Four -- 1997 Estimated E.A.V. By Tax Parcel.

(To Pulaski Corridor Tax Increment Financing
Redevelopment Plan And Project)

(Page 12 of 23)

COUNT	PIN NUMBER	1997 EAV	EXEMPT OR RAILROAD
423	1335108023	440,542	
424	1335108025	100,712	
425	1335108026	186,222	
426	1335108027	EXEMPT	EXEMPT
427	1335108028	687,300	
428	1335108029	131,046	<u> </u>
429	1335115006	4,689	
430	1335115012	10,044	
431	1335115013	11,468	
432 ;	1335115020	114,966	
433	1335115030	183,518	<u>_</u>
424	4225446004	454.000	<del></del>
434	1335116001	151,998	
435	1335116002	29,519	
436	1335116003	127,135	· · ·
437	1335116004	18,702	<u> </u>
438	1335116005	14,900	
439	1335116006	14,157	
440	1335116007	65,342	
441	<b>133511601</b> 0	144,428	
442	1335116011	24,192	
443	1335116012	13,368	
444	1335116013	11,208	
445	1335116014	11,709	
446	1335116015	4,156	
447	1335116016	15,274	
448	1335116017	11,595	
449	1335116018	4,094	
450	1335116019	18,330	
451	1335116020	3,786	. ,
452	1335116021	11,314	
453	1335116022	6,281	· · ·
454	1335116032	156,702	·
465	4005400004		
455	1335123001	4,079	<u> </u>
456	1335123002	4,079	
457	1335123003	4,079	<u> </u>
458	1335123004	4,079	
459	1335123005	4,079	
460	1335123006	4,079	,
461	1335123007	4,079	
462	1335123008	9,021	

# Attachment Four -- 1997 Estimated E.A.V By Tax Parcel. (To Pulaski Corridor Tax Increment Financing Redevelopment Plan And Project) (Page 13 of 23)

COUNT	PIN NUMBER	1997 EAV	EXEMPT OR RAILROAD
463	1335123009	80,569	
464	1335123010	13,308	
465	1335123011	41,906	
466	1335123013	EXEMPT	EXEMPT
467	1335123023	16,392	
468	1335123024	14,163	
469	1335123030	EXEMPT	EXEMPT
470	1335123031	155,153	
471	1335123032	52,425	
472	1335123034	49,261	
473	1335123035	7,338	
474	1335123036	6,894	
475	1335123037	6,894	
476	1335123038	8,959	
477	1335123039	8,959	
478	1335123040	9,537	
479	1335123041	17,105	<del>.</del>
480	1335123042	17,105	
481	1335123054	11,030	<u> </u>
482	1335123055	147,526	<u> </u>
483	1335123056	21,485	<u> </u>
484	1335123057	30,471	
485	1335123058	38,106	
486	1335123059	160,828	
487	1335123061	67,392	<del></del>
488	1335123062	2,989	<del></del> .
489	1335123063	5,181	
490	1335123064	4,958	
491	1335123065	EXEMPT	EXEMP
492	1335123066	73,327	L'XEIVIII
493	1335123077	2,476	
494	1335123078	1,663	· · ·
495	1335123079	516,024	· · · · · · · · · · · · · · · · · · ·
496	1335123080	194,714	
497	1335123081	72,345	
498	1335123083		
499			
433	1335123084	23,831	
500	1335301001	48,458	
501	1335301002	144,786	<del></del>
502	1335301003	46,812	<del></del>
503	1335301004	24,586	
504	1335301022	103,861	

### Attachment Four -- 1997 Estimated E.A.V. By Tax Parcel. (To Pulaski Corridor Tax Increment Financing Redevelopment Plan And Project) (Page 14 of 23)

	,	1997	EXEMPT OR
COUNT	PIN NUMBER	EAV	RAILROAD
505	1335301023	5,430	
506	1335301024	5,430	
507	1335301025	89,003	•
508	1335301026	89,003	•
509	1335301027	31,067	
510	1335301028	34,342	
511	1335301029	31,067	
512	1335301030	284,581	
513	1335301031	89,184	
514	1335302020	220,984	
515	1335309011	RR	RR
516	1335309013	EXEMPT	EXEMPT
517	1335309017	EXEMPT	EXEMPT
518	1335309018	EXEMPT	EXEMPT
519	1335310003	11,138	· · · · · · · · · · · · · · · · · · ·
520	1335310004	7,687	
521	1335310004	7,687	
522	1335310005	8,570	
523	1335310008	6,311	
524	1335310009	5,763	
525	1335310010	5,763	·
526	1335310011	11,533	
527	1335310012	28,151	
528	1335310014	4,046	
529	1335310015	EXEMPT	EXEMPT
530	1335310016	445,589	EXCIAIL
531	1335310017	875	
532	1335310018	5,755	• •
533	1335310019	6,965	<del></del> _
534	1335310020	EXEMPT	EXEMPT
535	1335311029	10,712	
536	1335311030	6,010	· .
537	1335311031	6,010	
538	1335311032	6,010	
539	1335311033	6,010	
540	1335311034	6,494	<del></del>
541	1335311046	583,519	
542	1335312001	EXEMPT	EXEMPT
		<del></del>	<del></del>

## Attachment Four -- 1997 Estimated E.A.V. By Tax Parcel. (To Pulaski Corridor Tax Increment Financing Redevelopment Plan And Project) (Page 15 of 23)

COUNT	PIN NUMBER	1997 EAV	EXEMPT OR RAILROAD
543	1335316020	RR	RR
543 544	1335316020	158,355	KK
545	1335316021		RR
546	1335316040	187,616	- NN
	1333310040	167,010	
547	1335317001	EXEMPT	EXEMPT
548	1335317012	EXEMPT	EXEMPT
549	1335317013	EXEMPT	EXEMPT
550	1335317014	EXEMPT	EXEMPT
554	4005040004	E. C. 102	
551 552	1335318001	EXEMPT	EXEMPT
552	1335318002	EXEMPT	EXEMPT
553	1335319002	51,397	<del></del>
554	1335319014		RR
555	1335319015	79,778	11(1)
556	1335319039	41,747	·
557	1335319040	EXEMPT	EXEMPT
558	1335319041	EXEMPT	EXEMPT
	1000010041.		- LACIMI 1
559	1335322031	135,396	<del></del>
560	1335322032	128,932	<del> </del>
561	1335322033	65,318	
562	1335322034	3,223	
563	<b>1335322</b> 035	30,908	
564	1335322036	41.886	
565	1335322037	55,652	
566	1335322039	158,77B	
<b>5</b> 67	1335322040	48,262	
568	1335323032	EXEMPT	EXEMPT
569	1335323032	1,801	EXEIVIP I
570	1335323034	48,006	<u> </u>
571	1335323034		·
572	1335323035		
573	1335323035	58,149	
		55,745	
574		66,240	
575	1335323039	97,990	
576	1335323040	15,171	
577	1335323041	81,394	
578	1335323042	EXEMPT	EXEMPT

Attachment Four -- 1997 Estimated E.A.V. By Tax Parcel.
(To Pulaski Corridor Tax Increment Financing
Redevelopment Plan And Project)
(Page 16 of 23)

COUNT	PIN NUMBER	1997 EAV	EXEMPT OR RAILROAD
579	1335324045	433,792	· · · · · · · · · · · · · · · · · · ·
580	1335325037	71,058	
581	1335325038	57,664	
582	1335325039	32,554	
583	1335325040	31,441	
584	1335325043	78,839	
585	1335325044	44,579	
586	1335325045	33,862	
587	1335325046	43,788	
588.	1335325047	99,155	
589	1335325049	51,316	
590	1335326001	3,056	
591	1335326002	RR	RR
592	1335326022	151,341	
593	1335326024	4,592	
594	1335326025	RR	RR
595	1335326041	41,691	
596	1335326071	122,924	
597	1335326072	32,261	
598	1335326073	21,446	
599	1335326074	45,819	· .
600	1335326075	93,359	
		00,000	
601	1335500001	EXEMPT	EXEMPT
602	1335500002	EXEMPT	EXEMPT
603	1335501001	EXEMPT	EXEMPT
604	1602100001	10,792	_
605	1602100002	162,852	
606	1602100003	43,236	
607	1602100004	44,729	
608	1602100005	95,981	
609	1602100006	225,177	
610	1602100007	27,003	
611	1602100008	11,075	
612	1602100009	11,075	
	1602100010	11,075	
י פוס			
613 614	1602100011	56 078	
614 615	1602100011 1602100012	56,078 22,460	· · · · · · · · · · · · · · · · · · ·

# Attachment Four -- 1997 Estimated E.A.V. By Tax Parcel. (To Pulaski Corridor Tax Increment Financing Redevelopment Plan And Project) (Page 17 of 23)

UNT	PIN NUMBER	1997 EAV	EXEMPT OR RAILROAD
617	1602100014	4,723	
618	1602100015	23,051	
619	1602100016	15,294	
620	1602100017	5,583	
621	1602100018	73,176	
622	1602100019	10,085	
623	1602100020	19,758	
624	1602101001	56,172	
625	1602101002	43,253	
626 <sub>.</sub>	1602101003	61,933	
627	1602101004	44,530	
628	1602101005	58,624	
629	1602101006	34,957	
630	1602101007	46,367	
631	1602101008	EXEMPT	EXEMPT
632	1602101009	EXEMPT	EXEMPT
633	1602102001	60,352	· · ·
634	1602102002	50,274	
635	1602102003	24,332	<u> </u>
636	1602102004	145,298	
637	1602102005	88,457	
638	1602102006	5,673	
639	1602102007	34,060	-
640	1602102008	88,644	•
641	1602102009	53,763	,
642	1602103001	74,444	
643	1602103002	23,376	
644	1602103003	140,284	
645	1602103004	31,804	
646	1602103005	125,539	
647	1602103006	57,631	
648	1602103007	71,273	
649	1602104001	24,940	
650	1602104002	64,822	· · · · · ·
651	1602104003	64,822	
652	1602104004	40,399	•
653	1602104005	29,784	
654	1602104006	74,251	
655	1602104007	39,967	· · ·

Attachment Four -- 1997 Estimated E.A.V. By Tax Parcel.

(To Pulaski Corridor Tax Increment Financing
Redevelopment Plan And Project)

(Page 18 of 23)

COUNT	PIN NUMBER	1997 EAV	EXEMPT OR RAILROAD
656	1602104008	76,613	
657	1602104025	42,922	
658	1602104026	35,352	
659	1602104027	35,352	
660	1602104028	29,996	
<b>6</b> 61	1602108001	48,305	
662	1602108002	4,511	
663	1602108003	4,511	
664	1602108004	4,511	
665	1602108005	4,511	
666	1602108006	8,647	
667	1602108007	167,337	
668	1602108008	24,091	
669	1602108009	51,614	
670	1602108010	51,483	
671	1602108011	51,533	
672	1602108012	9,040	
673	1602108013	23,060	
674	1602108014	22,196	
675	16021 <b>0</b> 8015	23,012	. '
676	1602108016	7,493	
677	1602108017	7,7 <b>5</b> 5	
678	1602108018	35,457	<del></del>
679	1602108040	71,090	
6B0	1602108041	49,208	
6B1	1602108042	60,418	
682	1602108043	55,412	
683	1602108044	146,983	
684	1602116009	8,391	·
685	1602116010	61,317	
686	1602116011	33,149	
687	1602116012	12,915	
688	1602116013	44,218	
689	1602116014	21,631	
690	1602116015	18,680	
691	1602116016	7,482	
692	1602116017	4,908	
693	1602117020	108,060	<u> </u>
694	1602117021	79,441	
695	1602117022	39,424	-

# Attachment Four -- 1997 Estimated E.A.V. By Tax Parcel. (To Pulaski Corridor Tax Increment Financing Redevelopment Plan And Project) (Page 19 of 23)

		1997	EXEMPT OR
TNUC	PIN NUMBER	EAV	RAILROAD
<b>69</b> 6	1602117023	37,752	
697	1602117024	30,880	
698	1602117025	52,311	
699	1602118034	42,458	
700	1602118035	4,143	<u> </u>
701	1602118036	78,529	
702	1602118037	10,959	
703	1602118038	10,959	
704	1602118039	EXEMPT	EXEMPT
705	1602123001	84,237	
706	<b>160212300</b> 2	47,330	
707	<b>16021230</b> 03	47,330	
708	1602123004	5,673	
709	<b>16021230</b> 05	10,121	
710	<b>160212300</b> 6	77,902	
711	1602123034	12,068	
712	1602124001	21,637	<u> </u>
713	1602124002	12,080	
714	1602124003	4,278	
715	1602124004	9,865	•
716	<b>16021240</b> 05	18,960	
717	1602124006	3,404	
718	1602124007	24,237	
719	1602124008	18,912	
720	1602124009	30,091	
721	1602124010	44,579	
722	1602127001	46,726	
723	1602127003	39,918	
724	1602127004	39,922	
725	1602127005	21,053	
726	1602127006 .	4,538	÷
727	1602127007	15,536	
728	1602127008	40,924	
729	1602127009	4,538	
730	1602127010	4,453	
731	1602127011	55,134	
732	1602127056	17,408	
733	1602127057	19,843	<del></del>

### Attachment Four -- 1997 Estimated E.A.V. By Tax Parcel. (To Pulaski Corridor Tax Increment Financing Redevelopment Plan And Project) (Page 20 of 23)

COUNT	PIN NUMBER	1997 EAV	EXEMPT OR RAILROAD
734	1602128001	11,168	
735	1602128002	16,465	
736	1602128003	13,615	<del></del>
737	1602128004	43,376	·
738	1602128005	43,376	
739	1602128006	4,530	
740	1602128007	21,831	
741	1602128008	32,405	
742	1602500001	EXEMPT	EXEMPT
743	1603201001	78,304	
744	1603201002	68,372	
745	1603201003	21,837	
746	1603201004	12,657	
747	1603201005	11,346	
748	1603201006	86,283	
749	1603202001	10,261	
750	1603202002	52,321	
751	1603202003	75,605	
752	1603202004	40,191	
753	1603202005	40,191	
754	1603202006	11,241	
755	1603202007	16,4 <b>3</b> 5	
756	1603202008	234,920	
757	1603203003	4,964	<u>.                                    </u>
758	1603203004	10,085	
759	1603203007	132,774	
760	1603203008	38,229	
761	1603203009	178,840	
762	1603203010	6,941	•
763	1603203011	11,374	
764	1603203012	8,061	
765	1603203013	7,987	
766	1603203014	8,458	
767	1603203015	8,127	
768	1603203016	11,374	
769	1603203017	10,893	
770	1603203018	34,195	
771	1603203019	26,459	
772	1603203020	46,990	

## Attachment Four -- 1997 Estimated E.A.V. By Tax Parcel. (To Pulaski Corridor Tax Increment Financing Redevelopment Plan And Project) (Page 21 of 23)

COUNT	PIN NUMBER	1997 EAV	EXEMPT OR RAILROAD
773	1603203022	109,027	
774	1603203023	5,783	·
775	1603203024	18,055	
776	1603204004	233,895	
777	1603204020	156,784	
778	1603205001	71,859	
779	1603205002	115,149	
780	1603205003	127,425	
781	1603205004	37,127	
782	1603205005	45,479	
783	1603205006	88,642	
784	1603205018	25,112	
785	1603205019	8,058	
786	1603205020	8,471	
787	1603205021	8,471	
788	1603205022	8,471	
789	1603205023	8,471	
790	1603205024	26,504	
791	1603205025	3,685	
792	1603205026	25,000	
793	1603205027	9,819	
794	1603206001	61,667	<del></del>
795	1603206002	25,136	<del></del>
796	1603206003	16,626	
<del>79</del> 7	1603206004	32,292	· · · · · · · · · · · · · · · · · · ·
798	1603206005	75,009	
799	1603206006	72,678	
B00	1603206007	50,072	<del></del>
B01	1603206008	48,853	· · · · · · · · · · · · · · · · · · ·
802	1603206032	15,880	· ·
803	1603206033	146,785	
804	1603206040	161,595	
	1003200040		
805	1603207001	90,265	
806	1603207002	39,785	
807	1603207003	29,109	
80B	1603207004	46,936	
809	1603207005	64,237	
B10	1603207006	53,901	· · · · · · ·
B11	1603207007	24,710	· ·

## Attachment Four -- 1997 Estimated E.A.V. By Tax Parcel. (To Pulaski Corridor Tax Increment Financing Redevelopment Plan And Project) (Page 22 of 23)

COUNT	PIN NUMBER	1997 EAV	EXEMPT OR RAILROAD
812	1603207008	48,488	
813	1603207009	50,231	
814	1603207010	87,901	
	1000207010		
815	1603208016	62,677	
816	1603208017	25,050	
817	1603208018	25,712	
818	1603208019	268,189	
819	1603208020	52,150	
820	1603208021	52,369	
821	1603208022	62,028	
<u> </u>			
822	1603209002	104,632	
823	1603209003	68,539	
824	1603209004	76,838	
825	1603209031	153,438	
826	1603209032	354,783	
007	4000040004	00.400	
827	1603210001	83,130	
828	1603210002	43,646	
829	1603210003	64,495	
830	1603210004	84,052	
831	1603210005	85,713	
832 833	1603210006	47,241	•
	1603210007	40,172	<u> </u>
834 835	1603210008	271,795	
836	1603210025	156,008	•
837	1603210026 1603210027	134,650	•
838		7,534	,
839	1603210028	5,750	
840	1603210029 1603210030	5,059 5,059	
841	1603210030	5,059 19,963	
842			
843	1603210032	101,937	
	1603210033	23,277	<u> </u>
844 845	1603210034 1603210035	24,031 4,691	
043	1003210033	4,051	· · · · · · · · · · · · · · · · · · ·
846	1603211001	821,426	
		·	<u> </u>
847	1603212004	199,895	
848	1603212006	371,377	
849	1603212007	103,485	

#### Attachment Four -- 1997 Estimated E.A.V. By Tax Parcel. (To Pulaski Corridor Tax Increment Financing Redevelopment Plan And Project)

(Page 23 of 23)

COUNT         PIN NUMBER         EAV         RAILRO           850         1603212008         42,213           851         1603212009         204,863           852         1603216001         13,095           853         1603216002         202,970           854         1603215003         23,818           855         1603217001         13,489           856         1603217002         9,758           857         1603217003         297,648           858         1603218001         137,959           859         1603218002         45,318           860         1603218003         37,730           861         1603218007         9,842           862         1603218008         9,842           863         1603218009         9,676           864         1603218010         116,406           865         1603218024         166,039           866         1603219001         100,700           867         1603219003         19,361           869         1603219004         17,943           870         1603219005         99,786           871         1603219006         22,073		•	(1 age 20 of 20)	
851         1603212009         204,863           852         1603216001         13,095           853         1603216003         202,970           854         1603216003         23,818           855         1603217001         13,489           856         1603217002         9,758           857         1603217003         297,648           858         1603218001         137,959           859         1603218002         45,318           860         1603218003         37,730           861         1603218007         9,842           862         1603218008         9,842           863         1603218009         9,676           864         1603218009         9,676           865         1603218024         166,039           865         1603218024         166,039           867         1603219001         100,700           867         1603219002         17,990           868         1603219003         19,361           869         1603219004         17,943           870         1603219005         99,786           871         1603219007         26,320           <	COUNT	PIN NUMBER	1997 EAV	EXEMPT OR RAILROAD
852         1603216001         13,095           853         1603216002         202,970           854         1603216003         23,818           855         1603217001         13,489           856         1603217002         9,758           857         1603217003         297,648           858         1603218001         137,959           859         1603218002         45,318           860         1603218003         37,730           861         1603218007         9,842           862         1603218008         9,842           863         1603218009         9,676           864         1603218010         116,406           865         1603218024         166,039           866         1603219001         100,700           867         1603219002         17,990           868         1603219003         19,361           869         1603219004         17,943           870         1603219005         99,786           871         1603219006         22,073           872         1603219007         26,320           873         1603219008         24,813           <	850	1603212008	42,213	
853         1603216003         202,970           854         1603216003         23,818           855         1603217001         13,489           856         1603217003         9,758           857         1603217003         297,648           858         1603218001         137,959           859         1603218002         45,318           860         1603218003         37,730           861         1603218007         9,842           862         1603218008         9,842           863         1603218009         9,676           864         1603218010         116,406           865         1603218024         166,039           866         1603219001         100,700           867         1603219002         17,990           868         1603219003         19,361           869         1603219004         17,943           870         1603219005         99,786           871         1603219007         26,320           873         1603219008         24,813           874         1603219009         26,741           875         1603219010         26,528           <				
853         1603216003         202,970           854         1603216003         23,818           855         1603217001         13,489           856         1603217003         9,758           857         1603217003         297,648           858         1603218001         137,959           859         1603218002         45,318           860         1603218003         37,730           861         1603218007         9,842           862         1603218008         9,842           863         1603218009         9,676           864         1603218010         116,406           865         1603218024         166,039           866         1603219001         100,700           867         1603219002         17,990           868         1603219003         19,361           869         1603219004         17,943           870         1603219005         99,786           871         1603219007         26,320           873         1603219007         26,320           874         1603219009         26,741           875         1603219010         26,528           <				
854         1603216003         23,818           855         1603217001         13,489           856         1603217003         9,758           857         1603217003         297,648           858         1603218001         137,959           859         1603218002         45,318           860         1603218003         37,730           861         1603218007         9,842           862         1603218008         9,842           863         1603218009         9,676           864         1603218010         116,406           865         1603218024         166,039           866         1603219001         100,700           867         1603219002         17,990           868         1603219003         19,361           869         1603219004         17,943           870         1603219005         99,786           871         1603219007         26,320           873         1603219007         26,320           874         1603219009         26,741           875         1603219010         26,528           876         1603219011         23,466 <t< td=""><td>852</td><td>1603216001</td><td>13,095</td><td></td></t<>	852	1603216001	13,095	
855       1603217001       13,489         856       1603217002       9,758         857       1603217003       297,648         858       1603218001       137,959         859       1603218002       45,318         860       1603218003       37,730         861       1603218007       9,842         862       1603218008       9,842         863       1603218009       9,676         864       1603218010       116,406         865       1603218024       166,039         866       1603219001       100,700         867       1603219002       17,990         868       1603219003       19,361         869       1603219004       17,943         870       1603219005       99,786         871       1603219006       22,073         872       1603219007       26,320         873       1603219008       24,813         874       1603219010       26,528         876       1603219011       23,466         877       1603223035       179,266	853	1603216002	202,970	
856       1603217002       9,758         857       1603217003       297,648         858       1603218001       137,959         859       1603218002       45,318         860       1603218003       37,730         861       1603218007       9,842         862       1603218008       9,842         863       1603218009       9,676         864       1603218010       116,406         865       1603218024       166,039         866       1603219001       100,700         867       1603219002       17,990         868       1603219003       19,361         869       1603219004       17,943         870       1603219005       99,786         871       1603219006       22,073         872       1603219007       26,320         873       1603219008       24,813         874       1603219009       26,741         875       1603219010       26,528         876       1603219011       23,466	854	1603216003	23,818	-
856       1603217002       9,758         857       1603217003       297,648         858       1603218001       137,959         859       1603218002       45,318         860       1603218003       37,730         861       1603218007       9,842         862       1603218008       9,842         863       1603218009       9,676         864       1603218010       116,406         865       1603218024       166,039         866       1603219001       100,700         867       1603219002       17,990         868       1603219003       19,361         869       1603219004       17,943         870       1603219005       99,786         871       1603219006       22,073         872       1603219007       26,320         873       1603219008       24,813         874       1603219009       26,741         875       1603219010       26,528         876       1603219011       23,466			· .	
857       1603217003       297,648         858       1603218001       137,959         859       1603218002       45,318         860       1603218003       37,730         861       1603218007       9,842         862       1603218008       9,842         863       1603218009       9,676         864       1603218010       116,406         865       1603218024       166,039         866       1603219001       100,700         867       1603219002       17,990         868       1603219003       19,361         869       1603219004       17,943         870       1603219005       99,786         871       1603219006       22,073         872       1603219007       26,320         873       1603219008       24,813         874       1603219009       26,741         875       1603219010       26,528         876       1603219011       23,466				
858       1603218001       137,959         859       1603218002       45,318         860       1603218003       37,730         861       1603218007       9,842         862       1603218008       9,842         863       1603218009       9,676         864       1603218010       116,406         865       1603218024       166,039         866       1603219001       100,700         867       1603219002       17,990         868       1603219003       19,361         869       1603219004       17,943         870       1603219005       99,786         871       1603219006       22,073         872       1603219007       26,320         873       1603219008       24,813         874       1603219009       26,741         875       1603219010       26,528         876       1603219011       23,466         877       1603223035       179,266				
859       1603218002       45,318         860       1603218003       37,730         861       1603218007       9,842         862       1603218008       9,842         863       1603218009       9,676         864       1603218010       116,406         865       1603218024       166,039         866       1603219001       100,700         867       1603219002       17,990         868       1603219003       19,361         869       1603219004       17,943         870       1603219005       99,786         871       1603219006       22,073         872       1603219007       26,320         873       1603219008       24,813         874       1603219009       26,741         875       1603219010       26,528         876       1603219011       23,466         877       1603223035       179,266	857	1603217003	297,648	
859       1603218002       45,318         860       1603218003       37,730         861       1603218007       9,842         862       1603218008       9,842         863       1603218009       9,676         864       1603218010       116,406         865       1603218024       166,039         866       1603219001       100,700         867       1603219002       17,990         868       1603219003       19,361         869       1603219004       17,943         870       1603219005       99,786         871       1603219006       22,073         872       1603219007       26,320         873       1603219008       24,813         874       1603219009       26,741         875       1603219010       26,528         876       1603219011       23,466         877       1603223035       179,266				
860       1603218003       37,730         861       1603218007       9,842         862       1603218008       9,842         863       1603218009       9,676         864       1603218010       116,406         865       1603218024       166,039         866       1603219001       100,700         867       1603219002       17,990         868       1603219003       19,361         869       1603219004       17,943         870       1603219005       99,786         871       1603219006       22,073         872       1603219007       26,320         873       1603219008       24,813         874       1603219009       26,741         875       1603219010       26,528         876       1603219011       23,466				
861       1603218007       9,842         862       1603218009       9,676         863       1603218010       116,406         864       1603218024       166,039         865       1603219001       100,700         867       1603219002       17,990         868       1603219003       19,361         869       1603219004       17,943         870       1603219005       99,786         871       1603219006       22,073         872       1603219007       26,320         873       1603219008       24,813         874       1603219009       26,741         875       1603219010       26,528         876       1603219011       23,466         877       1603223035       179,266				
862       1603218008       9,842         863       1603218010       9,676         864       1603218010       116,406         865       1603218024       166,039         866       1603219001       100,700         867       1603219002       17,990         868       1603219003       19,361         869       1603219004       17,943         870       1603219005       99,786         871       1603219006       22,073         872       1603219007       26,320         873       1603219008       24,813         874       1603219009       26,741         875       1603219010       26,528         876       1603219011       23,466         877       1603223035       179,266				
863       1603218009       9,676         864       1603218010       116,406         865       1603218024       166,039         866       1603219001       100,700         867       1603219002       17,990         868       1603219003       19,361         869       1603219004       17,943         870       1603219005       99,786         871       1603219006       22,073         872       1603219007       26,320         873       1603219008       24,813         874       1603219009       26,741         875       1603219010       26,528         876       1603219011       23,466         877       1603223035       179,266				
864       1603218010       116,406         865       1603218024       166,039         866       1603219001       100,700         867       1603219002       17,990         868       1603219003       19,361         869       1603219004       17,943         870       1603219005       99,786         871       1603219006       22,073         872       1603219007       26,320         873       1603219008       24,813         874       1603219009       26,741         875       1603219010       26,528         876       1603219011       23,466			•	
865       1603218024       166,039         866       1603219001       100,700         867       1603219002       17,990         868       1603219003       19,361         869       1603219004       17,943         870       1603219005       99,786         871       1603219006       22,073         872       1603219007       26,320         873       1603219008       24,813         874       1603219009       26,741         875       1603219010       26,528         876       1603219011       23,466				
866       1603219001       100,700         867       1603219002       17,990         868       1603219003       19,361         869       1603219004       17,943         870       1603219005       99,786         871       1603219006       22,073         872       1603219007       26,320         873       1603219008       24,813         874       1603219009       26,741         875       1603219010       26,528         876       1603219011       23,466				
867     1603219002     17,990       868     1603219003     19,361       869     1603219004     17,943       870     1603219005     99,786       871     1603219006     22,073       872     1603219007     26,320       873     1603219008     24,813       874     1603219009     26,741       875     1603219010     26,528       876     1603219011     23,466       877     1603223035     179,266	865	1603218024	166,039	_
867     1603219002     17,990       868     1603219003     19,361       869     1603219004     17,943       870     1603219005     99,786       871     1603219006     22,073       872     1603219007     26,320       873     1603219008     24,813       874     1603219009     26,741       875     1603219010     26,528       876     1603219011     23,466       877     1603223035     179,266	066	4602040004	100 700	· -
868       1603219003       19,361         869       1603219004       17,943         870       1603219005       99,786         871       1603219006       22,073         872       1603219007       26,320         873       1603219008       24,813         874       1603219009       26,741         875       1603219010       26,528         876       1603219011       23,466         877       1603223035       179,266				
869       1603219004       17,943         870       1603219005       99,786         871       1603219006       22,073         872       1603219007       26,320         873       1603219008       24,813         874       1603219009       26,741         875       1603219010       26,528         876       1603219011       23,466         877       1603223035       179,266				
870       1603219005       99,786         871       1603219006       22,073         872       1603219007       26,320         873       1603219008       24,813         874       1603219009       26,741         875       1603219010       26,528         876       1603219011       23,466         877       1603223035       179,266				
871     1603219006     22,073       872     1603219007     26,320       873     1603219008     24,813       874     1603219009     26,741       875     1603219010     26,528       876     1603219011     23,466       877     1603223035     179,266				_
872     1603219007     26,320       873     1603219008     24,813       874     1603219009     26,741       875     1603219010     26,528       876     1603219011     23,466       877     1603223035     179,266				
873     1603219008     24,813       874     1603219009     26,741       875     1603219010     26,528       876     1603219011     23,466       877     1603223035     179,266				
874     1603219009     26,741       875     1603219010     26,528       876     1603219011     23,466       877     1603223035     179,266				<u> </u>
875     1603219010     26,528       876     1603219011     23,466       877     1603223035     179,266				
876     1603219011     23,466       877     1603223035     179,266	_			
877 1603223035 179,266				
877 1603223035 179,266	<u>87</u> 6	1603219011	23,466	
878 1603223036 1 <b>79,26</b> 6				•
879 1603223038 170,814				
880 1603223040 143,411				•
881 1603223041 35,850				
882 1603223042 144,550				
883 1603223043 53,983	883	1603223043	53,983	· .

TOTAL

\$81,855,517

Exhibit "B". (To Ordinance)

State of Illinois )
)SS.
County of Cook )

#### Certificate.

I, Raymond Redell, the duly authorized, qualified and Assistant Secretary of the Community Development Commission of the City of Chicago, and the custodian of the records thereof, do hereby certify that I have compared the attached copy of a resolution adopted by the Community Development Commission of the City of Chicago at a Regular Meeting held on the thirteenth (13<sup>th</sup>) day of April, 1999, with the original resolution adopted at said meeting and recorded in the minutes of the Commission, and do hereby certify that said copy is a true, correct and complete transcript of said Resolution.

Dated this thirteenth (13th) day of April, 1999.

(Signed) Raymond Redell
Assistant Secretary

Resolution 99-CDC-55 referred to in this Certificate reads as follows:

Community Development Commission

Of The

City Of Chicago

Resolution 99-CDC-55

Recommending To The City Council Of

The City Of Chicago

For The Proposed Pulaski Corridor

Redevelopment Project Area:

Approval Of

Redevelopment Plan And Project

Designation Of A

Redevelopment Project Area.

And

Adoption Of Tax Increment Allocation Financing.

Whereas, The Community Development Commission (the "Commission") of the City of Chicago (the "City") has heretofore been appointed by the Mayor of the City with the approval of its City Council ("City Council", with the Mayor and the City Council being collectively defined as the "Corporate Authorities") (as codified in Section 2-124 of the City's Municipal Code) pursuant to Section 5/11-74.4(k) of the Illinois Tax Increment Allocation Redevelopment Act, as amended (65 ILCS 5/11-74.4-1, et seq.) (1996 State Bar Edition), as amended (the "Act"); and

Whereas, The Commission is empowered by the Corporate Authorities to exercise certain powers enumerated in Section 5/11-74.4-4(k) of the Act, including the holding of certain public hearings required by the Act; and

Whereas, Staff of the City's Department of Planning and Development ("D.P.D.") has conducted or caused to be conducted certain investigations and studies of the Pulaski Corridor area, the street boundaries of which are described on (Sub)Exhibit A hereto (the "Area"), to determine the eligibility of the Area as a redevelopment project area as defined in the Act (a "Redevelopment Project Area") and for tax increment allocation financing pursuant to the Act ("Tax Increment

Allocation Financing") and previously has presented to the Commission for its review the.

Pulaski Corridor Tax Increment Financing Redevelopment Plan and Project (the "Plan"), and

Whereas, Prior to the adoption by the Corporate Authorities of ordinances approving a redevelopment plan, designating an area as a Redevelopment Project Area or adopting Tax Increment Allocation Financing for an area, it is necessary that the Commission hold a public hearing pursuant to Section 5/11-74.4-5(a) of the Act (the "Hearing"), convene a meeting of a joint review board pursuant to Section 5/11-74.4-5(b) of the Act (the "Board"), set the dates of such Hearing and Board meeting and give notice thereof pursuant to Section 5/11-74.4-6 of the Act, and

Whereas, The Plan was made available for public inspection and review prior to the time of the adoption by the Commission of Resolution 99-CDC-35 on February 9, 1999, fixing the time and place for the Hearing, at City Hall, 121 North LaSalle Street, Chicago, Illinois, in the following offices: City Clerk, Room 107 and Department of Planning and Development, Room 1000

Whereas, Notice of the Hearing by publication was given at least twice, the first publication being March 17, 1999, a date which is no more than thirty (30) nor less than ten (10) days prior to the Hearing, and the second publication being March 24, 1999, both in *Chicago Sun-Times*, being a newspaper of general circulation within the taxing districts having property in the Area, and

Whereas, Notice of the Hearing was given by mail to taxpayers by depositing such notice in the United States mail by certified mail addressed to the persons whose names the general taxes for the last preceding year were paid on each lot, block, tract or parcel of land lying with the Area, on March 17, 1999, being a date not less than ten (10) days prior to the date set for the Hearing Where taxes for the last preceding year were not paid, notice was also mailed to the persons last listed on the tax rolls as the owners of such property within the preceding three (3) years on March 17, 1999, being a date not less than ten (10) days prior to the date set for the Hearing; and

Whereas, Notice of the Hearing was given by mail to the Illinois Department of Commerce and Community Affairs ("D C.C.A.") and members of the Board (including notice of the convening of the Board), by depositing such notice in the United States mail by certified mail addressed to D.C.C.A and all Board members, on February 16, 1999, being a date not less than forty-five (45) days prior to the date set for the Hearing; and

Whereas, Notice of the Hearing and copies of the Plan were sent by mail to taxing districts having taxable property in the Area by depositing such notice and documents in the United States mail by certified mail addressed to all taxing districts having taxable property within the Area, on February 16, 1999, being a date not less than forty-five (45) days prior to the date set for the Hearing; and

Whereas, The Hearing was held on April 13, 1999 at 2 00 P.M. at City Council Chambers, City Hall, 121 North LaSalle Street, Second Floor, Chicago, Illinois, as the official public hearing, and testimony heard from all interested person or representative of any affected taxing district present at the Hearing and wishing to testify, concerning the Commission's recommendation to City Council regarding approval of the Plan, designation of the Area as a Redevelopment Project Area and adoption of Tax Increment Allocation Financing within the Area, and

Whereas, The Board meeting was convened on February 26, 1999 at 10:00 A.M. being a date not more than fourteen (14) days from the date of the mailing of the notice by the City to taxing districts having property in the Area as described below, at Room 1003A, City Hall, 121 North LaSalle Street, Chicago, Illinois, to consider its advisory recommendation regarding approval of the Plan, designation of the Area as a Redevelopment Project Area and adoption of Tax Increment Allocation Financing within the Area, and

Whereas, The Commission has reviewed the Plan, considered testimony from the Hearing, if any, the recommendation of the Board, if any, and such other matters or studies as the Commission shall deem necessary or appropriate in making the findings set forth herein and formulating its decision whether to recommend to City Council approval of the Plan, designation of the Area as a Redevelopment Project Area and adoption of Tax Increment Allocation Financing within the Area, now, therefore,

Be It Resolved by the Community Development Commission of the City of Chicago

- Section 1. The above recitals are incorporated herein and made a part hereof.
- Section 2. The Commission hereby makes the following findings pursuant to Section 5/11-74 4-3(n) of the Act or such other section as is referenced herein
  - a. the Area on the whole has not been subject to growth and development through investment by private enterprise and would not reasonably be expected to be developed without the adoption of the Plan;
    - b. the Plan.

- (i) conforms to the comprehensive plan for the development of the City as a whole, or
- (ii) the Plan either (A) conforms to the strategic economic development or redevelopment plan issued by the City Plan Commission or (B) includes land uses that have been approved by the Chicago Plan Commission,
- c. the Plan meets all of the requirements of a redevelopment plan as defined in the Act and, as set forth in the plan, the estimated date of completion of the projects described therein and retirement of all obligations issued to finance redevelopment project costs is not more than twenty-three (23) years from the date of the adoption of the ordinances approving the designation of the Area as a redevelopment project area, and, as required pursuant to Section 5/11-74 4-7 of the Act, no such obligation shall have a maturity date greater than twenty (20) years;
- d. the Area includes only those contiguous parcels of real property and improvements thereon that are to be substantially benefitted by proposed Plan improvements, as required pursuant to Section 5/11-74 4(a) of the Act, and
  - e as required pursuant to Section 5/11-74 4-3(p) of the Act:
  - (i) the Area is not less, in the aggregate, than one and one-half (1½) acres in size and;
  - (ii) conditions exist in the Area that cause the Area to qualify for designation as a redevelopment project area and a conservation area as defined by the Act.
- Section 3. The Commission recommends that the City Council approve the Plan pursuant to Section 5/11-74 4-4 of the Act
- Section 4. The Commission recommends that the City Council designate the Area as a Redevelopment Project Area pursuant to Section 5/11-74.4-4 of the Act.
- Section 5. The Commission recommends that the City Council adopt Tax Increment Allocation Financing within the Area.
- Section 6. If any provisions of this resolution shall be held to be invalid or unenforceable for any reason, the invalidity or unenforceability of such provision shall not affect any of the remaining provisions of this resolution.

- Section 7. All resolutions, motions or orders in conflict with this resolution are hereby repealed to the extent of such conflict.
  - Section 8 This resolution shall be effective as of the date of its adoption
- Section 9. A certified copy of this resolution shall be transmitted to the City Council

Adopted \_\_April 13\_\_, 1999

[(Sub)Exhibit "A" referred to in this Resolution 99-CDC-55 unavailable at time of printing |

Exhibit "C". (To Ordinance)

Pulaski Corridor Tax Increment Financing District

All that part of Sections 26, 27, 34 and 35 in Township 40 North, Range 13 East of the Third Principal Meridian together with that part of Sections 2 and 3 in Township 39 North, Range 13 East of the Third Principal Meridian bounded and described as follows

beginning at the point of intersection of the west line of Lowell Avenue with the south line of Barry Avenue and running; thence north along said west line of Lowell Avenue to the north line of Belmont Avenue, thence east along said north line of Belmont Avenue to the northerly extension of the east line of Tripp Avenue, thence south along said east line of Tripp Avenue to its intersection with the northeasterly line of Kearsarge Avenue, thence southeasterly along said northeasterly line of Kearsarge Avenue to the north line of George Street; thence east along said north line of George Street to the east line of Pulaski Road, thence south along said east line of Pulaski Road to the north line of Diversey Avenue; thence east along said north line of Diversey Avenue to the northerly extension of the east line of Avers Avenue; thence south along said east line of Avers Avenue to the south line of Schubert Avenue; thence west along said south line of Schubert Avenue to the west line of Harding Avenue; thence north along said west line of Harding Avenue to the north line of Lot 1 in F. S. Kunkel & Co.'s Resubdivision of Lots

28 to 44 of Block 2 in Pennock, a subdivision in the west half of the southwest quarter of Section 26, Township 40 North, Range 13 East of the Third Principal Meridian, said north line of Lot 1 in F. S. Kunkel & Co.'s Resubdivision being also the south line of the alley south of Diversey Avenue; thence west along said north line of Lot 1 in F. S. Kunkel & Co.'s Resubdivision to the west line thereof, said west line of Lot 1 in F. S. Kunkel & Co.'s Resubdivision being also the east line of the alley east of Pulaski Road; thence south along said east line of the alley east of Pulaski Road to the north line of Lot 22 in Block 19 in Pennock, a subdivision in the west half of the southwest quarter of Section 26, Township 40 North, Range 13 East of the Third Principal Meridian, said north line of Lot 22 being also the south line of the alley north of Wrightwood Avenue; thence west along said south line of the alley north of Wrightwood Avenue to the east line of the west 12 feet of Lot 23 in said Block 19 in Pennock; thence south along said east line of the west 12 feet of Lot 23 in said Block 19 in Pennock, and along the southerly extension thereof to the south line of Wrightwood Avenue; thence west along said south line of Wrightwood Avenue to the east line of the west 10 feet of Lot 6 in Block 20 in Pennock, aforesaid; thence south along said east line of the west 10 feet of Lot 6 in Block 20 in Pennock to the south line of said Lot 6, said south line of Lot 6 being also the north line of the alley south of Wrightwood Avenue; thence east along said north line of the alley south of Wrightwood Avenue to the northerly extension of the west line of Lots 28 through 44, inclusive, in said Block 20 in Pennock, said west line of Lots 28 through 44, inclusive, in Block 20 in Pennock being also the east line of the alley east of Pulaski Road; thence south along said east line of the alley east of Pulaski Road to the south line of Lot 17 in Block 39 in Pennock, said south line of Lot 17 in Block 39 in Pennock being also the north line of the alley north of Fullerton Avenue; thence east along said north line of the alley north of Fullerton Avenue to the west line of Springfield Avenue; thence south along said west line of Springfield Avenue to the north line of Lot 1 in Haverkampf & Pop's Resubdivision of Lots 28 to 44 in Block 1 in C. Billings' Subdivision in the west half of the northwest quarter of Section 35, Township 40 North, Range 13 East of the Third Principal Meridian, said north line of Lot 1 in Haverkampf & Pop's Resubdivision being also the south line of the alley south of Fullerton Avenue; thence west along said north line and along said south line of the alley south of Fullerton Avenue to the west line of Lot 1 in Haverkampf & Pop's Resubdivision of Lots 28 to 44 in Block 2 in C. Billings' Subdivision in the west half of the northwest quarter of Section 35, Township 40 North, Range 13 East of the Third Principal Meridian, said west line of Lot 1 in Haverkampf & Pop's Resubdivision being also the east line of the alley east of Pulaski Road; thence south along said east line of the alley east of Pulaski Road to the north line of Belden Avenue.; thence east along said north line of Belden Avenue to the northerly extension of the west line of Lot 12 in Block 3 in C. Billings' Subdivision in the west half of the

northwest quarter of Section 35, Township 40 North, Range 13 East of the Third Principal Meridian; thence south along said northerly extension and the west line of Lot 12 in Block 3 in C. Billings' Subdivision to the south line of said Lot 12, said south line of Lot 12 being also the north line of the alley south of Belden Avenue; thence east along said north line of the alley south of Belden Avenue to the west line of Lot 5 in Ellison's Subdivision in the west half of the northwest quarter of Section 35, Township 40 North, Range 13 East of the Third Principal Meridian, said west line of Lot 5 in Ellison's Subdivision being also the east line of the alley west of Springfield Avenue: thence south along said east line of the alley west of Springfield Avenue to the south line of Lot 5 in Neeros & Knudson's Subdivision in the west half of the northwest quarter of Section 35, Township 40 North, Range 13 East of the Third Principal Meridian; thence east along said south line of Lot 5 in Neeros& Knudson's Subdivision to the centerline of Springfield Avenue; thence south along said centerline of Springfield Avenue to the south line of Palmer Street; thence west along said south line of Palmer Street to the east line of Lot 1 in Block 3 in J. Costello's Subdivision of the northwest quarter of the southwest quarter of the northwest quarter of Section 35, Township 40 North, Range 13 East of the Third Principal Meridian; thence south along said east line of Lot 1 in Block 3 in J. Costello's Subdivision to the south line of said Lot 1, said south line of Lot 1 being also the north line of the alley south of Palmer Street; thence east along said north line of the alley south of Palmer Street to the west line of Lots 8 through 18, inclusive, in said Block 3 in J. Costello's Subdivision, said west line of Lots 8 through 18, inclusive, in said Block 3 in J. Costello's Subdivision being also the east line of the alley west of Springfield Avenue; thence south along said east line of the alley west of Springfield Avenue to the north line of Lot 9 in Erb's Subdivision in the west half of northwest quarter of Section 35, Township 40 North, Range 13 East of the Third Principal Meridian; thence west along said north line of Lot 9 in Erb's Subdivision to the westerly line of said Lot 9; thence southeasterly along said westerly line of said Lot 9 and along the westerly line of Lots 10 through 13, inclusive, to the north line of Dickens Avenue; thence west along said north line of Dickens Avenue to the east line of Avers Avenue; thence south along said east line of Avers Avenue to the south line of Armitage Avenue; thence west along said south line of Armitage Avenue to the northeasterly line of the Chicago, Milwaukee, St. Paul and Pacific Railroad Company right-of-way; thence southeasterly along said northeasterly line of the Chicago, Milwaukee, St. Paul and Pacific Railroad Company right-of-way to the north line of Cortland Street; thence east along said north line of Cortland Street to the east line of Lawndale Avenue; thence south along said east line of Lawndale Avenue to the north line of the Chicago, Milwaukee, St. Paul and Pacific Railroad Company right-of-way; thence east along said north line of the Chicago, Milwaukee, St. Paul and Pacific Railroad Company rightof-way to the centerline of Kedzie Avenue; thence south along said centerline

of Kedzie Avenue to the south line of the Chicago, Milwaukee, St. Paul and Pacific Railroad Company right-of-way; thence west along said south line of the Chicago, Milwaukee, St. Paul and Pacific Railroad Company right-of-way to the east line of Lawndale Avenue; thence south along said east line of Lawndale Avenue to the easterly extension of the south line of Lot 8 in Block 3 in the subdivision of the southeast quarter of the southwest quarter of Section 35, Township 40 North, Range 13 East of the Third Principal Meridian; thence west along said easterly extension and the south line of Lot 8 in Block 3 in the subdivision of the southeast quarter of the southwest quarter and along the westerly extension thereof to the east line of Lot 39 in said subdivision of the southeast quarter of the southwest quarter, said east line of Lot 39 being also the west line of the alley east of Ridgeway Avenue; thence north along said west line of the alley east of Ridgeway Avenue to the north line of aforesaid Lot 39; thence west along said north line of Lot 39 to the east line of Ridgeway Avenue; thence north along said east line of Ridgeway Avenue to the easterly line of the Chicago, Milwaukee, St. Paul and Pacific Railroad Company right-of-way; thence southwesterly southeasterly along said easterly line of the Chicago, Milwaukee, St. Paul and Pacific Railroad Company right-of-way to the south line of North Avenue; thence west along said south line of North Avenue to the east line of Ridgeway Avenue; thence south along said east line of Ridgeway Avenue to the easterly extension of the south line of Lot 16 in Block 5 in Beebe's Subdivision of the east half of the northwest quarter of Section 2, Township 39 North, Range 13 East of the Third Principal Meridian; thence west along said easterly extension and the south line of Lot 16 in Block 5 in Beebe's Subdivision and along the westerly extension thereof to the east line of Lot 41 in said Block 5 in Beebe's Subdivision, said east line of Lot 41 being also the west line of the alley east of Hamlin Avenue; thence north along said west line of the alley east of Hamlin Avenue to the north line of Lot 45 in said Block 3 in Beebe's Subdivision, said north line of Lot 45 being also the south line of the alley south of North Avenue; thence west along said south line of the alley south of North Avenue to the northwesterly line of Lot 47 in Block 1 in Hosmer & Mackey's Subdivision in the west half of the northwest quarter of Section 2, Township 39 North, Range 13 East of the Third Principal Meridian; thence southwest along said northwesterly line of Lot 47 in Block 1 in Hosmer & Mackey's Subdivision to the west line of said Lot 47, said west line of Lot 47 being also the east line of the alley east of Pulaski Road; thence south along said east line of the alley east of Pulaski Road to the southwesterly line of Lot 38 in Block 2 in said Hosmer & Mackey's Subdivision, said southwesterly line of Lot 38 being also the northwesterly line of the alley northwest of Grand Avenue; thence southeasterly along said northwesterly line of the alley northwest of Grand Avenue and along the southeasterly extension thereof to the east line of Harding Avenue; thence south along said east line of Harding Avenue to the south line of Lot 4 in Block 3 in said Hosmer & Mackey's Subdivision, thence east along said south line of Lot 4 in Block 3 in Hosmer & Mackey's Subdivision and along the easterly extension thereof to the southwesterly line of Lot 17 in said Block 3 in Hosmer & Mackey's Subdivision, thence southeasterly along said southwesterly line of Lot 17 in said Block 3 in Hosmer & Mackey's Subdivision and along the southeasterly extension thereof to the east line of Springfield Avenue; thence south along said east line of Springfield Avenue to the south line of Lot 11 in Block 8 in said Hosmer & Mackey's Subdivision. thence east along said south line of Lot 11 in Block 8 in said Hosmer & Mackey's Subdivision and along the easterly extension thereof to the west line of Lot 24 in said Block 8 in Hosmer & Mackey's Subdivision, thence south along said west line of Lot 24 in said Block 8 in Hosmer & Mackey's Subdivision to the southwesterly line thereof; thence southeasterly along said southwesterly line of Lot 24 in said Block 8 in Hosmer & Mackey's Subdivision and along the southeasterly extension thereof to the east line of Avers Avenue; thence south along said east line of Avers Avenue to the south line of Lot 19 in Block 9 in said Hosmer & Mackey's Subdivision; thence east along said south line of Lot 19 in Block 9 in Hosmer & Mackey's Subdivision and along the easterly extension thereof to the southwesterly line of Lot 32 in said Block 9 in Hosmer & Mackey's Subdivision, thence southeasterly along said southwesterly line of Lot 32 in said Block 9 in Hosmer & Mackey's Subdivision and along the southeasterly extension thereof to the east line of Hamlin Avenue; thence south along said east line of Hamlin Avenue to the easterly extension of the north line of Lot 12 in Block 6 in Thomas J. Diven's Subdivision in the west half of the northwest quarter of Section 2, Township 39 North, Range 13 East of the Third Principal Meridian, thence west along said easterly extension and the north line of Lot 12 in Block 6 in Thomas J. Diven's Subdivision and along the westerly extension thereof to the east line of Lot 43 in said Block 6 in Thomas J. Diven's Subdivision, thence north along said east line of Lot 43 in said Block 6 in Thomas J. Diven's Subdivision to the northeasterly line thereof; thence northwesterly along said northeasterly line of Lot 43 and along the northeasterly line of Lot 44 in said Block 6 in Thomas J. Diven's Subdivision and along the northwesterly extension thereof to the west line of Avers Avenue, thence north along said west line of Avers Avenue to the north line of Lot 12 in Block 5 in said Thomas J Diven's Subdivision; thence west along said north line of Lot 12 in Block 5 in Thomas J. Diven's Subdivision and along the westerly extension thereof to the east line of Lot 57 in said Block 5 in Thomas J. Diven's Subdivision; thence north along said east line of Lot 57 in said Block 5 in Thomas J. Diven's Subdivision to the northeasterly line thereof; thence northwesterly along said northeasterly line of Lot 57 in said Block 5 in Thomas J. Diven's Subdivision and along the northeasterly line of Lot 58 in said Block 5 and along the northwesterly extension thereof to the west line of Springfield Avenue; thence north along said west line of Springfield Avenue

to the north line of Lot 4 in the resubdivision of Lots 12 to 16 in Block 1 in Thomas J Diven's Subdivision; thence west along said north line of Lot 4 in the resubdivision of Lots 12 to 16 in Block 1 in Thomas J Diven's Subdivision and along the westerly extension thereof to the east line of Lot 21 in Block 1 in Thomas J. Diven's Subdivision; thence north along said east line of Lot 21 in Block 1 in Thomas J. Diven's Subdivision to the northeasterly line of Lot 22; thence northwesterly along said northeasterly line of Lot 22 in Block 1 in Thomas J. Diven's Subdivision and along the northeasterly line of Lot 23 in said Block 1 and along the northwesterly extension thereof to the west line of Harding Avenue; thence north along said west line of Harding Avenue to the north line of Lot 1 in the resubdivision of Lots 12 to 15 in Block 2 in Thomas J. Diven's Subdivision; thence west along said north line of Lot 1 in the resubdivision of Lots 12 to 15 in Block 2 in Thomas J. Diven's Subdivision and along the westerly extension thereof to the east line of Lot 35 in Block 2 in Thomas J. Diven's Subdivision; thence north along said east line of Lot 35 in Block 2 in Thomas J. Diven's Subdivision to the northeasterly line of Lot 36, thence northwesterly along said northeasterly line of Lot 36 in Block 2 in Thomas J Diven's Subdivision and along the northeasterly line of Lot 37 in said Block 2 to the east line of Pulaski Road; thence south along said east line of Pulaski Road to the easterly extension of the south line of Kamerling Avenue; thence west along said easterly extension and the south line of Kamerling Avenue to the southerly extension of the east line of Lot 46 in Block 1 in Demarest & Kamerling's Grand Avenue Subdivision in the east half of the northeast quarter of Section 3, Township 39 North, Range 13 East of the Third Principal Meridian, said east line of Lot 46 in Block 1 in Demarest & Kamerling's Grand Avenue Subdivision being also the west line of the alley west of Pulaski Road; thence north along said southerly extension and the west line of the alley west of Pulaski Road to the south line of Hirsch Street; thence west along said south line of Hirsch Street to the west line of Karlov Avenue; thence north along said west line of Karlov Avenue to the north line of Lot 365 in Davenport's Subdivision a subdivision in the northeast quarter of Section 3, Township 39 North, Range 13, East of the Third Principal Meridian, said north line of Lot 365 being also the south line of the alley south of Grand Avenue; thence west along said south line of the alley south of Grand Avenue to the east line of Lots 351 and 352 in Davenport's Subdivision, said east line of said Lots 351 and 352 being also the west line of the alley west of Karlov Avenue; thence north along said west line of the alley west of Karlov Avenue to the northeasterly line of Lot 351 in Davenport's Subdivision, said northeasterly line of Lot 351 being also the southwesterly line of the alley south of Grand Avenue; thence northwesterly along said southwesterly line of the alley south of Grand Avenue and along the northwesterly extension thereof to the west line of Kedvale Avenue, thence north along said west line of Kedvale Avenue to the north line of Lot 349 in Davenport's Subdivision, said north line of Lot 349 being also the south line of the alley south of Grand Avenue, thence west along said south line of the alley south of Grand Avenue to its intersection with the east line of Lot 319 in Davenport's Subdivision, said east line of Lot 319 being also the west line of the alley east of Keeler Avenue, thence north along said west line of the alley east of Keeler Avenue to the northeasterly line of Lot 319 in Davenport's Subdivision, said northeasterly line of Lot 319 being also the southwesterly line of the alley south of Grand Avenue, thence northwesterly along the southwesterly line of the alley south of Grand Avenue and along the northwesterly extension thereof to the west line of Keeler Avenue, thence north along said west line of Keeler Avenue to the north line of Lot 317 in Davenport's Subdivision, said north line of Lot 317 being also the south line of the alley south of Grand Avenue; thence west along said south line of the alley south of Grand Avenue to its intersection with the east line of Lot 272 in Davenport's Subdivision, said east line of Lot 272 being also the west line of the alley east of Tripp Avenue, thence north along said west line of the alley east of Tripp Avenue to the northeasterly line of Lot 271 in Davenport's Subdivision, said northeasterly line of Lot 271 being also the southwesterly line of the alley south of Grand Avenue, thence northwesterly along said southwesterly line of the alley south of Grand Avenue to the west line of Tripp Avenue, thence north along said west line of Tripp Avenue to the north line of Lot 269 in Davenport's Subdivision, said north line of Lot 269 being also the south line of the alley south of Grand Avenue; thence west along said south line of the alley south of Grand Avenue to its intersection with the northeasterly line of Lot 213 in Davenport's Subdivision, said northeasterly line of Lot 213 being also the southwesterly line of the alley south of Grand Avenue, thence northwesterly along said southwesterly line of the alley south of Grand Avenue to the west line of Kildare Avenue, thence north along said west line of Kildare Avenue to the north line of Lot 20 in William H Hintze's Subdivision, a subdivision in the west half of the northeast quarter of Section 3, Township 39 North, Range 13, East of the Third Principal Meridian, said north line of Lot 20 being also the south line of the alley south of Grand Avenue, thence west along said south line of the alley south of Grand Avenue to its intersection with the east line of Lot 50 in William H Hintze's Subdivision, said east line of Lot 50 being also the west line of the alley west of Kildare Avenue; thence north along said west line of the alley west of Kildare Avenue to the northeasterly line of Lot 51 in William H Hintze's Subdivision, said northeasterly line of Lot 51 being also the southwesterly line of the alley south of Grand Avenue; thence northwesterly along said southwesterly line of the alley south of Grand Avenue to the east line of Kolin Avenue: thence north along said east line of Kolin Avenue to the westerly extension of the north line of North Avenue, thence east along said westerly extension of the north line of North Avenue to the southerly extension of the east line of Lowell Avenue; thence north along said southerly extension and

the east line of Lowell Avenue to the south line of Lot 17 in Block 31 of Garfield's Subdivision, a subdivision of the southeast quarter of Section 34, Township 40 North, Range 13, East of the Third Principal Meridian, said south line of Lot 17 being also the north line of the alley north of North Avenue; thence east along said north line of the alley north of North Avenue to the east line of Pulaski Road; thence south along said east line of Pulaski Road to the centerline of the vacated alley north of North Avenue; thence east along said centerline of the vacated alley north of North Avenue to the east line of said vacated alley north of North Avenue; thence north along said east line of the vacated alley north of North Avenue to the north line of the alley north of North Avenue; thence east along said north line of the alley north of North Avenue to the east line of Harding Avenue; thence south along said east line of Harding Avenue to the south line of Lot 19 in Strobridge's Resubdivision of Lots 1, 4, 5 and 8 in Block 3 and Lots 2 and 3 in Block 4 of Hagen & Brown's Addition to the City of Chicago, a subdivision in the southwest quarter of Section 35, Township 40 North, Range 13, East of the Third Principal Meridian; thence east along said south line of Lot 19 to its intersection with the west line of Springfield Avenue; thence north along said west line of Springfield Avenue to its intersection with the south line of Lot 16 in Leo Fox's Subdivision of Lots 7 and 10 of Block 4 of Hagen & Brown's Addition to the City of Chicago, said south line of Lot 16 being also the north line of the alley north of North Avenue; thence east along said north line of the alley north of North Avenue to the west line of Hamlin Avenue; thence north along said west line of Hamlin Avenue to the south line of Wabansia Avenue; thence west along said south line of Wabansia Avenue to the west line of Avers Avenue; thence north along said west line of Avers Avenue to the south line of Lot 7 in Hagen & Brown's Addition to the City of Chicago; thence west along said south line of Lot 7 to its intersection with the west line of Springfield Avenue; thence north along said west line of Springfield Avenue to the north line of Lot 1 of Geo. E. Dorr's Resubdivision of Lots 5, 6 and 8 of Block 2 of Hagen & Brown's Addition to the City of Chicago; thence west along said north line of Lot 1 to its intersection with the east line of Lot 11 in the resubdivision of Lots 1 and 4 of Block 2 of Hagen & Brown's Addition to the City of Chicago, said east line of Lot 11 being the west line of the alley west of Springfield Avenue; thence north along said west line of the alley west of Springfield Avenue to the north line of Lot 12 in the resubdivision of Lots 1 and 4 of Block 2 of Hagen & Brown's Addition to the City of Chicago, said north line of Lot 12 being the south line of the alley south of Bloomingdale Avenue; thence west along said south line of the alley south of Bloomingdale Avenue to its intersection with the west line of Harding Avenue; thence north along said west line of Harding Avenue to the south line of the Chicago, Milwaukee, St. Paul and Pacific Railroad Company right-of-way; thence west along said Chicago, Milwaukee, St. Paul and Pacific Railroad Company right-of-way to the centerline of Pulaski Road; thence

north along said centerline of Pulaski Road to the north line of the Chicago, Milwaukee, St. Paul and Pacific Railroad Company right-of-way; thence east along said north line of the Chicago, Milwaukee, St. Paul and Pacific Railroad Company right-of-way to the west line of Springfield Avenue; thence north along said west line of Springfield Avenue to the south line of Cortland Street; thence west along said south line of Cortland Street to its intersection with the east line of Lot 1 in Block 3 of Robert F. Summer's Subdivision in the west half of the southwest quarter of Section 35, Township 40 North, Range 13, East of the Third Principal Meridian, said east line of Lot 1 being the west line of the alley west of Springfield Avenue; thence north along said west line of the alley west of Springfield Avenue to its intersection with the south line of Lot 11 in Block 2 of Robert F. Summer's Subdivision as extended west to the west line of said alley; thence east along said south line of Lot 11 in Block 2 of Robert F. Summer's Subdivision to the west line of Springfield Avenue; thence north along said west line of Springfield Avenue to the north line of said Lot 11 in Block 2 of Robert F. Summer's Subdivision, said north line of Lot 11 being also the south line of the alley south of Armitage Avenue; thence west along said south line of the alley south of Armitage Avenue to the west line of Harding Avenue; thence north along said west line of Harding Avenue to the south line of Armitage Avenue; thence west along said south line of Armitage Avenue to the west line of Pulaski Road; thence north along said west line of Pulaski Road to the westerly extension of the south line of Lot 5 in the subdivision of Lots 55 to 59, both inclusive, in Price & Moss' Subdivision in the west half of the northwest quarter of Section 35, Township 40 North, Range 13, East of the Third Principal Meridian; thence east along said westerly extension and the south line of Lot 5 in the subdivision of Lots 55 to 59, both inclusive, in Price & Moss' Subdivision to the east line thereof; thence north along said east line of Lot 5 in the subdivision of Lots 55 to 59, both inclusive, in Price & Moss' Subdivision to the north line thereof; thence west along said north line of Lot 5 in the subdivision of Lots 55 to 59, both inclusive, in Price & Moss' Subdivision and along the westerly extension thereof to the west line of Pulaski Road; thence north along said west line of Pulaski Road to the south line of Palmer Street; thence west along said south line of Palmer Street to its intersection with the east line as extended south of Lot 25 in Block 51 of Keeney's Addition to Pennock, a subdivision in the northeast quarter of Section 34, Township 40 North, Range 13, East of the Third Principal Meridian, said east line of Lot 25 being also the west line of the alley west of Pulaski Road; thence north along said west line of the alley west of Pulaski Road to the south line of Belden Avenue; thence west along said south line of Belden Avenue to the west line of Keystone Avenue; thence north along said west line of Keystone Avenue to the north line of Lot 397 in Sam Brown, Jr.'s Pennock Subdivision, a subdivision in the northeast quarter of Section 34, Township 40 North, Range 13, East of the Third Principal Meridian, said north line of Lot 397 being the south line of the alley

south of Fullerton Avenue; thence west along said south line of the alley south of Fullerton Avenue to its intersection with the west line of Lot 2 in Block 41 in Pennock's Subdivision; thence north along said west line of Lot 2 to the south line of Fullerton Avenue; thence west along said south line of Fullerton Avenue to the east line of Lot 6 in Block 41 in Pennock's Subdivision; thence south along said east line of Lot 6 to its intersection with the north line of Lot 1 in the resubdivision of Lots 386 to 393 in Sam Brown, Jr.'s Pennock Subdivision, said north line of Lot 1 being the south line of the alley south of Fullerton Avenue; thence west along said south line of the alley south of Fullerton Avenue to its intersection with the east line of Lot 354 in Sam Brown, Jr.'s Pennock Subdivision; thence north along said east line of Lot 354 to the south line of Fullerton Avenue; thence west along said south line of Fullerton Avenue to the east line of Lot 350 in Sam Brown, Jr.'s Pennock Subdivision; thence south along said east line of Lot 350 to its intersection with the north line of Lot I in Ed G. Uehlein's Resubdivision of Lots 333 to 349 in Sam Brown, Jr.'s Pennock Subdivision, said north line of Lot 1 being the south line of the alley south of Fullerton Avenue; thence west along said south line of the alley south of Fullerton Avenue to the west line of Kedvale Avenue; thence north along said west line of Kedvale Avenue to the south line of Fullerton Avenue; thence west along said south line of Fullerton Avenue to the east line of Lot 306 in Sam Brown, Jr.'s Pennock Subdivision; thence south along said east line of Lot 306 to its intersection with the north line of Lot 305 in Sam Brown, Jr.'s Pennock Subdivision, said north line being also the south line of the alley south of Fullerton Avenue; thence west along said south line of the alley south of Fullerton Avenue to the east line of Kostner Avenue; thence north along said east line of Kostner Avenue to the south line of Lot 12 in the Owner's Subdivision of Lots 1 to 9, 13 to 16 and 28 to 42 of Block 5 in Keeney & Pemberthy's Addition in the west half of the southeast quarter of Section 27, Township 40 North, Range 13, East of the Third Principal Meridian, said south line of Lot 12 in the Owner's Subdivision being also the north line of the alley north of Fullerton Avenue; thence east along said north line of the alley north of Fullerton Avenue to the west line of Keeler Avenue; thence north along said east line of Keeler Avenue to the south line of Lot 40 in Block 1 in Keeney & Pemberthy's Addition to Pennock, a subdivision of the southwest quarter of the southeast quarter of Section 27, Township 40 North, Range 13, East of the Third Principal Meridian; thence west along said south line of Lot 40 in Block 1 in Keeney & Pemberthy's Addition and along the westerly extension thereof to the east line of Lot 15 in said Block 1 in Keeney & Pemberthy's Addition to Pennock, said east line of Lot 15 being also the west line of the alley west of Keeler Avenue; thence north along said west line of the alley west of Keeler Avenue to the north line of Lot 11 in said Block 1 in Keeney & Pemberthy's Addition to Pennock, said north line of Lot 11 being also the south line of the alley south of Wrightwood Avenue; thence west along said south line of the alley south of Wrightwood Avenue to the west line of Tripp Avenue, thence north along said west line of Tripp Avenue to the south line of Wrightwood Avenue; thence west along said south line of Wrightwood Avenue to the southerly extension of the east line of Lot 12 in William P. Herbert's Resubdivision of Lots 33 to 48 in Alex J Robert's Subdivision in the west half of the southeast quarter of Section 27, Township 40 North, Range 13, East of the Third Principal Meridian, thence north along said southerly extension and the east line of Lot 12 in William P. Herbert's Resubdivision of Lots 33 to 48 in Alex J Robert's Subdivision to the north line of said Lot 12, said north line of Lot 12 being also the south line of the alley north of Wrightwood Avenue; thence west along said south line of the alley north of Wrightwood Avenue to the west line of Kildare Avenue, thence north along said west line of Kildare Avenue to the south line of Diversey Avenue; thence west along said south line of Diversey Avenue to the southerly extension of the west line of Lowell Avenue; thence north along said southerly extension and the west line of Lowell Avenue to the westerly extension of the south line of Lot 15 in Block 3 in J E. White's Subdivision in the south half of the south half of the northeast quarter of Section 27, Township 40 North, Range 13, East of the Third Principal Meridian, said south line of Lot 15 in Block 3 in J. E. White's Subdivision being also the north line of the alley north of Diversey Avenue; thence east along said north line of the alley north of Diversey Avenue to the west line of Tripp Avenue, thence north along said west line of Tripp Avenue to the south line of George Street, thence west along said south line of George Street to the southerly extension of the west line of Kenosha Avenue; thence north along said southerly extension of the west line of Kenosha Avenue and the northerly extension thereof to the north line of Wellington Avenue; thence east along said north line of Wellington Avenue to the east line of Lot 60 in W O Olsen's Resubdivision of Block 7, part of Block 6 and vacated streets and alleys in Cushing's Subdivision in the west half of the northeast quarter of Section 27, Township 40 North, Range 13, East of the Third Principal Meridian, said east line of Lot 60 in W O Olsen's Resubdivision being also the west line of an alley, thence north along said east line of Lot 60 in W O Olsen's Resubdivision and the northerly extension thereof to the northeasterly line of Lot 4 in Nelson Court Apartments Resubdivision of Lots 1 to 8 together with part of vacated streets and alleys adjacent to Lots 18 to 39 in W. O Olsen's Resubdivision in the west half of the northeast quarter of Section 27, Township 40 North, Range 13, East of the Third Principal Meridian, thence northwesterly along said northeasterly line of Lot 4 in Nelson Court Apartments Resubdivision and along the northeasterly line of Lot 5 in said Nelson Court Apartments Resubdivision to the north line of said Lot 5, thence west along said north line of Lot 5 in Nelson Court Apartments Resubdivision to the northeasterly line of Lot 6 in said Nelson Court Apartments Resubdivision, said northeasterly line of Lot 6 measuring 72.53 feet, thence northwesterly along said northeasterly line of Lot 6 in Nelson

Court Apartments Resubdivision and along the easterly most easterly line of Lot 7, said easterly line measuring 39.02 feet, to a north line of said Lot 7, said north line measuring 32.87 feet; thence west along said north line of said Lot 7, measuring 32.87 feet, to an east line of said Lot 7, said east line of Lot 7 measuring 95.00 feet; thence north along said east line of said Lot 7, measuring 95.00 feet, to the south line of Barry Avenue; thence west along said south line of Barry Avenue to the point of beginning on the west line of Lowell Avenue

Excepting from the forgoing that part of Section 3 in Township 39 North, Range 13, East of the Third Principal Meridian bounded and described as follows:

beginning at the point of intersection of the west line of Karlov Avenue with the westerly extension of the north line of Le Moyne Street and running; thence east along said westerly extension and the north line of Le Moyne Street to the east line of Lot 28 in Block 1 of North Avenue Subdivision, a subdivision of the northeast quarter of the northeast quarter of the northeast quarter of Section 3, Township 39 North, Range 13, East of the Third Principal Meridian, said east line of Lot 28 in North Avenue Subdivision being also the west line of the alley west of Pulaski Road, thence north along said west line of the alley west of Pulaski Road to the north line of Lot 12 in said Block 1 of North Avenue Subdivision, said north line of Lot 12 being also the south line of the alley south of North Avenue, thence west along said south line of the alley south of North Avenue to the east line of Lot 12 in Block 2 in North Avenue Subdivision, a subdivision in the northeast quarter of the northeast quarter of the northeast quarter of Section 3, Township 39 North, Range 13, East of the Third Principal Meridian, said east line of Lot 12 in Block 2 in North Avenue Subdivision being also the west line of the alley west of Keystone Avenue; thence south along said west line of the alley west of Keystone Avenue to the south line of the north 9.00 feet of Lot 14 in said Block 2 in North Avenue Subdivision, thence west along said south line of the north 9.00 feet of Lot 14 in said Block 2 in North Avenue Subdivision to the east line of Karlov Avenue, thence north along said east line of Karlov Avenue to the easterly extension of the north line of Lot 45 in Davenport's Subdivision in the northeast quarter of Section 3, Township 39 North, Range 13, East of the Third Principal Meridian, said north line of Lot 45 in Davenport's Subdivision being also the south line of the alley south of North Avenue to the east line of Tripp Avenue; thence west long said easterly extension and along the south line of the alley south of North Avenue to the east line of Tripp Avenue; thence south along said east line of Tripp Avenue to the south line of Lot 118 in Davenport's Subdivision, a subdivision of the east half of the northwest quarter of the northeast quarter and of the west half of the northeast quarter of the northeast quarter of Section 3, Township

39 North, Range 13, East of the Third Principal Meridian, said south line of Lot 118 being also the north line of the alley north of Grand Avenue, thence east along said north line of the alley north of Grand Avenue and along the easterly extension thereof to the west line of Lots 115 and 116 in Davenport's Subdivision, said west line of Lots 115 and 116 being also the east line of the alley east of Tripp Avenue; thence south along said east line of the alley east of Tripp Avenue to the southwesterly line of Lot 116 in Davenport's Subdivision, said southwesterly line of Lot 116 being also the northeasterly line of the alley north of Grand Avenue; thence southeasterly along said northeasterly line of the alley north of Grand Avenue and along the southeasterly extension thereof to the east line of Keeler Avenue; thence south along said east line of Keeler Avenue to the south line of Lot 98 in Davenport's Subdivision, said south line of Lot 98 being also the north line of the alley north of Grand Avenue; thence east along said north line of the alley north of Grand Avenue and along the easterly extension thereof to the west line of Lots 95 and 96 in Davenport's Subdivision, said west line of Lots 95 and 96 being also the east line of the alley east of Keeler Avenue; thence south along said east line of the alley east of Keeler Avenue to the southwesterly line of Lot 96 in Davenport's Subdivision, said southwesterly line of Lot 96 being also the northeasterly line of the alley north of Grand Avenue; thence southeasterly along said northeasterly line of the alley north of Grand Avenue and along the southeasterly extension thereof to the east line of Kedvale Avenue; thence south along said east line of Kedvale Avenue to the south line of Lot 65 in Davenport's Subdivision, said south line of Lot 65 being also the north line of the alley north of Grand Avenue; thence east along said north line of the alley north of Grand Avenue and along the easterly extension thereof to the west line of Lots 62 and 63 in Davenport's Subdivision, said west line of Lots 62 and 63 being also the east line of the alley east of Kedvale Avenue, thence south along said east line of the alley east of Kedvale Avenue to the southwesterly line of Lot 63 in Davenport's Subdivision, said southwesterly line of Lot 63 being also the northeasterly line of the alley north of Grand Avenue, thence southeasterly along said northeasterly line of the alley north of Grand Avenue to the west line of Karlov Avenue; thence north along said west line of Karlov Avenue to the point of beginning, all in the City of Chicago, Cook County, Illinois.

Exhibit "D". (To Ordinance)

Pulaski Corridor.

Street Boundaries Of The Area.

The Area is generally linear in shape and parallels the former Chicago, Milwaukee, St Paul and Pacific Railroad (C.M.S.P.& P) right-of-way between West Belmont and West North Avenues along its north/south axis. There also are several linear corridors extending from the main spine The corridors are aligned along the following arterial streets. West Fullerton Avenue, between North Springfield Avenue and North Kostner Avenue, West North Avenue, between North Lowell Avenue and North Ridgeway Avenue; and West Grand Avenue, between North Hamlin Avenue and North Lowell Avenue.

# DESIGNATION OF PULASKI CORRIDOR REDEVELOPMENT PROJECT AREA AS TAX INCREMENT FINANCING DISTRICT.

The Committee on Finance submitted the following report:

CHICAGO, June 9, 1999

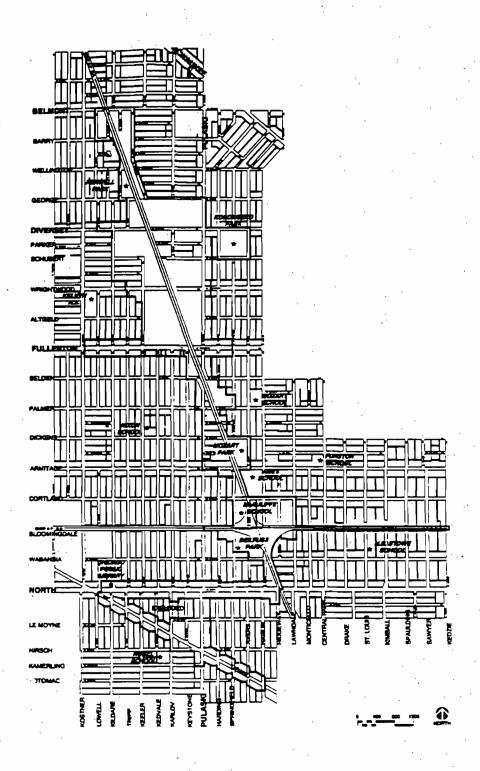
To the President and Members of the City Council:

Your Committee on Finance, having had under consideration an ordinance authorizing the designation of the Pulaski Corridor Redevelopment Project Area as a redevelopment project area, having had the same under advisement, begs leave to report and recommend that Your Honorable Body *Pass* the proposed ordinance transmitted herewith.

(Continued on page 3852)

Exhibit "E". (To Ordinance)

Boundary Map Of Tax Increment Financing Area.



(Continued from page 3850)

This recommendation was concurred in by a viva voce vote of the members of the committee.

Respectfully submitted,

(Signed) EDWARD M. BURKE, Chairman.

On motion of Alderman Burke, the said proposed ordinance transmitted with the foregoing committee report was *Passed* by yeas and nays as follows

Yeas -- Aldermen Granato, Haithcock, Preckwinkle, Hairston, Dixon, Beale, Pope, Balcer, Frias, Olivo, Burke, Thomas, Peterson, Murphy, Rugai, Troutman, DeVille, Munoz, Zalewski, Chandler, Solis, Ocasio, Burnett, E. Smith, Carothers, Wojcik, Suarez, Matlak, Mell, Austin, Colom, Banks, Giles, Allen, Doherty, Natarus, Daley, Shiller, Schulter, M. Smith, Moore, Stone -- 42.

Nays -- None.

Alderman Rugai moved to reconsider the foregoing vote. The motion was lost

The following is said ordinance as passed:

WHEREAS, It is desirable and in the best interest of the citizens of the City of Chicago, Illinois (the "City") for the City to implement tax increment allocation financing ("Tax Increment Allocation Financing") pursuant to the Illinois Tax Increment Allocation Redevelopment Act, 65 ILCS 5/11-74 4-1, et seq. (1996 Bar Edition), as amended (the "Act"), for a proposed redevelopment project area to be known as the Pulaski Corridor Redevelopment Project Area (the "Area") described in Section 2 of this ordinance, to be redeveloped pursuant to a proposed redevelopment plan and project (the "Plan"); and

WHEREAS, Pursuant to Sections 5/11-74 4-4 and 5/11-74.4-5 of the Act, the Community Development Commission (the "Commission") of the City, by authority of the Mayor and the City Council of the City (the "City Council") (with the Mayor and the City Council being collectively defined herein as the

"Corporate Authorities") called a public hearing (the "Hearing") concerning approval of the Plan, designation of the Area as a redevelopment project area pursuant to the Act and adoption of Tax Increment Allocation Financing within the Area on April 13, 1999; and

WHEREAS, The Plan (including the related eligibility study attached thereto as an exhibit) was made available for public inspection and review pursuant to Section 5/11-74 4-5(a) of the Act; notice of the Hearing was given pursuant to Section 5/11-74.4-6 of the Act, and a meeting of the joint review board (the "Board") was convened pursuant to Section 5/11-74 4-5(b) of the Act; and

WHEREAS, The Commission has forwarded to the City Council a copy of its Resolution 99-CDC-55, recommending to the City Council the designation of the Area as a redevelopment project area pursuant to the Act, among other things, and

WHEREAS, The Corporate authorities have reviewed the Plan (including the related eligibility study for the Area attached thereto as an exhibit), testimony from the Hearing, if any, the recommendation of the Board, if any, the recommendation of the Commission and such other matters or studies as the Corporate Authorities have deemed necessary or appropriate to make the findings set forth herein and are generally informed of the conditions existing in the Area, and

WHEREAS, The City Council has heretofore approved the Plan, which was identified in An Ordinance Of The City Of Chicago, Illinois, Approving A Redevelopment Plan For The Pulaski Corridor Redevelopment Project Area, now, therefore,

Be It Ordained by the City Council of the City of Chicago:

SECTION 1. Recitals. The above recitals are incorporated herein and made a part hereof

SECTION 2. The Area. The Area is legally described in Exhibit A attached hereto and incorporated herein. The street location (as near as practicable) for the Area is described in Exhibit B attached hereto and incorporated herein. The map of the Area is depicted on Exhibit C attached hereto and incorporated herein.

SECTION 3 Findings. The Corporate Authorities hereby make the following findings.

a. the Area includes only those contiguous parcels of real property and

improvements thereon that are to be substantially benefitted by proposed Plan improvements, as required pursuant to Section 5/11-74 4 (a) of the Act;

- b. as required pursuant to Section 5/11-74.4-3 (p) of the Act.
- (i) the Area is not less, in the aggregate, than one and one-half  $(1\frac{1}{2})$  acres in size; and
- (ii) conditions exist in the Area that cause the Area to qualify for designation as a redevelopment project area, an improved/conservation area and a vacant/blighted area as defined in the Act.
- SECTION 4. Area Designated. The Area is hereby designated as a redevelopment project area pursuant to Section 5/11-74 4-4 of the Act.
- SECTION 5. Invalidity Of Any Section. If any provision of this ordinance shall be held to be invalid or unenforceable for any reason, the invalidity or unenforceability of such provision shall not affect any of the remaining provisions of this ordinance.
- SECTION 6. Superseder All ordinances, resolutions, motions or orders in conflict with this ordinance are hereby repealed to the extent of such conflict.
- SECTION 7. Effective Date This ordinance shall be in full force and effect immediately upon its passage

[Exhibit "C" referred to in this ordinance printed on page 3868 of this Journal.]

Exhibits "A" and "B" referred to in this ordinance read as follows:

#### Exhibit "A".

Pulaski Corridor Tax Increment Financing District.

All that part of Sections 26, 27, 34 and 35 in Township 40 North, Range 13,

East of the Third Principal Meridian together with that part of Sections 2 and 3 in Township 39 North, Range 13, East of the Third Principal Meridian bounded and described as follows:

beginning at the point of intersection of the west line of Lowell Avenue with the south line of Barry Avenue and running; thence north along said west line of Lowell Avenue to the north line of Belmont Avenue; thence east along said north line of Belmont Avenue to the northerly extension of the east line of Tripp Avenue, thence south along said east line of Tripp Avenue to its intersection with the northeasterly line of Kearsarge Avenue; thence southeasterly along said northeasterly line of Kearsarge Avenue to the north line of George Street; thence east along said north line of George Street to the east line of Pulaski Road; thence south along said east line of Pulaski Road to the north line of Diversey Avenue; thence east along said north line of Diversey Avenue to the northerly extension of the east line of Avers Avenue; thence south along said east line of Avers Avenue to the south line of Schubert Avenue; thence west along said south line of Schubert Avenue to the west line of Harding Avenue; thence north along said west line of Harding Avenue to the north line of Lot 1 in F. S. Kunkel & Co 's Resubdivision of Lots 28 to 44 of Block 2 in Pennock, a Subdivision in the west half of the southwest quarter of Section 26, Township 40 North, Range 13, East of the Third Principal Meridian, said north line of Lot 1 in F S. Kunkel & Co.'s Resubdivision being also the south line of the alley south of Diversey Avenue, thence west along said north line of Lot 1 in F S Kunkel & Co.'s Resubdivision to the west line thereof, said west line of Lot 1 in F S. Kunkel & Co 's Resubdivision being also the east line of the alley east of Pulaski Road, thence south along said east line of the alley east of Pulaski Road to the north line of Lot 22 in Block 19 in Pennock, a subdivision in the west half of the southwest quarter of Section 26, Township 40 North, Range 13, East of the Third Principal Meridian, said north line of Lot 22 being also the south line of the alley north of Wrightwood Avenue; thence west along said south line of the alley north of Wrightwood Avenue to the east line of the west 12 feet of Lot 23 in said Block 19 in Pennock, thence south along said east line of the west 12 feet of Lot 23 in said Block 19 in Pennock, and along the southerly extension thereof to the south line of Wrightwood Avenue, thence west along said south line of Wrightwood Avenue to the east line of the west 10 feet of Lot 6 in Block 20 in Pennock, aforesaid; thence south along said east line of the west 10 feet of Lot 6 in Block 20 in Pennock to the south line of said Lot 6, said south line of Lot 6 being also the north line of the alley south of Wrightwood Avenue, thence east along said north line of the alley south of Wrightwood Avenue to the northerly extension of the west line of Lots 28 through 44, inclusive, in said Block 20 in Pennock, said west line of Lots 28 through 44, inclusive, in Block 20 in Pennock being also the east line of the alley east of Pulaski Road; thence south along said east line of the alley

east of Pulaski Road to the south line of Lot 17 in Block 39 in Pennock, said south line of Lot 17 in Block 39 in Pennock being also the north line of the alley north of Fullerton Avenue; thence east along said north line of the alley north of Fullerton Avenue to the west line of Springfield Avenue; thence south along said west line of Springfield Avenue to the north line of Lot 1 in Haverkampf & Pop's Resubdivision of Lots 28 to 44 in Block 1 in C. Billings' Subdivision in the west half of the northwest quarter of Section 35. Township 40 North, Range 13, East of the Third Principal Meridian, said north line of Lot 1 in Haverkampf & Pop's Resubdivision being also the south line of the alley south of Fullerton Avenue; thence west along said north line and along said south line of the alley south of Fullerton Avenue to the west line of Lot 1 in Haverkampf & Pop's Resubdivision of Lots 28 to 44 in Block 2 in C. Billings' Subdivision in the west half of the northwest quarter of Section 35, Township 40 North, Range 13, East of the Third Principal Meridian, said west line of Lot 1 in Haverkampf & Pop's Resubdivision being also the east line of the alley east of Pulaski Road; thence south along said east line of the alley east of Pulaski Road to the north line of Belden Avenue; thence east along said north line of Belden Avenue to the northerly extension of the west line of Lot 12 in Block 3 in C. Billings' Subdivision in the west half of the northwest quarter of Section 35, Township 40 North, Range 13, East of the Third Principal Meridian; thence south along said northerly extension and the west line of Lot 12 in Block 3 in C. Billings' Subdivision to the south line of said Lot 12, said south line of Lot 12 being also the north line of the alley south of Belden Avenue, thence east along said north line of the alley south of Belden Avenue to the west line of Lot 5 in Ellison's Subdivision in the west half of the northwest quarter of Section 35, Township 40 North, Range 13, East of the Third Principal Meridian, said west line of Lot 5 in Ellison's Subdivision being also the east line of the alley west of Springfield Avenue, thence south along said east line of the alley west of Springfield Avenue to the south line of Lot 5 in Neeros & Knudson's Subdivision in west half of the northwest quarter of Section 35, Township 40 North, Range 13, East of the Third Principal Meridian; thence east along said south line of Lot 5 in Neeros & Knudson's Subdivision to the centerline of Springfield Avenue; thence south along said centerline of Springfield Avenue to the south line of Palmer Street, thence west along said south line of Palmer Street to the east line of Lot 1 in Block 3 in J. Costello's Subdivision of the northwest quarter of the southwest quarter of the northwest quarter of Section 35, Township 40 North, Range 13, East of the Third Principal Meridian, thence south along said east line of Lot 1 in Block 3 in J. Costello's Subdivision to the south line of said Lot 1, said south line of Lot 1 being also the north line of the alley south of Palmer Street, thence east along said north line of the alley south of Palmer Street to the west line of Lots 8 through 18, inclusive, in said Block 3 in J. Costello's Subdivision, said west line of Lots 8 through 18, inclusive, in said Block 3 in J. Costello's Subdivision being also the east line

of the alley west of Springfield Avenue; thence south along said east line of the alley west of Springfield Avenue to the north line of Lot 9 in Erb's Subdivision in the west half of northwest quarter of Section 35, Township 40 North, Range 13, East of the Third Principal Meridian; thence west along said north line of Lot 9 in Erb's Subdivision to the westerly line of said Lot 9, thence southeasterly along said westerly line of said Lot 9 and along the westerly line of Lots 10 through 13, inclusive, to the north line of Dickens Avenue; thence west along said north line of Dickens Avenue to the east line of Avers Avenue; thence south along said east line of Avers Avenue to the south line of Armitage Avenue; thence west along said south line of Armitage Avenue to the northeasterly line of the Chicago, Milwaukee, St Paul and Pacific Railroad Company right-of-way; thence southeasterly along said northeasterly line of the Chicago, Milwaukee, St. Paul and Pacific Railroad Company right-of-way to the north line of Cortland Street, thence east along said north line of Cortland Street to east line of Lawndale Avenue; thence south along said east line of Lawndale Avenue to the north line of the Chicago, Milwaukee, St Paul and Pacific Railroad Company right-of-way; thence east along said north line of the Chicago, Milwaukee, St Paul and Pacific Railroad Company right-of-way to the centerline of Kedzie Avenue; thence south along said centerline of Kedzie Avenue to the south line of the Chicago, Milwaukee, St Paul and Pacific Railroad Company right-of-way, thence west along said south line of the Chicago, Milwaukee, St Paul and Pacific Railroad Company right-of-way to the east line of Lawndale Avenue, thence south along said east line of Lawndale Avenue to the easterly extension of the south line of Lot 8 in Block 3 in the subdivision of the southeast quarter of the southwest quarter of Section 35, Township 40 North, Range 13 East of the Third Principal Meridian, thence west along said easterly extension and the south line of Lot 8 in Block 3 in the subdivision of the southeast quarter of the southwest quarter and along the westerly extension thereof to the east line of Lot 39 in said subdivision of the southeast quarter of the southwest quarter, said east line of Lot 39 being also the west line of the alley east of Ridgeway Avenue; thence north along said west line of the alley east of Ridgeway Avenue to the north line of aforesaid Lot 39; thence west along said north line of Lot 39 to the east line of Ridgeway Avenue; thence north along said east line of Ridgeway Avenue to the easterly line of the Chicago, Milwaukee, St Paul and Pacific Railroad Company right-of-way; thence southwesterly and southeasterly along said easterly line of the Chicago, Milwaukee, St. Paul and Pacific Railroad Company right-of-way to the south line of North Avenue, thence west along said south line of North Avenue to the east line of Ridgeway Avenue; thence south along said east line of Ridgeway Avenue to the easterly extension of the south line of Lot 16 in Block 5 in Beebe's Subdivision of the east half of the northwest quarter of Section 2, Township 39 North, Range 13 East of the Third Principal Meridian; thence west along said easterly extension and the

south line of Lot 16 in Block 5 in Beebe's Subdivision and along the westerly extension thereof to the east line of Lot 41 in said Block 5 in Beebe's Subdivision, said east line of Lot 41 being also the west line of the alley east of Hamlin Avenue; thence north along said west line of the alley east of Hamlin Avenue to the north line of Lot 45 in said Block 3 in Beebe's Subdivision, said north line of Lot 45 being also the south line of the alley south of North Avenue; thence west along said south line of the alley south of North Avenue to the northwesterly line of Lot 47 in Block 1 in Hosmer & Mackey's Subdivision in the west half of the northwest quarter of Section 2. Township 39 North, Range 13 East of the Third Principal Meridian, thence southwest along said northwesterly line of Lot 47 in Block 1 in Hosmer & Mackey's Subdivision to the west line of said Lot 47, said west line of Lot 47 being also the east line of the alley east of Pulaski Road, thence south along said east line of the alley east of Pulaski Road to the southwesterly line of Lot 38 in Block 2 in said Hosmer & Mackey's Subdivision, said southwesterly line of Lot 38 being also the northwesterly line of the alley northwest of Grand Avenue; thence southeasterly along said northwesterly line of the alley northwest of Grand Avenue and along the southeasterly extension thereof to the east line of Harding Avenue; thence south along said east line of Harding Avenue to the south line of Lot 4 in Block 3 in said Hosmer & Mackey's Subdivision; thence east along said south line of Lot 4 in Block 3 in Hosmer & Mackey's Subdivision and along the easterly extension thereof to the southwesterly line of Lot 17 in said Block 3 in Hosmer & Mackey's Subdivision, thence southeasterly along said southwesterly line of Lot 17 in said Block 3 in Hosmer & Mackey's Subdivision and along the southeasterly extension thereof to the east line of Springfield Avenue, thence south along said east line of Springfield Avenue to the south line of Lot 11 in Block 8 in said Hosmer & Mackey's Subdivision, thence east along said south line of Lot 11 in Block 8 in said Hosmer & Mackey's Subdivision and along the easterly extension thereof to the west line of Lot 24 in said Block 8 in Hosmer & Mackey's Subdivision; thence south along said west line of Lot 24 in said Block 8 in Hosmer & Mackey's Subdivision to the southwesterly line thereof; thence southeasterly along said southwesterly line of Lot 24 in said Block 8 in Hosmer & Mackey's Subdivision and along the southeasterly extension thereof to the east line of Avers Avenue, thence south along said east line of Avers Avenue to the south line of Lot 19 in Block 9 in said Hosmer & Mackey's Subdivision; thence east along said south line of Lot 19 in Block 9 in Hosmer & Mackey's Subdivision and along the easterly extension thereof to the southwesterly line of Lot 32 in said Block 9 in Hosmer & Mackey's Subdivision, thence southeasterly along said southwesterly line of Lot 32 in said Block 9 in Hosmer & Mackey's Subdivision and along the southeasterly extension thereof to the east line of Hamlin Avenue; thence south along said east line of Hamlin Avenue to the easterly extension of the north line of Lot 12 in Block 6 in Thomas J. Diven's Subdivision in the west half of the northwest quarter of Section 2, Township 39 North, Range 13 East of the Third Principal Meridian, thence west along said easterly extension and the north line of Lot 12 in Block 6 in Thomas J Diven's Subdivision and along the westerly extension thereof to the east line of Lot 43 in said Block 6 in Thomas J Diven's Subdivision; thence north along said east line of Lot 43 in said Block 6 in Thomas J. Diven's Subdivision to the northeasterly line thereof; thence northwesterly along said northeasterly line of Lot 43 and along the northeasterly line of Lot 44 in said Block 6 in Thomas J. Diven's Subdivision and along the northwesterly extension thereof to the west line of Avers Avenue; thence north along said west line of Avers Avenue to the north line of Lot 12 in Block 5 in said Thomas J. Diven's Subdivision: thence west along said north line of Lot 12 in Block 5 in Thomas J. Diven's Subdivision and along the westerly extension thereof to the east line of Lot 57 in said Block 5 in Thomas J. Diven's Subdivision, thence north along said east line of Lot 57 in said Block 5 in Thomas J. Diven's Subdivision to the northeasterly line thereof; thence northwesterly along said northeasterly line of Lot 57 in said Block 5 in Thomas J Diven's Subdivision and along the northeasterly line of Lot 58 in said Block 5 and along the northwesterly extension thereof to the west line of Springfield Avenue; thence north along said west line of Springfield Avenue to the north line of Lot 4 in the resubdivision of Lots 12 to 16 in Block 1 in Thomas J. Diven's Subdivision, thence west along said north line of Lot 4 in the resubdivision of Lots 12 to 16 in Block 1 in Thomas J Diven's Subdivision and along the westerly extension thereof to the east line of Lot 21 in Block 1 in Thomas J Diven's Subdivision, thence north along said east line of Lot 21 in Block 1 in Thomas J. Diven's Subdivision to the northeasterly line of Lot 22; thence northwesterly along said northeasterly line of Lot 22 in Block 1 in Thomas J Diven's Subdivision and along the northeasterly line of Lot 23 in said Block 1 and along the northwesterly extension thereof to the west line of Harding Avenue, thence north along said west line of Harding Avenue to the north line of Lot 1 in the resubdivision of Lots 12 to 15 in Block 2 in Thomas J. Diven's Subdivision; thence west along said north line of Lot 1 in the resubdivision of Lots 12 to 15 in Block 2 in Thomas J. Diven's Subdivision and along the westerly extension thereof to the east line of Lot 35 in Block 2 in Thomas J. Diven's Subdivision; thence north along said east line of Lot 35 in Block 2 in Thomas J Diven's Subdivision to the northeasterly line of Lot 36; thence northwesterly along said northeasterly line of Lot 36 in Block 2 in Thomas J Diven's Subdivision and along the northeasterly line of Lot 37 in said Block 2 to the east line of Pulaski Road; thence south along said east line of Pulaski Road to the easterly extension of the south line of Kamerling Avenue, thence west along said easterly extension and the south line of Kamerling Avenue to the southerly extension of the east line of Lot 46 in Block 1 in Demarest & Kamerling's Grand Avenue Subdivision in the east half of the northeast quarter of Section 3, Township 39 North, Range 13 East of the Third Principal Meridian, said east line of Lot 46 in Block 1 in Demarest & Kamerling's Grand Avenue Subdivision being also the west line of the alley west of Pulaski Road; thence north along said southerly extension and the west line of the alley west of Pulaski Road to the south line of Hirsch Street; thence west along said south line of Hirsch Street to the west line of Karlov Avenue; thence north along said west line of Karlov Avenue to the north line of Lot 365 in Davenport's Subdivision a subdivision in the northeast quarter of Section 3, Township 39 North, Range 13 East of the Third Principal Meridian, said north line of Lot 365 being also the south line of the alley south of Grand Avenue; thence west along said south line of the alley south of Grand Avenue to the east line of Lots 351 and 352 in Davenport's Subdivision, said east line of said Lots 351 and 352 being also the west line of the alley west of Karlov Avenue; thence north along said west line of the alley west of Karlov Avenue to the northeasterly line of Lot 351 in Davenport's Subdivision, said northeasterly line of Lot 351 being also the southwesterly line of the alley south of Grand Avenue; thence northwesterly along said southwesterly line of the alley south of Grand Avenue and along the northwesterly extension thereof to the west line of Kedvale Avenue: thence north along said west line of Kedvale Avenue to the north line of Lot 349 in Davenport's Subdivision, said north line of Lot 349 being also the south line of the alley south of Grand Avenue, thence west along said south line of the alley south of Grand Avenue to its intersection with the east line of Lot 319 in Davenport's Subdivision, said east line of Lot 319 being also the west line of the alley east of Keeler Avenue; thence north along said west line of the alley east of Keeler Avenue to the northeasterly line of Lot 319 in Davenport's Subdivision, said northeasterly line of Lot 319 being also the southwesterly line of the alley south of Grand Avenue, thence northwesterly along the southwesterly line of the alley south of Grand Avenue and along the northwesterly extension thereof to the west line of Keeler Avenue, thence north along said west line of Keeler Avenue to the north line of Lot 317 in Davenport's Subdivision, said north line of Lot 317 being also the south line of the alley south of Grand Avenue; thence west along said south line of the alley south of Grand Avenue to its intersection with the east line of Lot 272 in Davenport's Subdivision, said east line of Lot 272 being also the west line of the alley east of Tripp Avenue; thence north along said west line of the alley east of Tripp Avenue to the northeasterly line of Lot 271 in Davenport's Subdivision, said northeasterly line of Lot 271 being also the southwesterly line of the alley south of Grand Avenue; thence northwesterly along said southwesterly line of the alley south of Grand Avenue to the west line of Tripp Avenue; thence north along said west line of Tripp Avenue to the north line of Lot 269 in Davenport's Subdivision, said north line of Lot 269 being also the south line of the alley south of Grand Avenue; thence west along said south line of the alley south of Grand Avenue to its intersection with the northeasterly line of Lot 213 in Davenport's Subdivision, said northeasterly

line of Lot 213 being also the southwesterly line of the alley south of Grand Avenue, thence northwesterly along said southwesterly line of the alley south of Grand Avenue to the west line of Kildare Avenue, thence north along said west line of Kildare Avenue to the north line of Lot 20 in William H. Hintze's Subdivision, a subdivision in the west half of the northeast quarter of Section 3, Township 39 North, Range 13, East of the Third Principal Meridian, said north line of Lot 20 being also the south line of the alley south of Grand Avenue, thence west along said south line of the alley south of Grand Avenue to its intersection with the east line of Lot 50 in William H Hintze's Subdivision, said east line of Lot 50 being also the west line of the alley west of Kildare Avenue, thence north along said west line of the alley west of Kildare Avenue to the northeasterly line of Lot 51 in William H. Hintze's Subdivision, said northeasterly line of Lot 51 being also the southwesterly line of the alley south of Grand Avenue; thence northwesterly along said southwesterly line of the alley south of Grand Avenue to the east line of Kolin Avenue; thence north along said east line of Kolin Avenue to the westerly extension of the north line of North Avenue, thence east along said westerly extension of the north line of North Avenue to the southerly extension of the east line of Lowell Avenue; thence north along said southerly extension and the east line of Lowell Avenue to the south line of Lot 17 in Block 31 of Garfield's Subdivision, a subdivision of the southeast quarter of Section 34, Township 40 North, Range 13, East of the Third Principal Meridian, said south line of Lot 17 being also the north line of the alley north of North Avenue, thence east along said north line of the alley north of North Avenue to the east line of Pulaski Road; thence south along said east line of Pulaski Road to the centerline of the vacated alley north of North Avenue, thence east along said centerline of the vacated alley north of North Avenue to the east line of said vacated alley north of North Avenue, thence north along said east line of the vacated alley north of North Avenue to the north line of the alley north of North Avenue, thence east along said north line of the alley north of North Avenue to the east line of Harding Avenue, thence south along said east line of Harding Avenue to the south line of Lot 19 in Strobridge's Resubdivision of Lots 1, 4, 5 and 8 in Block 3 and Lots 2 and 3 in Block 4 of Hagen & Brown's Addition to the City of Chicago, a subdivision in the southwest quarter of Section 35, Township 40 North, Range 13, East of the Third Principal Meridian; thence east along said south line of Lot 19 to its intersection with the west line of Springfield Avenue, thence north along said west line of Springfield Avenue to its intersection with the south line of Lot 16 in Leo Fox's Subdivision of Lots 7 and 10 of Block 4 of Hagen & Brown's Addition to the City of Chicago, said south line of Lot 16 being also the north line of the alley north of North Avenue, thence east along said north line of the alley north of North Avenue to the west line of Hamlin Avenue; thence north along said west line of Hamlin Avenue to the south line of Wabansia Avenue; thence west along said south line of Wabansia Avenue to the west

line of Avers Avenue; thence north along said west line of Avers Avenue to the south line of Lot 7 in Hagen & Brown's Addition to the City of Chicago, thence west along said south line of Lot 7 to its intersection with the west line of Springfield Avenue; thence north along said west line of Springfield Avenue to the north line of Lot 1 of Geo E. Dorr's Resubdivision of Lots 5,6 and 8 of Block 2 of Hagen & Brown's Addition to the City of Chicago; thence west along said north line of Lot 1 to its intersection with the east line of Lot 11 in the resubdivision of Lots 1 and 4 of Block 2 of Hagen & Brown's Addition to the City of Chicago, said east line of Lot 11 being the west line of the alley west of Springfield Avenue; thence north along said west line of the alley west of Springfield Avenue to the north line of Lot 12 in the resubdivision of Lots1 and 4 of Block 2 of Hagen & Brown's Addition to the City of Chicago, said north line of Lot 12 being the south line of the alley south of Bloomingdale Avenue, thence west along said south line of the alley south of Bloomingdale Avenue to its intersection with the west line of Harding Avenue, thence north along said west line of Harding Avenue to the south line of the Chicago, Milwaukee, St. Paul and Pacific Railroad Company right-of-way; thence west along said Chicago, Milwaukee, St. Paul and Pacific Railroad Company right-of-way to the centerline of Pulaski Road; thence north along said centerline of Pulaski Road to the north line of the Chicago, Milwaukee, St. Paul and Pacific Railroad Company right-of-way; thence east along said north line of the Chicago, Milwaukee, St. Paul and Pacific Railroad Company right-of-way to the west line of Springfield Avenue; thence north along said west line of Springfield Avenue to the south line of Cortland Street; thence west along said south line of Cortland Street to its intersection with the east line of Lot 1 in Block 3 of Robert F Summer's Subdivision in the west half of the southwest quarter of Section 35, Township 40 North, Range 13, East of the Third Principal Meridian, said east line of Lot 1 being the west line of the alley west of Springfield Avenue, thence north along said west line of the alley west of Springfield Avenue to its intersection with the south line of Lot 11 in Block 2 of Robert F. Summer's Subdivision as extended west to the west line of said alley; thence east along said south line of Lot 11 in Block 2 of Robert F Summer's Subdivision to the west line of Springfield Avenue; thence north along said west line of Springfield Avenue to the north line of said Lot 11 in Block 2 of Robert F Summer's Subdivision, said north line of Lot 11 being also the south line of the alley south of Armitage Avenue; thence west along said south line of the alley south of Armitage Avenue to the west line of Harding Avenue; thence north along said west line of Harding Avenue to the south line of Armitage Avenue; thence west along said south line of Armitage Avenue to the west line of Pulaski Road; thence north along said west line of Pulaski Road to the westerly extension of the south line of Lot 5 in the subdivision of Lots 55 to 59, both inclusive, in Price & Moss'

Subdivision in the west half of the northwest quarter of Section 35, Township 40 North, Range 13, East of the Third Principal Meridian; thence east along said westerly extension and the south line of Lot 5 in the subdivision of Lots 55 to 59, both inclusive, in Price & Moss' Subdivision to the east line thereof; thence north along said east line of Lot 5 in the subdivision of Lots 55 to 59, both inclusive, in Price & Moss' Subdivision to the north line thereof: thence west along said north line of Lot 5 in the subdivision of Lots 55 to 59, both inclusive, in Price & Moss' Subdivision and along the westerly extension thereof to the west line of Pulaski Road; thence north along said west line of Pulaski Road to the south line of Palmer Street; thence west along said south line of Palmer Street to its intersection with the east line as extended south of Lot 25 in Block 51 of Keeney's Addition to Pennock, a subdivision in the northeast quarter of Section 34, Township 40 North, Range 13, East of the Third Principal Meridian, said east line of Lot 25 being also the west line of the alley west of Pulaski Road; thence north along said west line of the alley west of Pulaski Road to the south line of Belden Avenue; thence west along said south line of Belden Avenue to the west line of Keystone Avenue; thence north along said west line of Keystone Avenue to the north line of Lot 397 in Sam Brown's, Jr.'s Pennock Subdivision, a subdivision in the northeast quarter of Section 34, Township 40 North, Range 13, East of the Third Principal Meridian, said north line of Lot 397 being the south line of the alley south of Fullerton Avenue; thence west along said south line of the alley south of Fullerton Avenue to its intersection with the west line of Lot 2 in Block 41 in Pennock's Subdivision; thence north along said west line of Lot 2 to the south line of Fullerton Avenue; thence west along said south line of Fullerton Avenue to the east line of Lot 6 in Block 41 in Pennock's Subdivision; thence south along said east line of Lot 6 to its intersection with the north line of Lot 1 in the resubdivision of Lots 386 to 393 in Sam Brown, Jr.'s Pennock Subdivision, said north line of Lot 1 being the south line of the alley south of Fullerton Avenue; thence west along said south line of the alley south of Fullerton Avenue to its intersection with the east line of Lot 354 in Sam Brown, Jr.'s Pennock Subdivision; thence north along said east line of Lot 354 to the south line of Fullerton Avenue; thence west along said south line of Fullerton Avenue to the east line of Lot 350 in Sam Brown, Jr.'s Pennock Subdivision; thence south along said east line of Lot 350 to its intersection with the north line of Lot 1 in Ed G. Uehlein's Resubdivision of Lots 333 to 349 in Sam Brown, Jr.'s Pennock Subdivision, said north line of Lot 1 being the south line of the alley south of Fullerton Avenue; thence west along said south line of the alley south of Fullerton Avenue to the west line of Kedvale Avenue; thence north along said west line of Kedvale Avenue to the south line of Fullerton Avenue; thence west along said south line of Fullerton Avenue to the east line of Lot 306 in Sam Brown, Jr.'s Pennock

Subdivision; thence south along said east line of Lot 306 to its intersection with the north line of Lot 305 in Sam Brown, Jr.'s Pennock Subdivision, said north line being also the south line of the alley south of Fullerton Avenue; thence west along said south line of the alley south of Fullerton Avenue to the east line of Kostner Avenue; thence north along said east line of Kostner Avenue to the south line of Lot 12 in the Owner's Subdivision of Lots 1 to 9, 13 to 16 and 28 to 42 of Block 5 in Keeney & Pemberthy's Addition in the west half of the southeast quarter of Section 27, Township 40 North, Range 13, East of the Third Principal Meridian, said south line of Lot 12 in the Owner's Subdivision being also the north line of the alley north of Fullerton Avenue; thence east along said north line of the alley north of Fullerton Avenue to the west line of Keeler Avenue; thence north along said east line of Keeler Avenue to the south line of Lot 40 in Block 1 in Keeney & Pemberthy's Addition to Pennock, a subdivision of the southwest quarter of the southeast quarter of Section 27, Township 40 North, Range 13, East of the Third Principal Meridian; thence west along said south line of Lot 40 in Block 1 in Keeney & Pemberthy's Addition and along the westerly extension thereof to the east line of Lot 15 in said Block 1 in Keeney & Pemberthy's Addition to Pennock, said east line of Lot 15 being also the west line of the alley west of Keeler Avenue; thence north along said west line of the alley west of Keeler Avenue to the north line of Lot 11 in said Block 1 in Keeney & Pemberthy's Addition to Pennock, said north line of Lot 11 being also the south line of the alley south of Wrightwood Avenue; thence west along said south line of the alley south of Wrightwood Avenue to the west line of Tripp Avenue; thence north along said west line of Tripp Avenue to the south line of Wrightwood Avenue; thence west along said south line of Wrightwood Avenue to the southerly extension of the east line of Lot 12 in William P. Herbert's Resubdivision of Lots 33 to 48 in Alex J. Robert's Subdivision in the west half of the southeast quarter of Section 27, Township 40 North, Range 13, East of the Third Principal Meridian; thence north along said southerly extension and the east line of Lot 12 in William P. Herbert's Resubdivision of Lots 33 to 48 in Alex J. Robert's Subdivision to the north line of said Lot 12, said north line of Lot 12 being also the south line of the alley north of Wrightwood Avenue; thence west along said south line of the alley north of Wrightwood Avenue to the west line of Kildare Avenue; thence north along said west line of Kildare Avenue to the south line of Diversey Avenue; thence west along said south line of Diversey Avenue to the southerly extension of the west line of Lowell Avenue; thence north along said southerly extension and the west line of Lowell Avenue to the westerly extension of the south line of Lot 15 in Block 3 in J. E. White's Subdivision in the south half of the south half of the northeast quarter of Section 27, Township 40 North, Range 13. East of the Third Principal Meridian, said south line of Lot 15 in Block 3 in

J E. White's Subdivision being also the north line of the alley north of Diversey Avenue; thence east along said north line of the alley north of Diversey Avenue to the west line of Tripp Avenue; thence north along said west line of Tripp Avenue to the south line of George Street; thence west along said south line of George Street to the southerly extension of the west line of Kenosha Avenue; thence north along said southerly extension of the west line of Kenosha Avenue and the northerly extension thereof to the north line of Wellington Avenue; thence east along said north line of Wellington Avenue to the east line of Lot 60 in W O. Olsen's Resubdivision of Block 7, part of Block 6 and vacated streets and alleys in Cushing's Subdivision in the west half of the northeast quarter of Section 27, Township 40 North, Range 13, East of the Third Principal Meridian, said east line of Lot 60 in W O. Olsen's Resubdivision being also the west line of an alley; thence north along said east line of Lot 60 in W. O. Olsen's Resubdivision and the northerly extension thereof to the northeasterly line of Lot 4 in Nelson Court Apartments Resubdivision of Lots 1 to 8 together with part of vacated streets and alleys adjacent to Lots 18 to 39 in W. O Olsen's Resubdivision in the west half of the northeast quarter of Section 27, Township 40 North, Range 13, East of the Third Principal Meridian; thence northwesterly along said northeasterly line of Lot 4 in Nelson Court Apartments Resubdivision and along the northeasterly line of Lot 5 in said Nelson Court Apartments Resubdivision to the north line of said Lot 5, thence west along said north line of Lot 5 in Nelson Court Apartments Resubdivision to the northeasterly line of Lot 6 in said Nelson Court Apartments Resubdivision, said northeasterly line of Lot 6 measuring 72.53 feet; thence northwesterly along said northeasterly line of Lot 6 in Nelson Court Apartments Resubdivision and along the easterly most easterly line of Lot 7, said easterly line measuring 39.02 feet, to a north line of said Lot 7, said north line measuring 32.87 feet; thence west along said north line of said Lot 7, measuring 32.87 feet, to an east line of said Lot 7, said east line of Lot 7 measuring 95.00 feet; thence north along said east line of said Lot 7, measuring 95.00 feet, to the south line of Barry Avenue; thence west along said south line of Barry Avenue to the point of beginning on the west line of Lowell Avenue.

Excepting from the forgoing that part of Section 3 in Township 39 North, Range 13, East of the Third Principal Meridian bounded and described as follows:

beginning at the point of intersection of the west line of Karlov Avenue with the westerly extension of the north line of Le Moyne Street and running; thence east along said westerly extension and the north line of Le Moyne Street to the east line of Lot 28 in Block 1 of North Avenue Subdivision, a subdivision of the northeast quarter of the northeast quarter of the northeast quarter of Section 3, Township 39 North, Range 13, East of the Third Principal Meridian, said east line of Lot 28 in North Avenue Subdivision being also the west line of the alley west of Pulaski Road; thence north along said west line of the alley west of Pulaski Road to the north line of Lot 12 in said Block 1 of North Avenue Subdivision, said north line of Lot 12 being also the south line of the alley south of North Avenue; thence west along said south line of the alley south of North Avenue to the east line of Lot 12 in Block 2 in North Avenue Subdivision, a subdivision in the northeast quarter of the northeast quarter of the northeast quarter of Section 3, Township 39 North, Range 13, East of the Third Principal Meridian, said east line of Lot 12 in Block 2 in North Avenue Subdivision being also the west line of the alley west of Keystone Avenue; thence south along said west line of the alley west of Keystone Avenue to the south line of the north 9.00 feet of Lot 14 in said Block 2 in North Avenue Subdivision; thence west along said south line of the north 9.00 feet of Lot 14 in said Block 2 in North Avenue Subdivision to the east line of Karlov Avenue; thence north along said east line of Karlov Avenue to the easterly extension of the north line of Lot 45 in Davenport's Subdivision in the northeast quarter of Section 3, Township 39 North, Range 13, East of the Third Principal Meridian, said north line of Lot 45 in Davenport's Subdivision being also the south line of the alley south of North Avenue to the east line of Tripp Avenue; thence west long said easterly extension and along the south line of the alley south of North Avenue to the east line of Tripp Avenue; thence south along said east line of Tripp Avenue to the south line of Lot 118 in Davenport's Subdivision, a subdivision of the east half of the northwest quarter of the northeast quarter and of the west half of the northeast quarter of the northeast quarter of Section 3, Township 39 North, Range 13, East of the Third Principal Meridian, said south line of Lot 118 being also the north line of the alley north of Grand Avenue; thence east along said north line of the alley north of Grand Avenue and along the easterly extension thereof to the west line of Lots 115 and 116 in Davenport's Subdivision, said west line of Lots 115 and 116 being also the east line of the alley east of Tripp Avenue; thence south along said east line of the alley east of Tripp Avenue to the southwesterly line of Lot 116 in Davenport's Subdivision, said southwesterly line of Lot 116 being also the northeasterly line of the alley north of Grand Avenue; thence southeasterly along said northeasterly line of the alley north of Grand Avenue and along the southeasterly extension thereof to the east line of Keeler Avenue; thence south along said east line of Keeler Avenue to the south line of Lot 98 in Davenport's Subdivision, said south line of Lot 98 being also the north line of the alley north of Grand Avenue; thence east along said north line of the alley north of Grand Avenue and along the easterly extension thereof to the west line of Lots 95 and 96 in Davenport's Subdivision, said west line of Lots 95 and 96 being also the east line of the alley east of Keeler Avenue, thence

south along said east line of the alley east of Keeler Avenue to the southwesterly line of Lot 96 in Davenport's Subdivision, said southwesterly line of Lot 96 being also the northeasterly line of the alley north of Grand Avenue; thence southeasterly along said northeasterly line of the alley north of Grand Avenue and along the southeasterly extension thereof to the east line of Kedvale Avenue, thence south along said east line of Kedvale Avenue to the south line of Lot 65 in Davenport's Subdivision, said south line of Lot 65 being also the north line of the alley north of Grand Avenue; thence east along said north line of the alley north of Grand Avenue and along the easterly extension thereof to the west line of Lots 62 and 63 in Davenport's Subdivision, said west line of Lots 62 and 63 being also the east line of the alley east of Kedvale Avenue; thence south along said east line of the alley east of Kedvale Avenue to the southwesterly line of Lot 63 in Davenport's Subdivision, said southwesterly line of Lot 63 being also the northeasterly line of the alley north of Grand Avenue; thence southeasterly along said northeasterly line of the alley north of Grand Avenue to the west line of Karlov Avenue; thence north along said west line of Karlov Avenue to the point of beginning, all in the City of Chicago, Cook County, Illinois.

Exhibit "B"

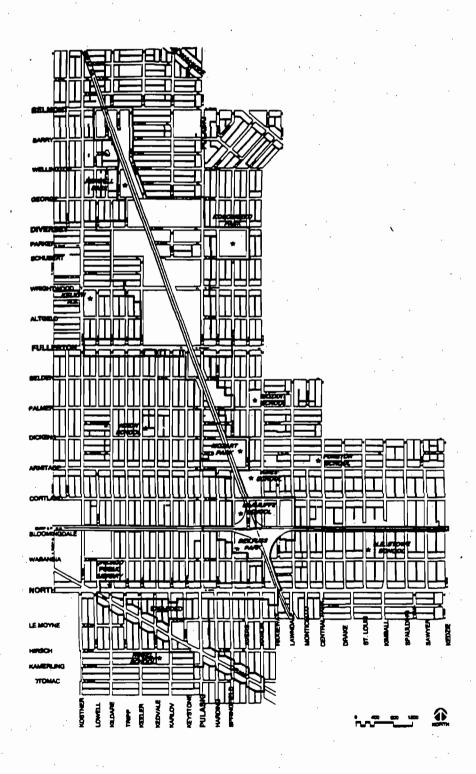
Pulaski Corridor.

Street Boundaries Of The Area.

The area is generally linear in shape and parallels the former Chicago, Milwaukee, St Paul and Pacific (C M.S.P & P) Railroad right-of-way between West Belmont and West North Avenues along its north/south axis There also are several linear corridors extending from the main spine. The corridors are aligned along the following arterial streets. West Fullerton Avenue, between North Springfield Avenue and North Kostner Avenue; West North Avenue, between North Lowell Avenue and North Ridgeway Avenue, and West Grand Avenue, between North Hamlin Avenue and North Lowell Avenue

Exhibit "C".

## Boundary Map.



# ADOPTION OF TAX INCREMENT FINANCING FOR PULASKI CORRIDOR REDEVELOPMENT PROJECT AREA.

The Committee on Finance submitted the following report:

CHICAGO, June 9, 1999.

To the President and Members of the City Council:

Your Committee on Finance, having had under consideration an ordinance authorizing adoption of tax increment allocation financing for the Pulaski Corridor Redevelopment Project Area, having had the same under advisement, begs leave to report and recommend that your Honorable Body Pass the proposed ordinance transmitted herewith.

This recommendation was concurred in by a viva voce vote of the members of the committee.

Respectfully submitted,

(Signed) EDWARD M. BURKE, Chairman.

On motion of Alderman Burke, the said proposed ordinance transmitted with the foregoing committee report was *Passed* by yeas and nays as follows:

Yeas -- Aldermen Granato, Haithcock, Preckwinkle, Hairston, Dixon, Beale, Pope, Balcer, Frias, Olivo, Burke, Thomas, Peterson, Murphy, Rugai, Troutman, DeVille, Munoz, Zalewski, Chandler, Solis, Ocasio, Burnett, E. Smith, Carothers, Wojcik, Suarez, Matlak, Mell, Austin, Colom, Banks, Giles, Allen, Doherty, Natarus, Daley, Shiller, Schulter, M. Smith, Moore, Stone -- 42.

Nays -- None.

Alderman Rugai moved to reconsider the foregoing vote. The motion was lost.

The following is said ordinance as passed:

WHEREAS, It is desirable and in the best interest of the citizens of the City of Chicago, Illinois (the "City") for the City to implement tax increment allocation financing ("Tax Increment Allocation Financing") pursuant to the Illinois Tax Increment Allocation Redevelopment Act, 65 ILCS 5/11-74.4-1, et. seq. (1996 State Bar Edition), as amended (the "Act"), for a proposed redevelopment project area to be known as The Pulaski Corridor Redevelopment Project Area (the "Area") described in Section 2 of this ordinance, to be redeveloped pursuant to a proposed redevelopment plan and project (the "Plan"); and

WHEREAS, The Community Development Commission of the City has forwarded to the City Council of the City ("City Council") a copy of its Resolution 99-CDC-55, recommending to the City Council the adoption of Tax Increment Allocation Financing for the Area, among other things; and

WHEREAS, As required by the Act, the City has heretofore approved the Plan, which was identified in An Ordinance Of The City Of Chicago, Illinois, Approving A Redevelopment Plan For The Pulaski Corridor Redevelopment Project Area and has heretofore designated the Area as a redevelopment project area by passage of An Ordinance Of The City Of Chicago, Illinois, Designating The Pulaski Corridor Redevelopment Project Area A Redevelopment Project Area Pursuant To The Tax Increment Allocation Redevelopment Act and has otherwise complied with all other conditions precedent required by the Act; now, therefore,

Be It Ordained by the City Council of the City of Chicago:

SECTION 1. Recitals. The above recitals are incorporated herein and made a part hereof.

SECTION 2. Tax Increment Allocation Financing Adopted. Tax Increment Allocation Financing is hereby adopted pursuant to Section 5/11-74.4-8 of the Act to finance redevelopment project costs as defined in the Act and as set forth in the Plan within the Area legally described in Exhibit A attached hereto and incorporated herein. The street location (as near as practicable) for the Area is described in Exhibit B attached hereto and incorporated herein. The map of the Area is depicted in Exhibit C attached hereto and incorporated herein.

SECTION 3. Allocation Of Ad Valorem Taxes. Pursuant to the Act, the ad valorem taxes, if any, arising from the levies upon taxable real property in the Area by taxing districts and tax rates determined in the manner provided in Section 5/11-74.4-9(c) of the Act each year after the effective date of this

ordinance until redevelopment project costs and all municipal obligations financing redevelopment project costs incurred under the Act have been paid, shall be divided as follows:

- a that portion of taxes levied upon each taxable lot, block, tract or parcel of real property which is attributable to the lower of the current equalized assessed value or the initial equalized assessed value of each such taxable lot, block, tract or parcel of real property in the Area shall be allocated to, and when collected, shall be paid by the county collector to the respective affected taxing districts in the manner required by law in the absence of the adoption of Tax Increment Allocation Financing, and
- b. that portion, if any, of such taxes which is attributable to the increase in the current equalized assessed valuation of each taxable lot, block, tract or parcel of real property in the Area over and above the initial equalized assessed value of each property in the Area shall be allocated to, and when collected, shall be paid to the City treasurer who shall deposit said taxes into a special fund, hereby created, and designated "The Pulaski Corridor Redevelopment Project Area Special Tax Allocation Fund" of the City for the purpose of paying redevelopment project costs and obligations incurred in the payment thereof
- SECTION 4. Invalidity Of Any Section. If any provision of this ordinance shall be held to be invalid or unenforceable for any reason, the invalidity or unenforceability of such provision shall not affect any of the remaining provisions of this ordinance
- SECTION 5. Superseder All ordinances, resolutions, motions or orders in conflict with this ordinance are hereby repealed to the extend of such conflict
- SECTION 6 Effective Date This ordinance shall be in full force and effect immediately upon its passage.

[Exhibit "C" referred to in this ordinance printed on page 3885 of this Journal.]

Exhibits "A" and "B" referred to in this ordinance read as follows.

#### Exhibit "A".

### Pulaski Corridor Tax Increment Financing District.

All that part of Sections 26, 27, 34 and 35 in Township 40 North, Range 13, East of the Third Principal Meridian together with that part of Sections 2 and 3 in Township 39 North, Range 13, East of the Third Principal Meridian bounded and described as follows:

beginning at the point of intersection of the west line of Lowell Avenue with the south line of Barry Avenue and running; thence north along said west line of Lowell Avenue to the north line of Belmont Avenue; thence east along said north line of Belmont Avenue to the northerly extension of the east line of Tripp Avenue; thence south along said east line of Tripp Avenue to its intersection with the northeasterly line of Kearsarge Avenue; thence southeasterly along said northeasterly line of Kearsarge Avenue to the north line of George Street; thence east along said north line of George Street to the east line of Pulaski Road; thence south along said east line of Pulaski Road to the north line of Diversey Avenue; thence east along said north line of Diversey Avenue to the northerly extension of the east line of Avers Avenue; thence south along said east line of Avers Avenue to the south line of Schubert Avenue; thence west along said south line of Schubert Avenue to the west line of Harding Avenue; thence north along said west line of Harding Avenue to the north line of Lot 1 in F. S. Kunkel & Co.'s Resubdivision of Lots 28 to 44 of Block 2 in Pennock's a subdivision in the west half of the southwest quarter of Section 26, Township 40 North, Range 13 East of the Third Principal Meridian, said north line of Lot 1 in F. S. Kunkel & Co.'s Resubdivision being also the south line of the alley south of Diversey Avenue: thence west along said north line of Lot 1 in F. S. Kunkel & Co.'s Resubdivision to the west line thereof, said west line of Lot 1 in F. S. Kunkel & Co.'s Resubdivision being also the east line of the alley east of Pulaski Road; thence south along said east line of the alley east of Pulaski Road to the north line of Lot 22 in Block 19 in Pennock, a subdivision in the west half of the southwest quarter of Section 26, Township 40 North, Range 13 East of the Third Principal Meridian, said north line of Lot 22 being also the south line of the alley north of Wrightwood Avenue; thence west along said south line of the alley north of Wrightwood Avenue to the east line of the west 12 feet of Lot 23 in said Block 19 in Pennock; thence south along said east line of the west 12 feet of Lot 23 in said Block 19 in Pennock, and along the southerly extension thereof to the south line of Wrightwood Avenue; thence west along said south line of Wrightwood Avenue to the east line of the west 10 feet of Lot 6 in Block 20 in Pennock, aforesaid; thence south along said

east line of the west 10 feet of Lot 6 in Block 20 in Pennock to the south line of said Lot 6, said south line of Lot 6 being also the north line of the alley south of Wrightwood Avenue; thence east along said north line of the alley south of Wrightwood Avenue to the northerly extension of the west line of Lots 28 through 44, inclusive, in said Block 20 in Pennock, said west line of Lots 28 through 44, inclusive, in Block 20 in Pennock being also the east line of the alley east of Pulaski Road; thence south along said east line of the alley east of Pulaski Road to the south line of Lot 17 in Block 39 in Pennock, said south line of Lot 17 in Block 39 in Pennock being also the north line of the alley north of Fullerton Avenue; thence east along said north line of the alley north of Fullerton Avenue to the west line of Springfield Avenue; thence south along said west line of Springfield Avenue to the north line of Lot 1 in Haverkampf & Pop's Resubdivision of Lots 28 to 44 in Block 1 in C. Billings' Subdivision in the west half of the northwest quarter of Section 35, Township 40 North, Range 13, East of the Third Principal Meridian, said north line of Lot 1 in Haverkampf & Pop's Resubdivision being also the south line of the alley south of Fullerton Avenue; thence west along said north line and along said south line of the alley south of Fullerton Avenue to the west line of Lot 1 in Haverkampf & Pop's Resubdivision of Lots 28 to 44 in Block 2 in C. Billings' Subdivision in the west half of the northwest quarter of Section 35, Township 40 North, Range 13, East of the Third Principal Meridian, said west line of Lot 1 in Haverkampf & Pop's Resubdivision being also the east line of the alley east of Pulaski Road; thence south along said east line of the alley east of Pulaski Road to the north line of Belden Avenue; thence east along said north line of Belden Avenue to the northerly extension of the west line of Lot 12 in Block 3 in C. Billings' Subdivision in the west half of the northwest quarter of Section 35, Township 40 North, Range 13 East of the Third Principal Meridian; thence south along said northerly extension and the west line of Lot 12 in Block 3 in C. Billings' Subdivision to the south line of said Lot 12, said south line of Lot 12 being also the north line of the alley south of Belden Avenue; thence east along said north line of the alley south of Belden Avenue to the west line of Lot 5 in Ellison's Subdivision in the west half of the northwest quarter of Section 35, Township 40 North, Range 13 East of the Third Principal Meridian, said west line of Lot 5 in Ellison's Subdivision being also the east line of the alley west of Springfield Avenue; thence south along said east line of the alley west of Springfield Avenue to the south line of Lot 5 in Neeros & Knudson's Subdivision in the west half of the northwest quarter of Section 35, Township 40 North, Range 13, East of the Third Principal Meridian; thence east along said south line of Lot 5 in Neeros & Knudson's Subdivision to the centerline of Springfield Avenue; thence south along said centerline of Springfield Avenue to the south line of Palmer Street; thence west along said south line of Palmer Street to the east line of Lot 1 in Block 3 in J. Costello's Subdivision of the northwest quarter of the southwest quarter of the northwest quarter of Section 35, Township 40

North, Range 13, East of the Third Principal Meridian, thence south along said east line of Lot 1 in Block 3 in J. Costello's Subdivision to the south line of said Lot 1, said south line of Lot 1 being also the north line of the alley south of Palmer Street; thence east along said north line of the alley south of Palmer Street to the west line of Lots 8 through 18, inclusive, in said Block 3 in J. Costello's Subdivision, said west line of Lots 8 through 18, inclusive, in said Block 3 in J. Costello's Subdivision being also the east line of the alley west of Springfield Avenue; thence south along said east line of the alley west of Springfield Avenue to the north line of Lot 9 in Erb's Subdivision in the west half of the northwest quarter of Section 35, Township 40 North, Range 13, East of the Third Principal Meridian; thence west along said north line of Lot 9 in Erb's Subdivision to the westerly line of said Lot 9, thence southeasterly along said westerly line of said Lot 9 and along the westerly line of Lots 10 through 13, inclusive, to the north line of Dickens Avenue; thence west along said north line of Dickens Avenue to the east line of Avers Avenue, thence south along said east line of Avers Avenue to the south line of Armitage Avenue; thence west along said south line of Armitage Avenue to the northeasterly line of the Chicago, Milwaukee, St. Paul and Pacific Railroad Company right-of-way; thence southeasterly along said northeasterly line of the Chicago, Milwaukee, St. Paul and Pacific Railroad Company right-of-way to the north line of Cortland Street, thence east along said north line of Cortland Street to east line of Lawndale Avenue; thence south along said east line of Lawndale Avenue to the north line of the Chicago, Milwaukee, St. Paul and Pacific Railroad Company right-of-way; thence east along said north line of the Chicago, Milwaukee, St Paul and Pacific Railroad Company right-of-way to the centerline of Kedzie Avenue; thence south along said centerline of Kedzie Avenue to the south line of the Chicago, Milwaukee, St. Paul and Pacific Railroad Company right-of-way; thence west along said south line of the Chicago, Milwaukee, St Paul and Pacific Railroad Company right-of-way to the east line of Lawndale Avenue, thence south along said east line of Lawndale Avenue to the easterly extension of the south line of Lot 8 in Block 3 in the subdivision of the southeast quarter of the southwest quarter of Section 35, Township 40 North, Range 13, East of the Third Principal Meridian; thence west along said easterly extension and the south line of Lot 8 in Block 3 in the subdivision of the southeast quarter of the southwest quarter and along the westerly extension thereof to the east line of Lot 39 in said subdivision of the southeast quarter of the southwest quarter, said east line of Lot 39 being also the west line of the alley east of Ridgeway Avenue, thence north along said west line of the alley east of Ridgeway Avenue to the north line of aforesaid Lot 39, thence west along said north line of Lot 39 to the east line of Ridgeway Avenue; thence north along said east line of Ridgeway Avenue to the easterly line of the Chicago, Milwaukee, St. Paul and Pacific Railroad Company right-of-way, thence southwesterly and southeasterly along said

easterly line of the Chicago, Milwaukee, St Paul and Pacific Railroad Company right-of-way to the south line of North Avenue; thence west along said south line of North Avenue to the east line of Ridgeway Avenue, thence south along said east line of Ridgeway Avenue to the easterly extension of the south line of Lot 16 in Block 5 in Beebe's Subdivision of the east half of the northwest quarter of Section 2, Township 39 North, Range 13 East of the Third Principal Meridian, thence west along said easterly extension and the south line of Lot 16 in Block 5 in Beebe's Subdivision and along the westerly extension thereof to the east line of Lot 41 in said Block 5 in Beebe's Subdivision, said east line of Lot 41 being also the west line of the alley east of Hamlin Avenue; thence north along said west line of the alley east of Hamlin Avenue to the north line of Lot 45 in said Block 3 in Beebe's Subdivision, said north line of Lot 45 being also the south line of the alley south of North Avenue, thence west along said south line of the alley south of North Avenue to the northwesterly line of Lot 47 in Block 1 in Hosmer & Mackey's Subdivision in the west half of the northwest quarter of Section 2. Township 39 North, Range 13, East of the Third Principal Meridian; thence southwest along said northwesterly line of Lot 47 in Block 1 in Hosmer & Mackey's Subdivision to the west line of said Lot 47, said west line of Lot 47 being also the east line of the alley east of Pulaski Road; thence south along said east line of the alley east of Pulaski Road to the southwesterly line of Lot 38 in Block 2 in said Hosmer & Mackey's Subdivision, said southwesterly line of Lot 38 being also the northwesterly line of the alley northwest of Grand Avenue, thence southeasterly along said northwesterly line of the alley northwest of Grand Avenue and along the southeasterly extension thereof to the east line of Harding Avenue, thence south along said east line of Harding Avenue to the south line of Lot 4 in Block 3 in said Hosmer & Mackey's Subdivision; thence east along said south line of Lot 4 in Block 3 in Hosmer & Mackey's Subdivision and along the easterly extension thereof to the southwesterly line of Lot 17 in said Block 3 in Hosmer & Mackey's Subdivision; thence southeasterly along said southwesterly line of Lot 17 in said Block 3 in Hosmer & Mackey's Subdivision and along the southeasterly extension thereof to the east line of Springfield Avenue, thence south along said east line of Springfield Avenue to the south line of Lot 11 in Block 8 in said Hosmer & Mackey's Subdivision, thence east along said south line of Lot 11 in Block 8 in said Hosmer & Mackey's Subdivision and along the easterly extension thereof to the west line of Lot 24 in said Block 8 in Hosmer & Mackey's Subdivision, thence south along said west line of Lot 24 in said Block 8 in Hosmer & Mackey's Subdivision to the southwesterly line thereof; thence southeasterly along said southwesterly line of Lot 24 in said Block 8 in Hosmer & Mackey's Subdivision and along the southeasterly extension thereof to the east line of Avers Avenue, thence south along said east line of Avers Avenue to the south line of Lot 19 in Block 9 in said Hosmer & Mackey's Subdivision, thence east along said south line of Lot 19 in Block 9

in Hosmer & Mackey's Subdivision and along the easterly extension thereof to the southwesterly line of Lot 32 in said Block 9 in Hosmer & Mackey's Subdivision, thence southeasterly along said southwesterly line of Lot 32 in said Block 9 in Hosmer & Mackey's Subdivision and along the southeasterly extension thereof to the east line of Hamlin Avenue; thence south along said east line of Hamlin Avenue to the easterly extension of the north line of Lot 12 in Block 6 in Thomas J. Diven's Subdivision in the west half of the northwest quarter of Section 2, Township 39 North, Range 13 East of the Third Principal Meridian; thence west along said easterly extension and the north line of Lot 12 in Block 6 in Thomas J. Diven's Subdivision and along the westerly extension thereof to the east line of Lot 43 in said Block 6 in Thomas J. Diven's Subdivision; thence north along said east line of Lot 43 in said Block 6 in Thomas J. Diven's Subdivision to the northeasterly line thereof, thence northwesterly along said northeasterly line of Lot 43 and along the northeasterly line of Lot 44 in said Block 6 in Thomas J. Diven's Subdivision and along the northwesterly extension thereof to the west line of Avers Avenue; thence north along said west line of Avers Avenue to the north line of Lot 12 in Block 5 in said Thomas J. Diven's Subdivision; thence west along said north line of Lot 12 in Block 5 in Thomas J. Diven's Subdivision and along the westerly extension thereof to the east line of Lot 57 in said Block 5 in Thomas J Diven's Subdivision, thence north along said east line of Lot 57 in said Block 5 in Thomas J. Diven's Subdivision to the northeasterly line thereof; thence northwesterly along said northeasterly line of Lot 57 in said Block 5 in Thomas J. Diven's Subdivision and along the northeasterly line of Lot 58 in said Block 5 and along the northwesterly extension thereof to the west line of Springfield Avenue; thence north along said west line of Springfield Avenue to the north line of Lot 4 in the resubdivision of Lots 12 to 16 in Block 1 in Thomas J. Diven's Subdivision; thence west along said north line of Lot 4 in the resubdivision of Lots 12 to 16 in Block 1 in Thomas J. Diven's Subdivision and along the westerly extension thereof to the east line of Lot 21 in Block 1 in Thomas J Diven's Subdivision; thence north along said east line of Lot 21 in Block 1 in Thomas J. Diven's Subdivision to the northeasterly line of Lot 22; thence northwesterly along said northeasterly line of Lot 22 in Block 1 in Thomas J. Diven's Subdivision and along the northeasterly line of Lot 23 in said Block 1 and along the northwesterly extension thereof to the west line of Harding Avenue; thence north along said west line of Harding Avenue to the north line of Lot 1 in the resubdivision of Lots 12 to 15 in Block 2 in Thomas J. Diven's Subdivision, thence west along said north line of Lot 1 in the resubdivision of Lots 12 to 15 in Block 2 in Thomas J. Diven's Subdivision and along the westerly extension thereof to the east line of Lot 35 in Block 2 in Thomas J. Diven's Subdivision; thence north along said east line of Lot 35 in Block 2 in Thomas J Diven's Subdivision to the northeasterly line of Lot 36; thence northwesterly along said northeasterly line of Lot 36 in Block 2 in Thomas J.

Diven's Subdivision and along the northeasterly line of Lot 37 in said Block 2 to the east line of Pulaski Road, thence south along said east line of Pulaski Road to the easterly extension of the south line of Kamerling Avenue, thence west along said easterly extension and the south line of Kamerling Avenue to the southerly extension of the east line of Lot 46 in Block 1 in Demarest & Kamerling's Grand Avenue Subdivision in the east half of the northeast quarter of Section 3, Township 39 North, Range 13 East of the Third Principal Meridian, said east line of Lot 46 in Block 1 in Demarest & Kamerling's Grand Avenue Subdivision being also the west line of the alley west of Pulaski Road; thence north along said southerly extension and the west line of the alley west of Pulaski Road to the south line of Hirsch Street; thence west along said south line of Hirsch Street to the west line of Karlov Avenue; thence north along said west line of Karlov Avenue to the north line of Lot 365 in Davenport's Subdivision, a subdivision in the northeast quarter of Section 3, Township 39 North, Range 13, East of the Third Principal Meridian, said north line of Lot 365 being also the south line of the alley south of Grand Avenue; thence west along said south line of the alley south of Grand Avenue to the east line of Lots 351 and 352 in Davenport's Subdivision, said east line of said Lots 351 and 352 being also the west line of the alley west of Karlov Avenue; thence north along said west line of the alley west of Karlov Avenue to the northeasterly line of Lot 351 in Davenport's Subdivision, said northeasterly line of Lot 351 being also the southwesterly line of the alley south of Grand Avenue, thence northwesterly along said southwesterly line of the alley south of Grand Avenue and along the northwesterly extension thereof to the west line of Kedvale Avenue; thence north along said west line of Kedvale Avenue to the north line of Lot 349 in Davenport's Subdivision, said north line of Lot 349 being also the south line of the alley south of Grand Avenue; thence west along said south line of the alley south of Grand Avenue to its intersection with the east line of Lot 319 in Davenport's Subdivision, said east line of Lot 319 being also the west line of the alley east of Keeler Avenue; thence north along said west line of the alley east of Keeler Avenue to the northeasterly line of Lot 319 in Davenport's Subdivision, said northeasterly line of Lot 319 being also the southwesterly line of the alley south of Grand Avenue, thence northwesterly along the southwesterly line of the alley south of Grand Avenue and along the northwesterly extension thereof to the west line of Keeler Avenue; thence north along said west line of Keeler Avenue to the north line of Lot 317 in Davenport's Subdivision, said north line of Lot 317 being also the south line of the alley south of Grand Avenue; thence west along said south line of the

alley south of Grand Avenue to its intersection with the east line of Lot 272 in Davenport's Subdivision, said east line of Lot 272 being also the west line of the alley east of Tripp Avenue; thence north along said west line of the alley east of Tripp Avenue to the northeasterly line of Lot 271 in Davenport's Subdivision, said northeasterly line of Lot 271 being also the southwesterly line of the alley south of Grand Avenue; thence northwesterly along said southwesterly line of the alley south of Grand Avenue to the west line of Tripp Avenue; thence north along said west line of Tripp Avenue to the north line of Lot 269 in Davenport's Subdivision, said north line of Lot 269 being also the south line of the alley south of Grand Avenue; thence west along said south line of the alley south of Grand Avenue to its intersection with the northeasterly line of Lot 213 in Davenport's Subdivision, said northeasterly line of Lot 213 being also the southwesterly line of the alley south of Grand Avenue; thence northwesterly along said southwesterly line of the alley south of Grand Avenue to the west line of Kildare Avenue; thence north along said west line of Kildare Avenue to the north line of Lot 20 in William H Hintze's Subdivision, a subdivision in the west half of the northeast quarter of Section 3, Township 39 North, Range 13 East of the Third Principal Meridian, said north line of Lot 20 being also the south line of the alley south of Grand Avenue; thence west along said south line of the alley south of Grand Avenue to its intersection with the east line of Lot 50 in William H. Hintze's Subdivision, said east line of Lot 50 being also the west line of the alley west of Kildare Avenue; thence north along said west line of the alley west of Kildare Avenue to the northeasterly line of Lot 51 in William H. Hintze's Subdivision, said northeasterly line of Lot 51 being also the southwesterly line of the alley south of Grand Avenue, thence northwesterly along said southwesterly line of the alley south of Grand Avenue to the east line of Kolin Avenue; thence north along said east line of Kolin Avenue to the westerly extension of the north line of North Avenue; thence east along said westerly extension of the north line of North Avenue to the southerly extension of the east line of Lowell Avenue; thence north along said southerly extension and the east line of Lowell Avenue to the south line of Lot 17 in Block 31 of Garfield's Subdivision, a subdivision of the southeast quarter of Section 34, Township 40 North, Range 13, East of the Third Principal Meridian, said south line of Lot 17 being also the north line of the alley north of North Avenue; thence east along said north line of the alley north of North Avenue to the east line of Pulaski Road, thence south along said east line of Pulaski Road to the centerline of the vacated alley north of North Avenue; thence east along said centerline of the vacated alley north of North Avenue to the east line of said vacated alley north of North Avenue; thence north along said east line of the vacated alley north of North Avenue to the north line of the alley north of North Avenue; thence east along said north line of the alley north of North Avenue to the east line of Harding Avenue; thence south along said east line of Harding Avenue to the south line of Lot 19 in Strobridge's

Resubdivision of Lots 1, 4, 5 and 8 in Block 3 and Lots 2 and 3 in Block 4 of Hagen & Brown's Addition to the City of Chicago, a subdivision in the southwest quarter of Section 35, Township 40 North, Range 13 East of the Third Principal Meridian; thence east along said south line of Lot 19 to its intersection with the west line of Springfield Avenue, thence north along said west line of Springfield Avenue to its intersection with the south line of Lot 16 in Leo Fox's Subdivision of Lots 7 and 10 of Block 4 of Hagen & Brown's Addition to the City of Chicago, said south line of Lot 16 being also the north line of the alley north of North Avenue; thence east along said north line of the alley north of North Avenue to the west line of Hamlin Avenue; thence north along said west line of Hamlin Avenue to the south line of Wabansia Avenue; thence west along said south line of Wabansia Avenue to the west line of Avers Avenue, thence north along said west line of Avers Avenue to the south line of Lot 7 in Hagen & Brown's Addition to the City of Chicago; thence west along said south line of Lot 7 to its intersection with the west line of Springfield Avenue, thence north along said west line of Springfield Avenue to the north line of Lot 1 of Geo. E. Dorr's Resubdivision of Lots 5, 6 and 8 of Block 2 of Hagen & Brown's Addition to the City of Chicago; thence west along said north line of Lot 1 to its intersection with the east line of Lot 11 in the resubdivision of Lots 1 and 4 of Block 2 of Hagen & Brown's Addition to the City of Chicago, said east line of Lot 11 being the west line of the alley west of Springfield Avenue, thence north along said west line of the alley west of Springfield Avenue to the north line of Lot 12 in the resubdivision of Lots 1 and 4 of Block 2 of Hagen & Brown's Addition to the City of Chicago, said north line of Lot 12 being the south line of the alley south of Bloomingdale Avenue; thence west along said south line of the alley south of Bloomingdale Avenue to its intersection with the west line of Harding Avenue, thence north along said west line of Harding Avenue to the south line of the Chicago, Milwaukee, St. Paul and Pacific Railroad Company right-of-way, thence west along said Chicago, Milwaukee, St. Paul and Pacific Railroad Company right-of-way to the centerline of Pulaski Road; thence north along said centerline of Pulaski Road to the north line of the Chicago, Milwaukee, St. Paul and Pacific Railroad Company right-of-way; thence east along said north line of the Chicago, Milwaukee, St. Paul and Pacific Railroad Company right-of-way to the west line of Springfield Avenue; thence north along said west line of Springfield Avenue to the south line of Cortland Street, thence west along said south line of Cortland Street to its intersection with the east line of Lot 1 in Block 3 of Robert F. Summer's Subdivision in the west half of the southwest quarter of Section 35, Township 40 North, Range 13, East of the Third Principal Meridian, said east line of Lot 1 being the west line of the alley west of Springfield Avenue, thence north along said west line of the alley west of Springfield Avenue to its intersection with the south line of Lot 11 in Block 2 of Robert F. Summer's Subdivision as extended west to the west line of said alley; thence east along said south line of Lot 11 in Block

2 of Robert F. Summer's Subdivision to the west line of Springfield Avenue; thence north along said west line of Springfield Avenue to the north line of said Lot 11 in Block 2 of Robert F. Summer's Subdivision, said north line of Lot 11 being also the south line of the alley south of Armitage Avenue; thence west along said south line of the alley south of Armitage Avenue to the west line of Harding Avenue; thence north along said west line of Harding Avenue to the south line of Armitage Avenue; thence west along said south line of Armitage Avenue to the west line of Pulaski Road; thence north along said west line of Pulaski Road to the westerly extension of the south line of Lot 5 in the subdivision of Lots 55 to 59, both inclusive, in Price & Moss' Subdivision in the west half of the northwest quarter of Section 35, Township 40 North, Range 13, East of the Third Principal Meridian; thence east along said westerly extension and the south line of Lot 5 in the subdivision of Lots 55 to 59, both inclusive, in Price & Moss' Subdivision to the east line thereof; thence north along said east line of Lot 5 in the subdivision of Lots 55 to 59, both inclusive, in Price & Moss' Subdivision to the north line thereof; thence west along said north line of Lot 5 in the subdivision of Lots 55 to 59, both inclusive, in Price & Moss' Subdivision and along the westerly extension thereof to the west line of Pulaski Road; thence north along said west line of Pulaski Road to the south line of Palmer Street; thence west along said south line of Palmer Street to its intersection with the east line as extended south of Lot 25 in Block 51 of Keene's Addition to Paiwanic, a subdivision in the northeast quarter of Section 34, Township 40 North, Range 13, East of the Third Principal Meridian, said east line of Lot 25 being also the west line of the alley west of Pulaski Road; thence north along said west line of the alley west of Pulaski Road to the south line of Belden Avenue; thence west along said south line of Belden Avenue to the west line of Keystone Avenue; thence north along said west line of Keystone Avenue to the north line of Lot 397 in Sam Brown, Jr.'s Paiwanic Subdivision, a subdivision in the northeast quarter of Section 34, Township 40 North, Range 13, East of the Third Principal Meridian, said north line of Lot 397 being the south line of the alley south of Fullerton Avenue; thence west along said south line of the alley south of Fullerton Avenue to its intersection with the west line of Lot 2 in Block 41 in Paiwanic's Subdivision; thence north along said west line of Lot 2 to the south line of Fullerton Avenue; thence west along said south line of Fullerton Avenue to the east line of Lot 6 in Block 41 in Pennock's Subdivision; thence south along said east line of Lot 6 to its intersection with the north line of Lot 1 in the resubdivision of Lots 386 to 393 in Sam Brown, Jr.'s Pennock Subdivision, said north line of Lot 1 being the south line of the alley south of Fullerton Avenue; thence west along said south line of the alley south of Fullerton Avenue to its intersection with the east line of Lot 354 in Sam Brown, Jr.'s Pennock Subdivision; thence north along said east line of Lot 354 to the south line of Fullerton Avenue; thence west along said south line of Fullerton Avenue to the east line of Lot 350 in Sam Brown, Jr.'s

Pennock Subdivision; thence south along said east line of Lot 350 to its intersection with the north line of Lot 1 in Ed G Uehlein's Resubdivision of Lots 333 to 349 in Sam Brown, Jr.'s Pennock Subdivision, said north line of Lot 1 being the south line of the alley south of Fullerton Avenue; thence west along said south line of the alley south of Fullerton Avenue to the west line of Kedvale Avenue; thence north along said west line of Kedvale Avenue to the south line of Fullerton Avenue; thence west along said south line of Fullerton Avenue to the east line of Lot 306 in Sam Brown, Jr.'s Pennock Subdivision; thence south along said east line of Lot 306 to its intersection with the north line of Lot 305 in Sam Brown, Jr.'s Pennock Subdivision, said north line being also the south line of the alley south of Fullerton Avenue; thence west along said south line of the alley south of Fullerton Avenue to the east line of Kostner Avenue; thence north along said east line of Kostner Avenue to the south line of Lot 12 in the Owner's Subdivision of Lots 1 to 9, 13 to 16 and 28 to 42 of Block 5 in Keeney & Pemberthy's Addition in the west half of the southeast quarter of Section 27, Township 40 North, Range 13, East of the Third Principal Meridian, said south line of Lot 12 in the Owner's Subdivision being also the north line of the alley north of Fullerton Avenue; thence east along said north line of the alley north of Fullerton Avenue to the west line of Keeler Avenue; thence north along said east line of Keeler Avenue to the south line of Lot 40 in Block 1 in Keeney & Pemberthy's Addition to Pennock, a subdivision of the southwest quarter of the southeast quarter of Section 27, Township 40 North, Range 13, East of the Third Principal Meridian; thence west along said south line of Lot 40 in Block 1 in Keeney & Pemberthy's Addition and along the westerly extension thereof to the east line of Lot 15 in said Block 1 in Keeney & Pemberthy's Addition to Pennock, said east line of Lot 15 being also the west line of the alley west of Keeler Avenue, thence north along said west line of the alley west of Keeler Avenue to the north line of Lot 11 in said Block 1 in Keeney & Pemberthy's Addition to Pennock, said north line of Lot 11 being also the south line of the alley south of Wrightwood Avenue; thence west along said south line of the alley south of Wrightwood Avenue to the west line of Tripp Avenue, thence north along said west line of Tripp Avenue to the south line of Wrightwood Avenue; thence west along said south line of Wrightwood Avenue to the southerly extension of the east line of Lot 12 in William P. Herbert's Resubdivision of Lots 33 to 48 in Alex J. Robert's Subdivision in the west half of the southeast quarter of Section 27, Township 40 North, Range 13, East of the Third Principal Meridian; thence north along said southerly extension and the east line of Lot 12 in William P. Herbert's Resubdivision of Lots 33 to 48 in Alex J. Robert's Subdivision to the north line of said Lot 12, said north line of Lot 12 being also the south line of the alley north of Wrightwood Avenue; thence west along said south line of the alley north of Wrightwood Avenue to the west line of Kildare Avenue,

thence north along said west line of Kildare Avenue to the south line of Diversey Avenue; thence west along said south line of Diversey Avenue to the southerly extension of the west line of Lowell Avenue; thence north along said southerly extension and the west line of Lowell Avenue to the westerly extension of the south line of Lot 15 in Block 3 in J. E. White's Subdivision in the south half of the south half of the northeast quarter of Section 27, Township 40 North, Range 13, East of the Third Principal Meridian, said south line of Lot 15 in Block 3 in J. E. White's Subdivision being also the north line of the alley north of Diversey Avenue; thence east along said north line of the alley north of Diversey Avenue to the west line of Tripp Avenue; thence north along said west line of Tripp Avenue to the south line of George Street; thence west along said south line of George Street to the southerly extension of the west line of Kenosha Avenue; thence north along said southerly extension of the west line of Kenosha Avenue and the northerly extension thereof to the north line of Wellington Avenue; thence east along said north line of Wellington Avenue to the east line of Lot 60 in W. O. Olsen's Resubdivision of Block 7, part of Block 6 and vacated streets and alleys in Cushing's Subdivision in the west half of the northeast quarter of Section 27, Township 40 North, Range 13, East of the Third Principal Meridian, said east line of Lot 60 in W. O. Olsen's Resubdivision being also the west line of an alley; thence north along said east line of Lot 60 in W. O. Olsen's Resubdivision and the northerly extension thereof to the northeasterly line of Lot 4 in Nelson Court Apartments Resubdivision of Lots 1 to 8 together with part of vacated streets and alleys adjacent to Lots 18 to 39 in W. O. Olsen's Resubdivision in the west half of the northeast quarter of Section 27, Township 40 North, Range 13, East of the Third Principal Meridian; thence northwesterly along said northeasterly line of Lot 4 in Nelson Court Apartments Resubdivision and along the northeasterly line of Lot 5 in said Nelson Court Apartments Resubdivision to the north line of said Lot 5; thence west along said north line of Lot 5 in Nelson Court Apartments Resubdivision to the northeasterly line of Lot 6 in said Nelson Court Apartments Resubdivision, said northeasterly line of Lot 6 measuring 72.53 feet; thence northwesterly along said northeasterly line of Lot 6 in Nelson Court Apartments Resubdivision and along the easterly most easterly line of Lot 7, said easterly line measuring 39.02 feet, to a north line of said Lot 7, said north line measuring 32.87 feet; thence west along said north line of said Lot 7, measuring 32.87 feet, to an east line of said Lot 7, said east line of Lot 7 measuring 95.00 feet; thence north along said east line of said Lot 7, measuring 95.00 feet, to the south line of Barry Avenue; thence west along said south line of Barry Avenue to the point of beginning on the west line of Lowell Avenue.

Excepting from the forgoing that part of Section 3 in Township 39 North, Range 13, East of the Third Principal Meridian bounded and described as follows.

beginning at the point of intersection of the west line of Karlov Avenue with the westerly extension of the north line of LeMoyne Street and running: thence east along said westerly extension and the north line of LeMoyne Street to the east line of Lot 28 in Block 1 of North Avenue Subdivision, a subdivision of the northeast quarter of the northeast quarter of the northeast quarter of Section 3, Township 39 North, Range 13, East of the Third Principal Meridian, said east line of Lot 28 in North Avenue Subdivision being also the west line of the alley west of Pulaski Road; thence north along said west line of the alley west of Pulaski Road to the north line of Lot 12 in said Block 1 of North Avenue Subdivision, said north line of Lot 12 being also the south line of the alley south of North Avenue, thence west along said south line of the alley south of North Avenue to the east line of Lot 12 in Block 2 in North Avenue Subdivision, a subdivision in the northeast quarter of the northeast quarter of the northeast quarter of Section 3, Township 39 North, Range 13, East of the Third Principal Meridian, said east line of Lot 12 in Block 2 in North Avenue Subdivision being also the west line of the alley west of Keystone Avenue; thence south along said west line of the alley west of Keystone Avenue to the south line of the north 9.00 feet of Lot 14 in said Block 2 in North Avenue Subdivision, thence west along said south line of the north 9 00 feet of Lot 14 in said Block 2 in North Avenue Subdivision to the east line of Karlov Avenue, thence north along said east line of Karlov Avenue to the easterly extension of the north line of Lot 45 in Davenport's Subdivision in the northeast quarter of Section 3, Township 39 North, Range 13, East of the Third Principal Meridian, said north line of Lot 45 in Davenport's Subdivision being also the south line of the alley south of North Avenue to the east line of Tripp Avenue, thence west long said easterly extension and along the south line of the alley south of North Avenue to the east line of Tripp Avenue; thence south along said east line of Tripp Avenue to the south line of Lot 118 in Davenport's Subdivision, a subdivision of the east half of the northwest quarter of the northeast quarter and of the west half of the northeast quarter of the northeast quarter of Section 3, Township 39 North, Range 13, East of the Third Principal Meridian, said south line of Lot 118 being also the north line of the alley north of Grand Avenue, thence east along said north line of the alley north of Grand Avenue and along the easterly extension thereof to the west line of Lots 115 and 116 in Davenport's Subdivision, said west line of Lots 115 and 116 being also the east line of the alley east of Tripp Avenue, thence south along said east line of the alley east of Tripp Avenue to the southwesterly line of Lot 116 in Davenport's Subdivision, said southwesterly line of Lot 116 being also the northeasterly line of the alley north of Grand Avenue; thence southeasterly along said northeasterly line of the alley north of Grand Avenue and along the

southeasterly extension thereof to the east line of Keeler Avenue; thence south along said east line of Keeler Avenue to the south line of Lot 98 in Davenport's Subdivision, said south line of Lot 98 being also the north line of the alley north of Grand Avenue; thence east along said north line of the alley north of Grand Avenue and along the easterly extension thereof to the west line of Lots 95 and 96 in Davenport's Subdivision, said west line of Lots 95 and 96 being also the east line of the alley east of Keeler Avenue; thence south along said east line of the alley east of Keeler Avenue to the southwesterly line of Lot 96 in Davenport's Subdivision, said southwesterly line of Lot 96 being also the northeasterly line of the alley north of Grand Avenue; thence southeasterly along said northeasterly line of the alley north of Grand Avenue and along the southeasterly extension thereof to the east line of Kedvale Avenue; thence south along said east line of Kedvale Avenue to the south line of Lot 65 in Davenport's Subdivision, said south line of Lot 65 being also the north line of the alley north of Grand Avenue; thence east along said north line of the alley north of Grand Avenue and along the easterly extension thereof to the west line of Lots 62 and 63 in Davenport's Subdivision, said west line of Lots 62 and 63 being also the east line of the alley east of Kedvale Avenue; thence south along said east line of the alley east of Kedvale Avenue to the southwesterly line of Lot 63 in Davenport's Subdivision, said southwesterly line of Lot 63 being also the northeasterly line of the alley north of Grand Avenue; thence southeasterly along said northeasterly line of the alley north of Grand Avenue to the west line of Karlov Avenue; thence north along said west line of Karlov Avenue to the point of beginning, all in the City of Chicago, Cook County, Illinois.

Exhibit "B".

Pulaski Corridor.

Street Boundaries Of The Area.

The Area is generally linear in shape and parallels the former Chicago, Milwaukee, St Paul and Pacific (C.M.SP.&P) Railroad right-of-way, between West Belmont and West North Avenues along its north/south axis. There also are several linear corridors extending from the main spine. The corridors are aligned along the following arterial streets West Fullerton Avenue, between North Springfield Avenue and North Kostner Avenue; West North Avenue, between North Lowell Avenue and North Ridgeway Avenue; and West Grand Avenue, between North Hamlin Avenue and North Lowell Avenue.

Exhibit "C".

## Boundary Map.

