



CHICAGO PLAN COMMISSION Department of Planning and Development

TRIBUNE TOWER REDEVELOPMENT

421-451 N Michigan Ave, 137-209 E Illinois St, and 458-478 Cityfront Plaza Dr Tribune Tower East (Chicago), LLC

May 8th, 2020

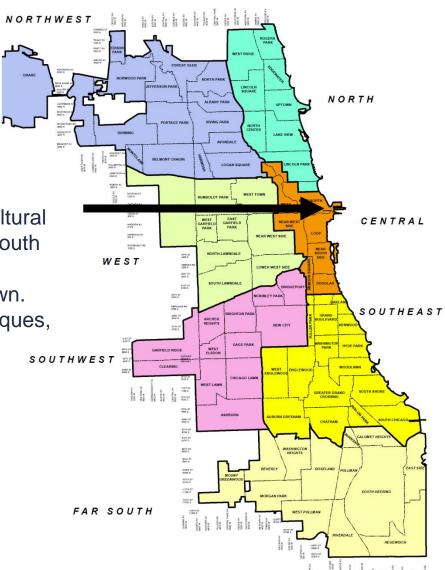
Community Area Snap Shot

Near North Side

Located in the heart of downtown Chicago is an international tourism destination and one of the most vibrant and successful commercial and cultural areas in the world. Bounded by Lake Michigan, the Chicago River to the South and West, and North Ave, the district encompasses significant Chicago neighborhoods such as Streeterville, Gold Coast, River North, and Old Town. The Mag Mile includes beautiful residences, premier retailers, trendy boutiques, distinctive restaurants, famous museums, luxurious hotels, landmark architecture and prestigious educational and medical facilities.

• Demographics

- Population: 88,893
- Density: 27,625 people per square mile
- Median Age: 40.7 years
- Average Household Size: 1.6 people
- Underlying DX-16 and DX-12 Zoning




Community Area Snap Shot

Tribune Tower

Originally commissioned in 1922 through an international design competition, the neo-gothic Tribune Tower is one of the most famous and architecturally significant in the world. Completed in 1925, the Tribune Tower was the home of the Chicago Tribune newspaper until 2016. The Tower and Historic Lobby are registered as National Historic Landmarks and a popular destination for international tourism attracting thousands of visitors each year. 150 stones from historic locations around the world cover the building's street-level façades.

Pioneer Court

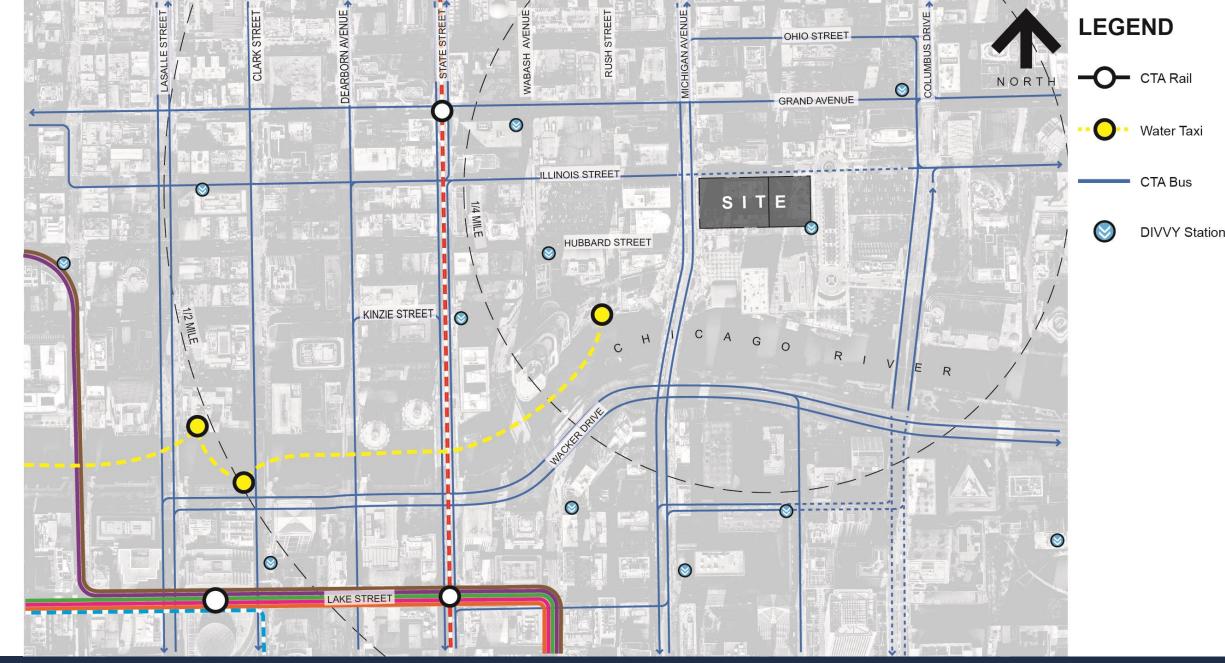
Constructed in 1965, Pioneer Court connects Michigan Avenue to Cityfront Plaza and the Tribune Tower to the Chicago Riverwalk.





SITE CONTEXT PLAN – PREDOMINANT ZONING

Presenter: Noah Szafraniec

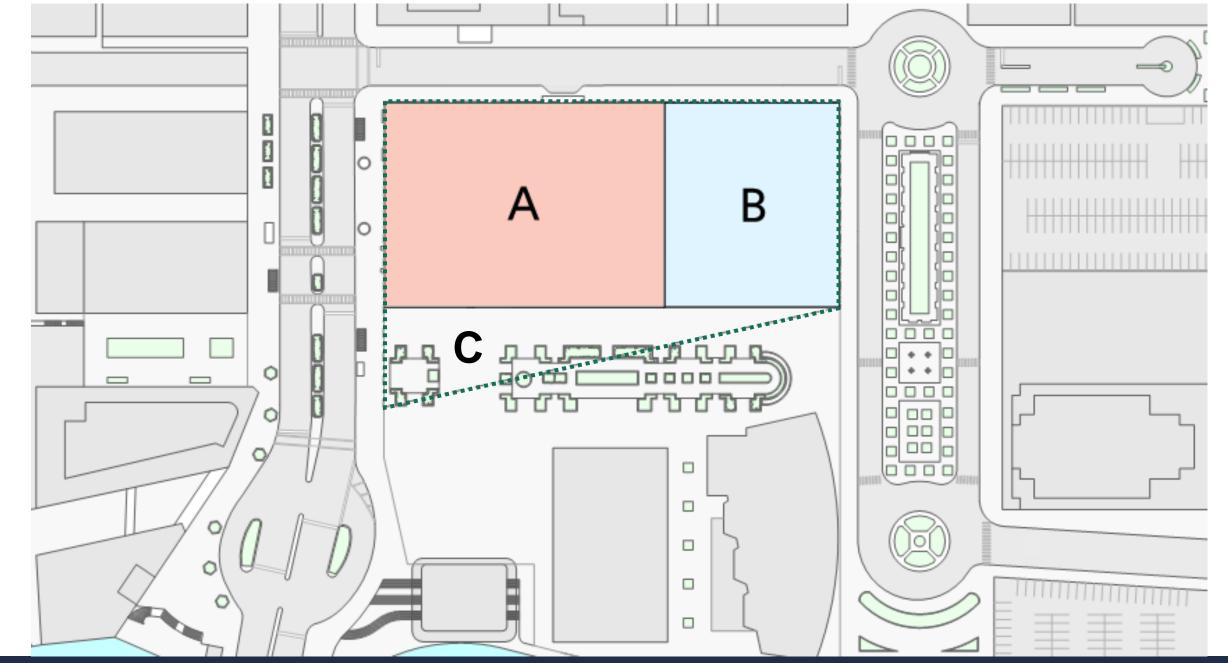


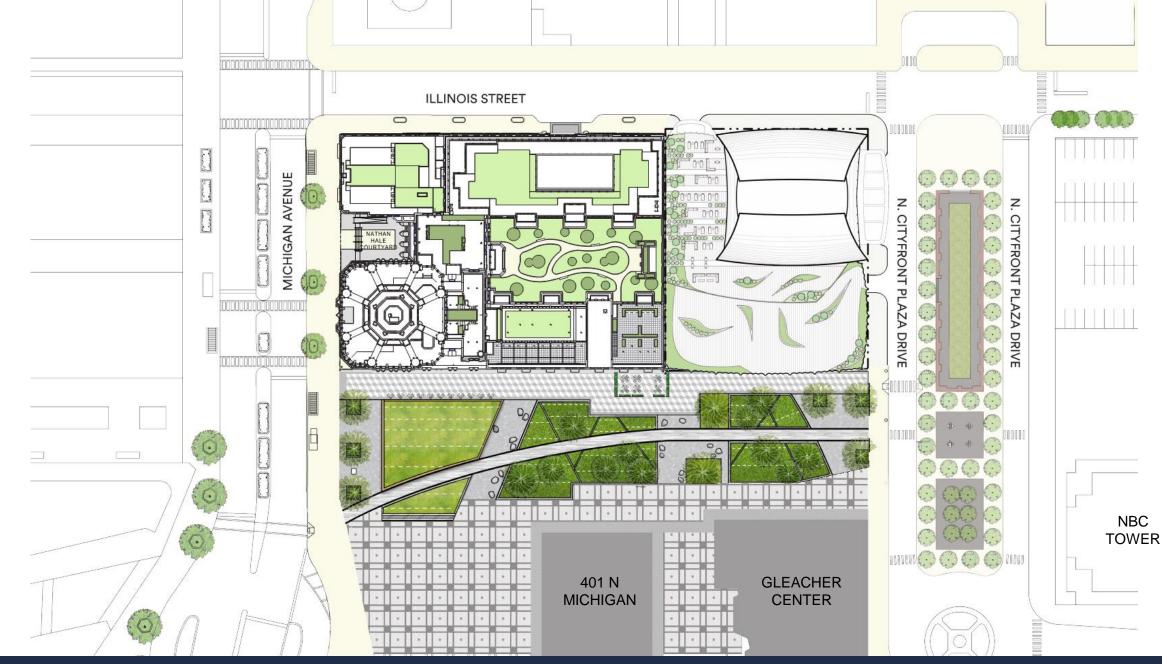
SITE CONTEXT PLAN – TRANSIT LINES

Presenter: Noah Szafraniec

SITE CONTEXT PLAN – EXISTING SITE PLAN

Presenter: Noah Szafraniec






SITE CONTEXT PLAN

Presenter: Noah Szafraniec

***** Project Timeline + Community Outreach

- PD Filed: January 15, 2020
- First Community Meeting: April 16, 2018
- Second Community Meeting: November 19, 2019
- 6 Meetings with Alderman Reilly
- Neighborhood and Community Groups met with...
 - CCWA
 - SOAR
 - 240 E Illinois Residents
- Design Revisions Based on Community/Alderman/DPD Feedback
 - Lower Level Pedestrian and Traffic Improvements
 - Upper Level Traffic Improvements
 - Pioneer Court Design







Southeast from Lower Illinois -

Typical on Lower Michigan & Illinois

Northeast from North Water Street

PEDESTRIAN CONTEXT – EXISTING LOWER LEVEL

West from North Water Street

Southeast from Lower Illinois

Typical on Lower Michigan &

Tribune Tower

Northeast from North Water Street

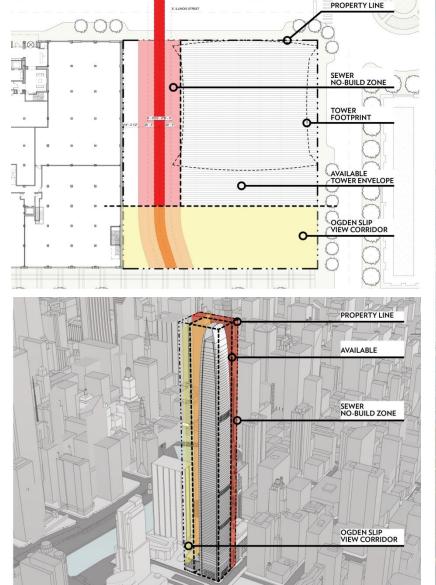
PEDESTRIAN CONTEXT – FUTURE LOWER LEVEL



PEDESTRIAN CONTEXT – EXISTING UPPER LEVEL

URBAN DESIGN PRINCIPLES

- Optimize tower position and orientation
- Maximize views to and from the site
- Respect Ogden Slip view corridor
- Engage in a harmonious dialogue with Tribune Tower
- Create a sense of place for citizens of Chicago to feel welcome






Pioneer Court Elevation

Tower Placement Diagrams



Ogden Slip View Corridor

URBAN DESIGN PRINCIPLES

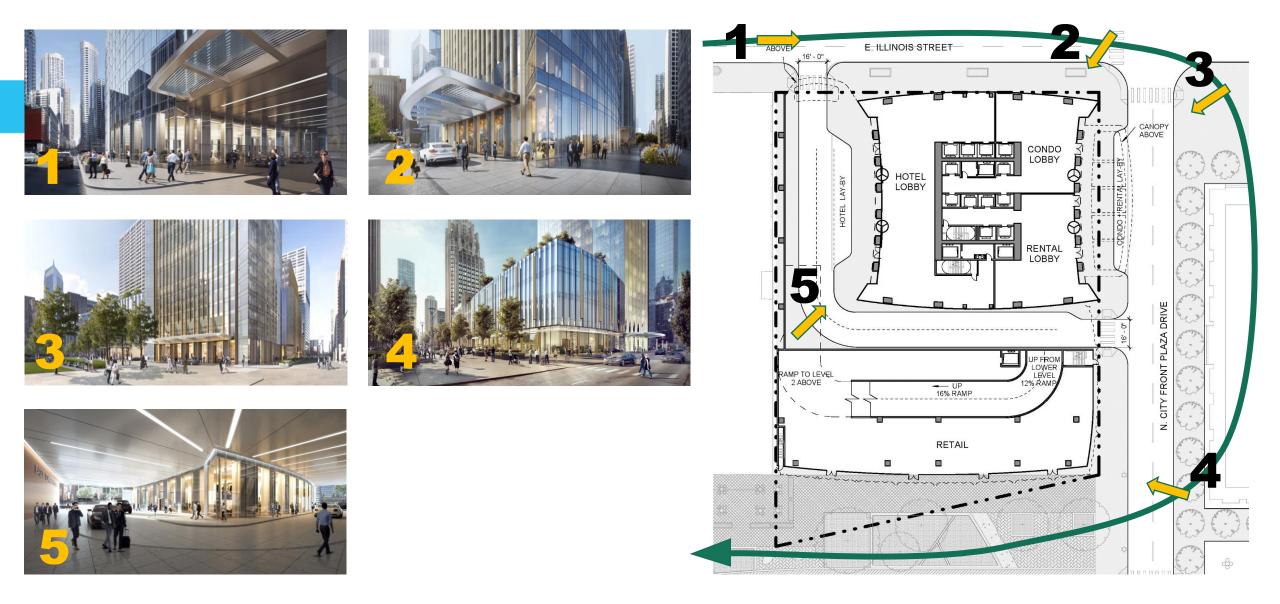


Massing and Façade Design Principles



Pioneer Court Elevation

URBAN DESIGN PRINCIPLES



PEDESTRIAN CONTEXT – FUTURE UPPER LEVEL SITE CONTEXT



PEDESTRIAN CONTEXT – FUTURE UPPER LEVEL



Southwest from Illinois St and Cityfront Plaza

PEDESTRIAN CONTEXT – FUTURE UPPER LEVEL



PEDESTRIAN CONTEXT – FUTURE UPPER LEVEL



PEDESTRIAN CONTEXT – FUTURE UPPER LEVEL

Northeast from Internal Drop Off

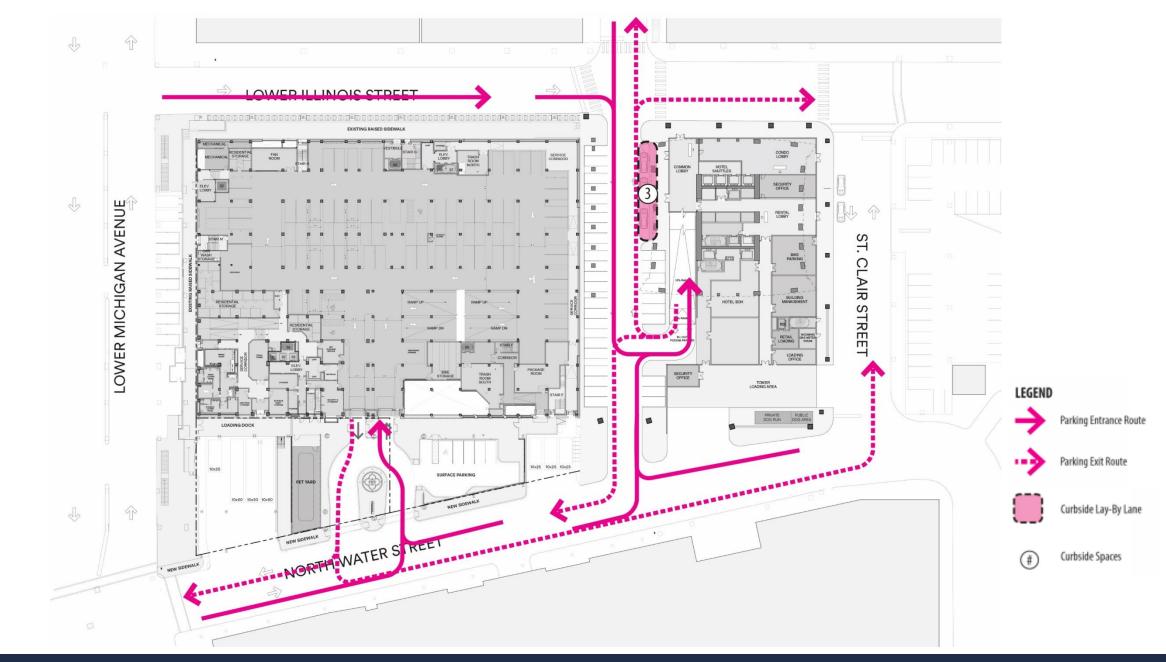
PEDESTRIAN CONTEXT – FUTURE UPPER LEVEL



SITE PLAN – LOWER LEVEL



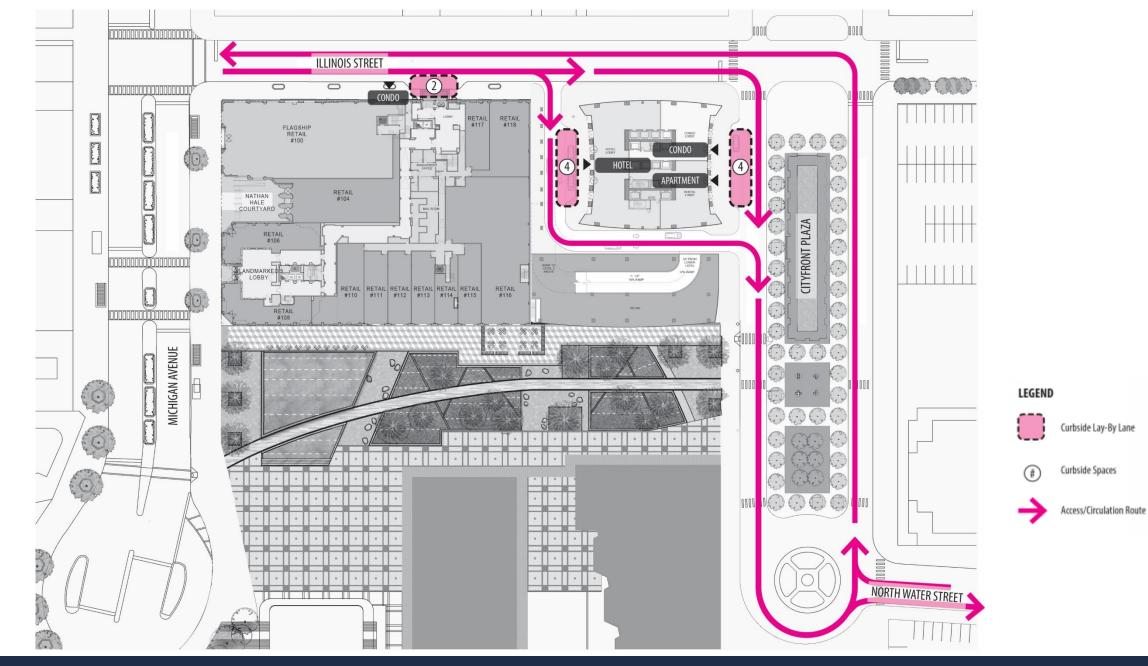
LOWER LEVEL ACCESS AND CIRCULATION



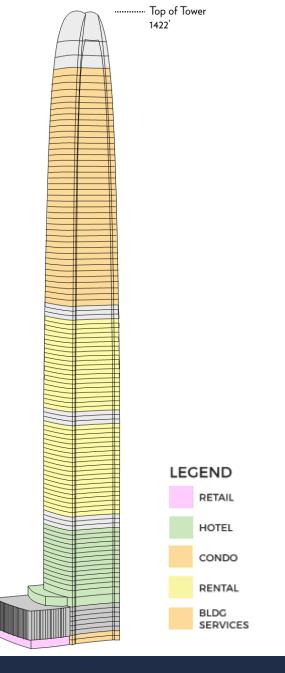
TRANSPORTATION, TRAFFIC, AND PARKING



SITE PLAN – UPPER LEVEL



TRANSPORTATION, TRAFFIC, AND PARKING



TOWER DESIGN - MASSING



AERIAL VIEW FROM SOUTHWEST DIRECTION



AERIAL VIEW FROM SOUTHEAST DIRECTION



AERIAL VIEW FROM EAST DIRECTION



SKYLINE VIEW FROM EAST DIRECTION

TYPICAL FLOOR PLANS

-型

.

¥ .

ABOVE

2.2

En?

....

23

4.3

2.3

"L"

. . 43

ap

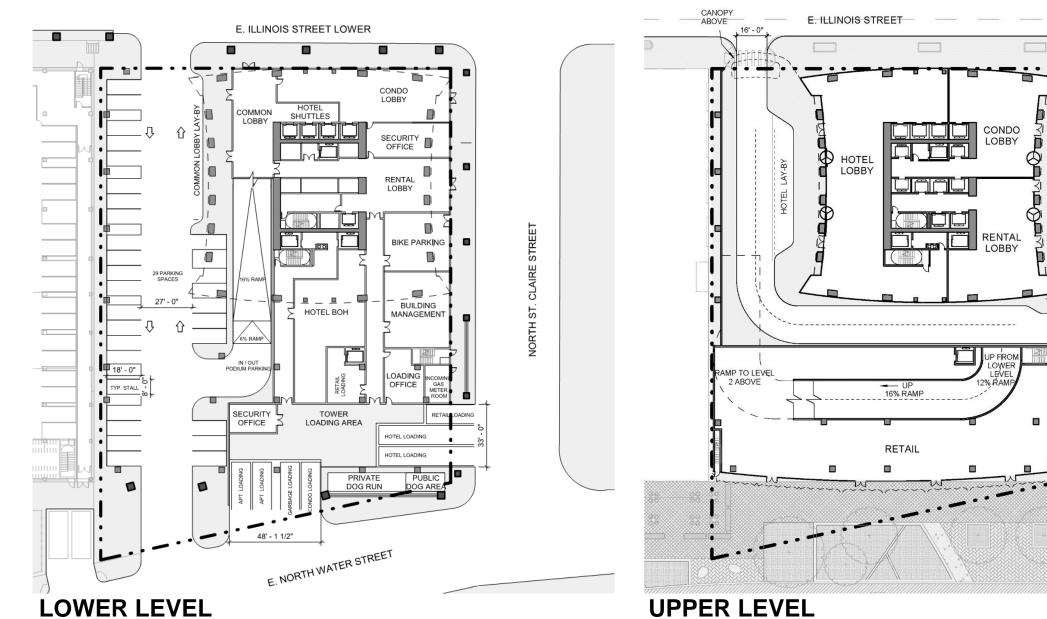
DRIVE

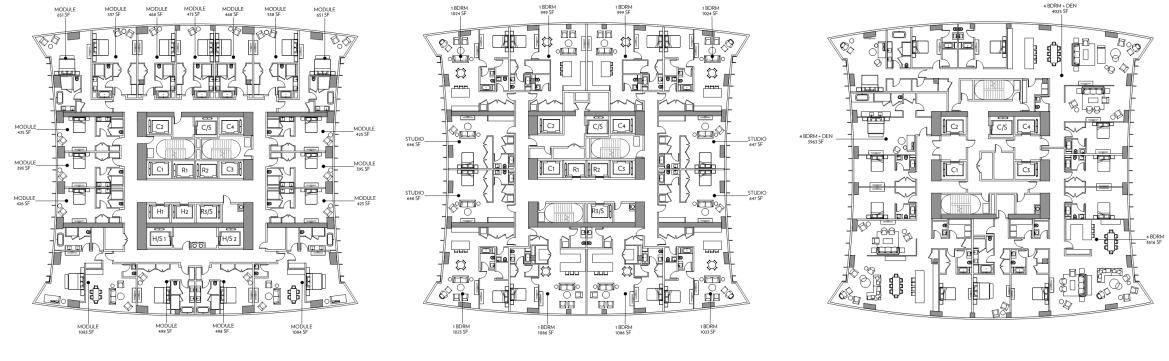
FRONT PLAZA

CITY

ż

LOWER LEVEL









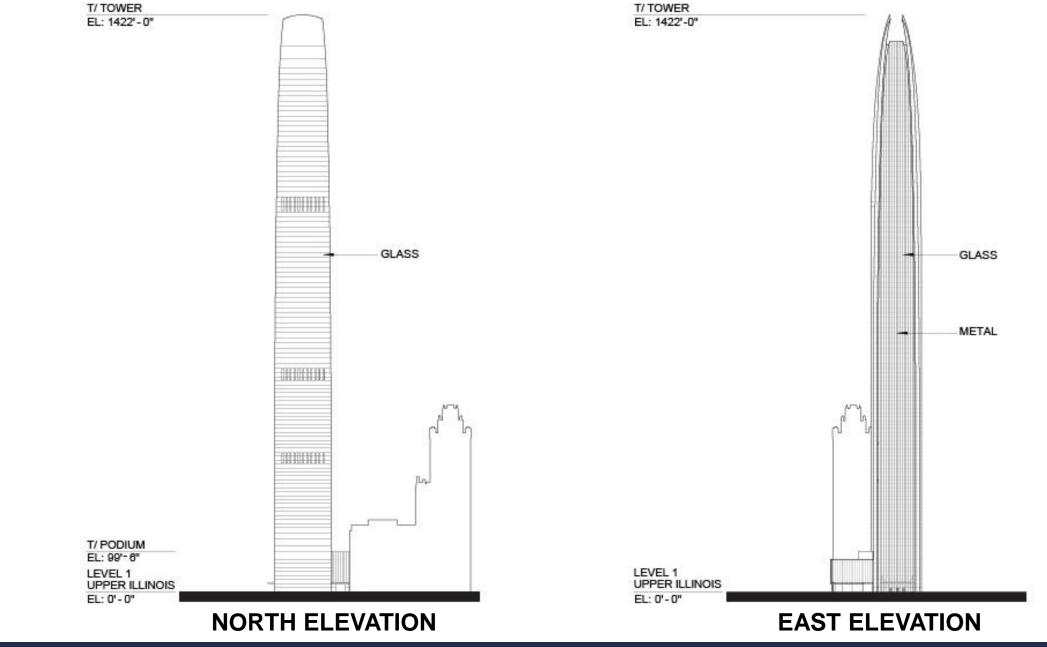




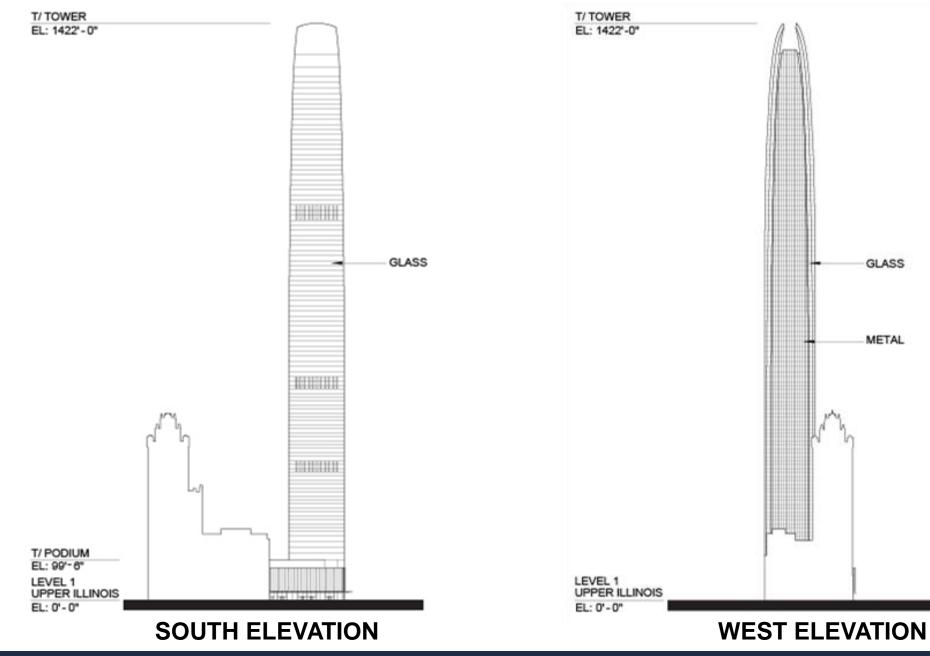
ROOF PLAN

Presenter: Gordon Gill

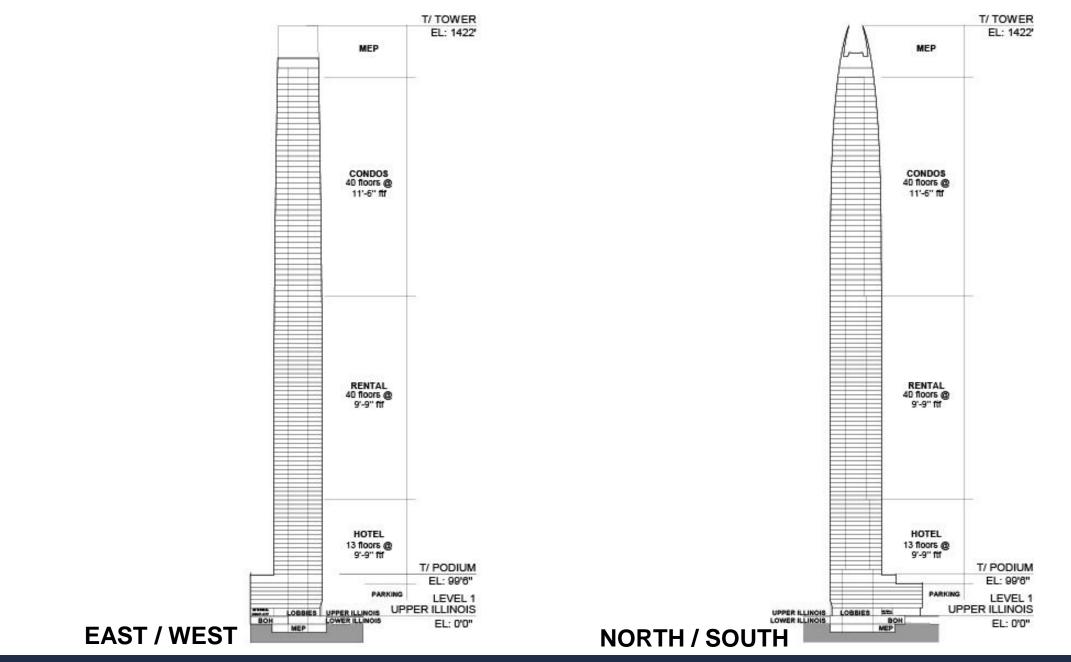
BUILDING ELEVATIONS



BUILDING ELEVATIONS



BUILDING SECTIONS

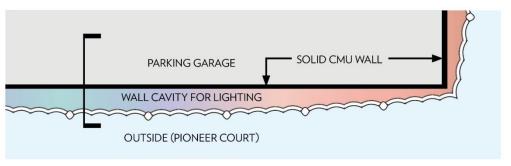




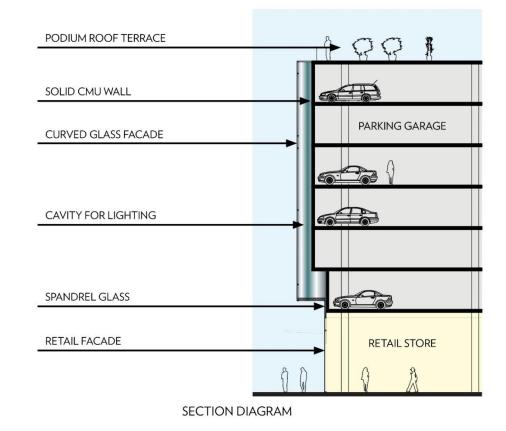
ELEVATION VIEW



VIEW FROM SE CORNER OF PODIUM



PLAN DIAGRAM



FAÇADE SECTIONS - PODIUM

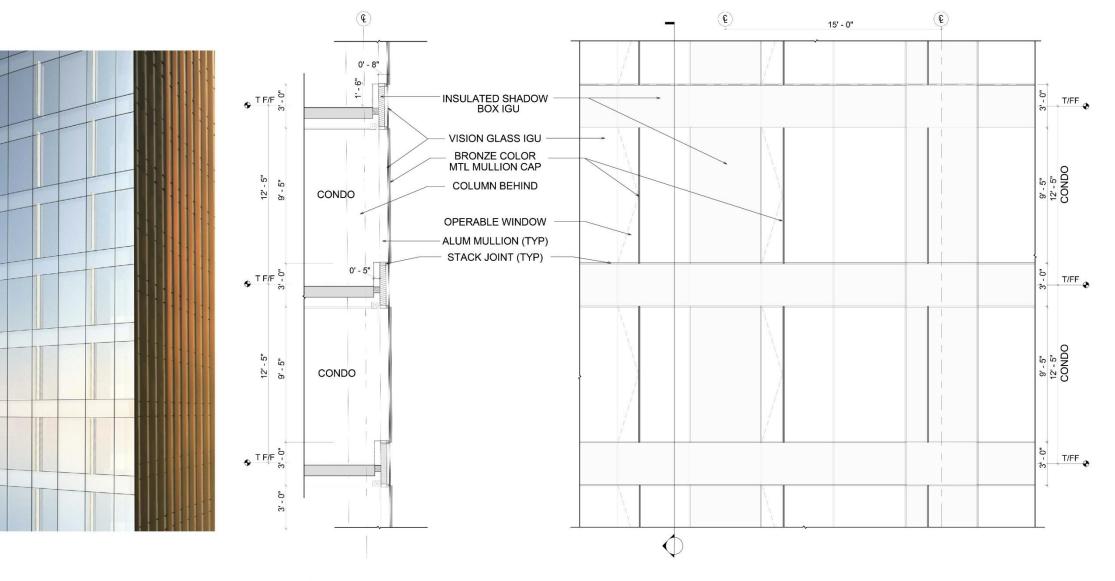
FAÇADE SECTIONS – TYPICAL TOWER

Presenter: Gordon Gill

EXTERIOR WALL RENDERING

TYP WALL SECTION NORTH-SOUTH WALL @ CONDO ZONE

PARTIAL ELEVATION NORTH-SOUTH WALL @ CONDO ZONE



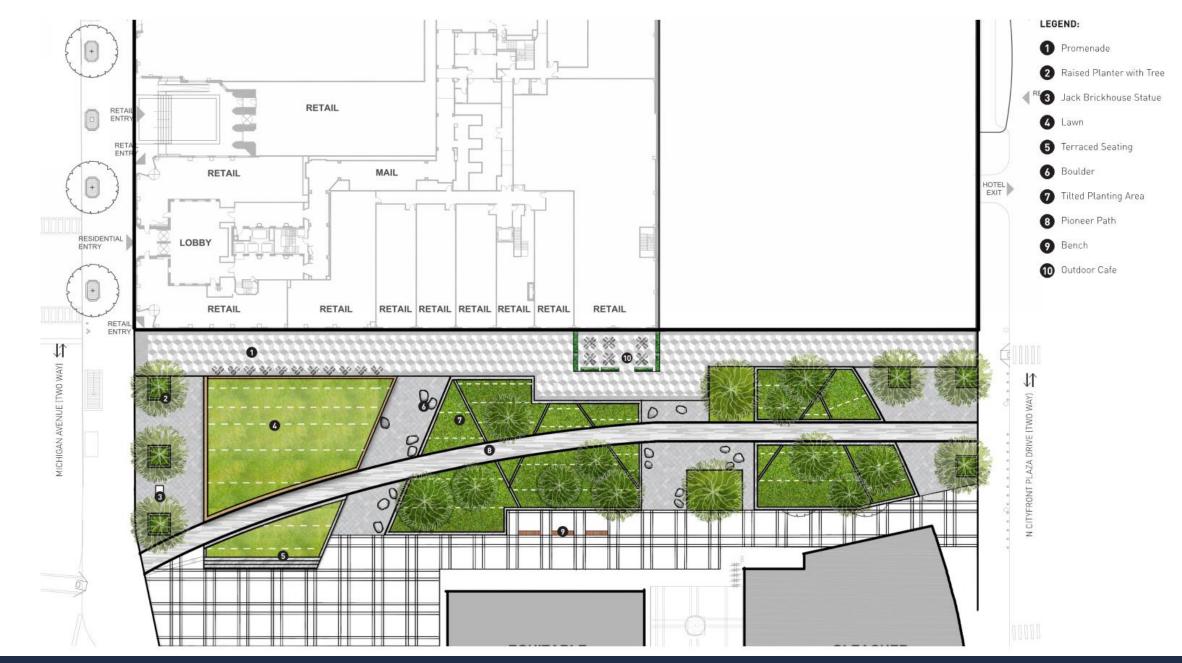


OPEN SPACE + LANDSCAPING

Presenter: Brad McCauley



Presenter: Brad McCauley





Presenter: Brad McCauley



Presenter: Brad McCauley



Compliance Options	Point	s Required		Sustainable Strategies Menu																																	
				lealth Energy					Stormwater					Landscapes				Green	Green Roofs Water									Solid Waste	Work Force	Wild	dlife						
		q	٩					Choos	se one		Choos	ie one	Ľ	hoose on	•								Choo	se one	Choo	se one										Choos	se one
Compliance Paths	Starting Points	Number of Optional Points Required New Construction / Substantial Rehab / Moderate Reha	1.1 Achieve WELL Building Standard	2.1 Designed to earn the Energy Star	2.2 Exceed Energy Code (5%)	2.3 Exeed Energy Code (10%)	2.4 Exeed Energy Code (25%)	2.5 Exeed Energy Code (40%)	2.6 Onsite Renewable Energy (3%)	2.7 Onsite Renewable Energy (5%)	3.1 Exceed Stormwater Ordinance by 25%	3.2 Exceed Stormwater Ordinance by 50%	3.3 100% Stormwater Infiltration	3.4 Sump Pump Capture & Reuse	3.5 100-year detention for lot-to-lot buildings	3.6 100-year Detention for Bypass	4.1 Working Landscapes	4.2 Natural Landscapes	4.3 Tree Planting	4.4 Achieve Sustainable Sites Certification	5.1 Green Roof 50-100%	5.2 Green Roof 100%	6.1 Indoor Water Use Reduction (25%)	6.2 Indoor Water Use Reduction (40%)	7.1 Proximity to Transit Service	7.2 Bikeshare Sponsorship	7.3 Bike Parking Residential	7.4 Bike Parking Commercial & Industrial	7.5 EV Charging Stations	7.6 EV Charger Readiness	7.7 CTA Digital Displays	8.1 80% Waste Diversion	8.2 Workforce Development	9.1 Bird Protection (Basic)	9.2 Bird Protection (Enhanced)		
Options Without Certification All Options Available	0	100 / 50 / 25	40	30	20	30	40	50	10	20	10	20	40	5	5	5	5	5	5	20	10	20	10	20	5	5	5	5	10	5	5	10	10	5	10		
Options With Certification	0	1007 307 23	40	30	20	30	40	30	10	20	10	20	40	5	J	J	5	5	5	20	10	20	10	20	5	5	5	5	10	5	5	10	10		10		
LEED Platinum	95	5/0/0	40	NA	NA	NA	NA	NA	NA	NA	10	20	40	5	5	5	NA	NA	NA	20	10	20	NA	NA	NA	5	NA	NA	NA	5	5	NA	10	5	10		
LEED Gold	90	10/0/0	40	NA	NA	NA	NA	50	10	20	10	20	40	5	5	5	5	NA	5	20	10	20	NA	NA	NA	5	NA	NA	10	5	5	10	10	5	10		
LEED Silver	80	20/0/0	40	NA	NA	NA	40	50	10	20	10	20	40	5	5	5	5	5	5	20	10	20	NA	20	NA	5	NA	NA	10	5	5	10	10	5	10		
Green Globes 4-Globes	90	10/0/0	40	NA	NA	NA	NA	50	10	20	10	20	40	5	5	5	5	NA	5	20	10	20	NA	NA	NA	5	NA	NA	10	5	5	10	10	5	10		
Green Globes 3-Globes	80	20/0/0	40	NA	NA	NA	40	50	10	20	10	20	40	5	5	5	5	NA	5	20	10	20	NA	NA	NA	5	NA	NA	10	5	5	10	10	5	10		
Green Globes 2-Globes	70	30/0/0	40	NA	NA	NA	40	50	10	20	10	20	40	5	5	5	5	5	5	20	10	20	NA	20	NA	5	NA	NA	10	5	5	10	10	5	10		
Living Building Challenge	100	0/0/0	40	NA	NA	NA	NA	NA	NA	NA	10	20	40	5	5	5	NA	NA	NA	20	NA	NA	NA	NA	NA	NA	NA	NA	10	5	NA	NA	10	5	10		
Living Building Challenge Petal	90	10/0/0	40	NA	20	30	40	50	NA	NA	10	20	40	5	5	5	5	NA	5	20	10	20	10	20	NA	5	NA	NA	10	5	5	10	10	5	10		
Enterprise Green Communities*	80	20/0/0	40	NA	NA	NA	NA	NA	10	20	10	20	40	5	5	5	5	5	5	20	10	20	10	20	5	5	NA	NA	10	5	5	10	10	5	10		
PassiveHouse	70	30/0/0	40	NA	NA	NA	NA	NA	10	20	10	20	40	5	5	5	5	5	5	20	10	20	10	20	5	5	5	5	10	5	5	10	10	5	10		

*only available to affordable housing projects funded by DPD's Housing Bureau

Planned Development Projects (PD) - New Construction	100 points required
TIF Funded Development Projects (TIF) - New Construction*	100 points required
DPD Housing, Multi-family (>5 units) Projects (DPD-H MF) - New Construction	100 points required
PD, TIF, DPD-H MF and Class L - Renovation Projects*	
Moderate Renovation Projects	25 points required
Substantial Renovation Projects	50 points required
*does not apply to TIE assistance of less than \$1M (including but not limited to TIE-NIP. TIE P	hurchase Rehab

*does not apply to TIF assistance of less than \$1M (including but not limited to TIF-NIP, TIF Purchase Rehab, Streamlined TIF and SBIF programs)

Moderate Renovation Projects = projects including partial or minor upgrades to building sytems and minor repairs to the exterior envelope Substantial Renovation Projects = projects including new and/or upgraded building systems and extensive repairs to the exterior envelope

TRIBUNE TOWER EAST - SU	STAINABLE STRATEGY
LEED Gold Certification	+90
7.5 EV Charging Stations	+10
7.6 EV Charging Stations	+5
9.1 Bird Protection (basic)	+5
TOTAL POINTS	=110



2015 ARO PD Requirements

Rental Unit Buyout: For Sale Unit Buyout: \$185,376 Per Unit (2020) \$238,340 Per Unit (2020)

	Total	Parcel A	Parcel B
For Sale Units	287	162	125
Rental Units	439	0	439
Total Units	726	162	564
ARO Affordable Obligation	10%		
ARO For Sale Units	29	16	13
ARO Rental Units	44	0	44
Total ARO Units	73	16	57
For Sale Buyout	\$6,911,860	\$3,813,440	\$3,098,420
Rental Unit Buyout (75%)	\$6,117,408	\$0	\$6,117,408
Total Buyout	\$13,029,268	\$3,813,440	\$9,215,828

11 ARO Rental Units at 60% AMI Onsite \$13,029,268 payment to Affordable Housing Opportunity Fund

- 5,500 new construction jobs created
- \$700MM Total Development Cost
- 400 new permanent jobs created
- \$25MM in annual real estate taxes
- Improved design for public use of Pioneer Court
- Preservation of the Ogden Slip View Corridor
- Improved pedestrian experience at lower street level
- \$15.1MM to Neighborhood Opportunity Fund
- Goal of 26% participation of MBE
 & 6% participation of WBE



Presenter: Jack George

X DPD Recommendations

- ✤ In general conformance with the Central Area plan;
- The proposed development is compatible with surrounding commercial, retail, and residential developments in terms of land use, as well as, the density and scale of the physical structure;
- The proposed underlying zoning for the proposed planned development is (DX-12) and is consistent with other zoning districts, both adjacent to this site and in the immediate area;
- Promotes economically beneficial development patterns that are compatible with the character of existing neighborhood;
- Promotes transit, pedestrian and bicycle use, ensures accessibility for persons with disabilities and minimizes conflicts with existing traffic patterns in the vicinity;
- The proposal follows Building Orientation and Massing guidelines of the Chicago Zoning Ordinance;
- All sides and areas of the buildings that are visible to the public are treated with materials, finishes, and architectural details that are of high-quality;