



CHICAGO PLAN COMMISSION Department of Planning and Development 1465 NORTH ELSTON AVE

West Town / 27th Ward / Ald. Burnett

Goose Island Holiday Pop Ups, LLC

NORR

Schain Banks

June 15, 2023

Community Area Snap Shot

Population: 87,781

Median household income: \$112,555

Race/ethnicity:

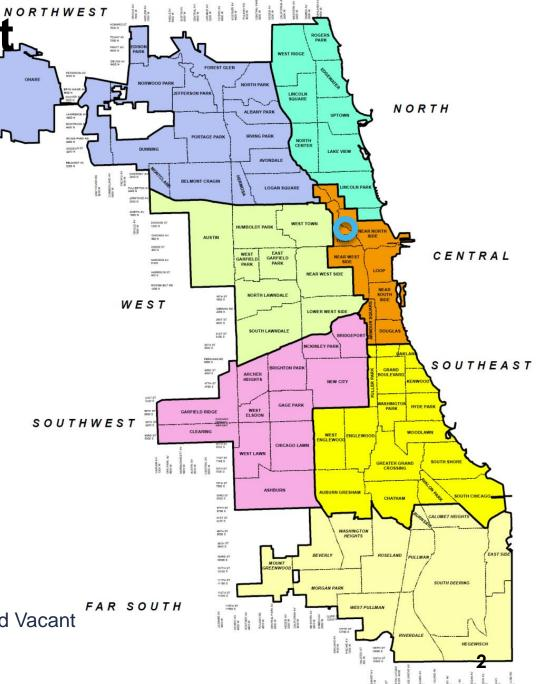
- 63.2% White (Non-Hispanic)
- 21.0% Hispanic or Latino (of Any Race)
- 6.2% Black (Non-Hispanic)
- 5.4% Asian (Non-Hispanic)
- 4.2% Other/Multiple Races (Non-Hispanic)

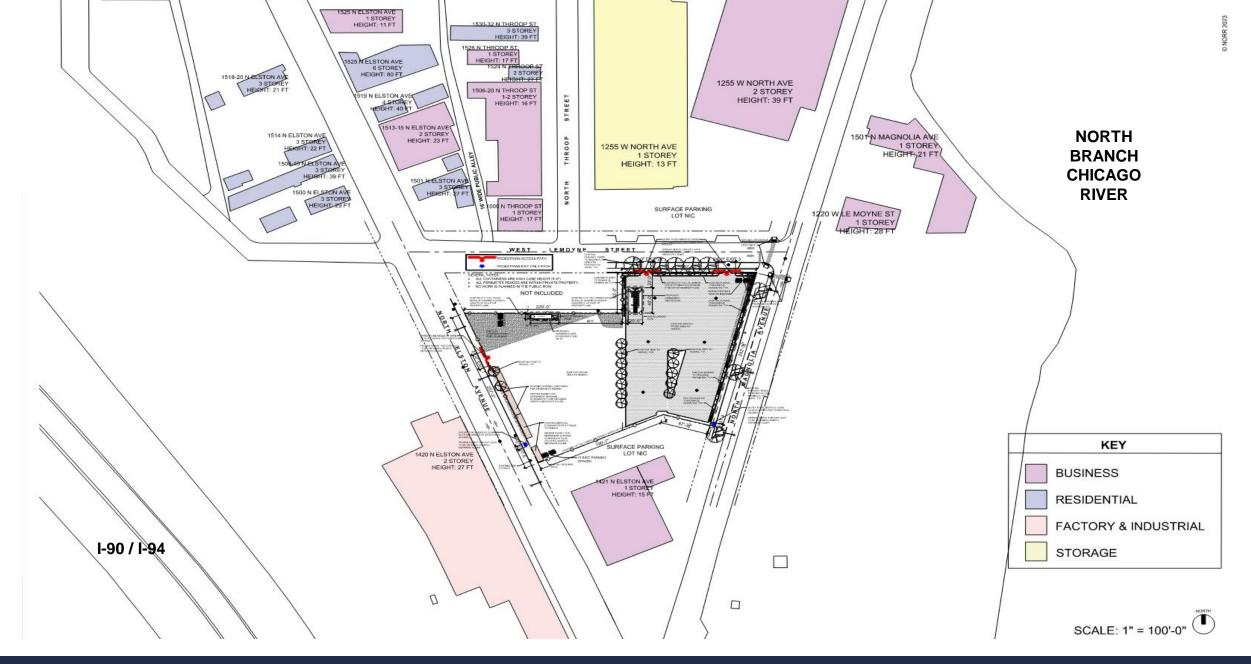
Age:

- 13.6% 19 and under
- 69.6% 20-49
- 14.1% 50-74
- 2.5% 75 and over

Land use:

- 37.1% Transportation and Other
- 11.9% Commercial/Industrial
- 8.3% Open Space
- 42.7% Institutional, Residential, Mixed Use, Open Space, and Vacant





LAND USE MAP



AERIAL VIEW FROM SOUTH



AERIAL VIEW FROM SOUTH WEST

VIEW FROM SW CORNER ON ELSTON AVE

VIEW FROM NW CORNER AT ELSTON AVE AND LE MOYNE ST









VIEW FROM SE CORNER ON MAGNOLIA AVE

PEDESTRIAN CONTEXT

Planning Context



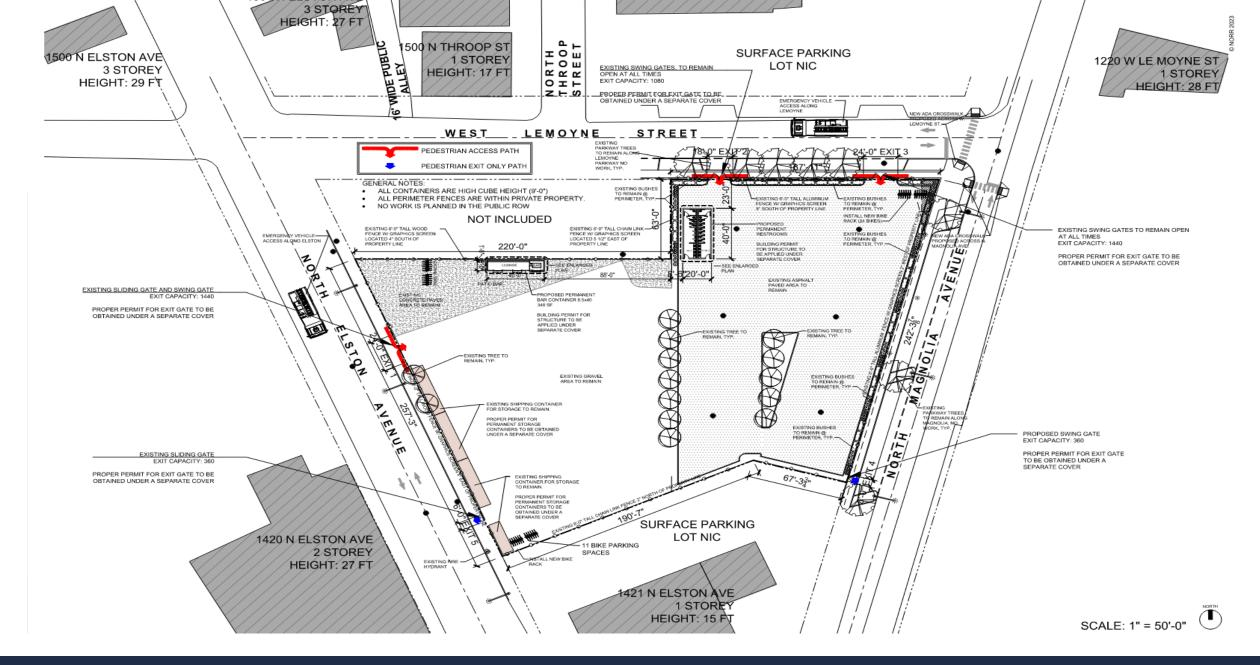


NORTH BRANCH FRAMEWORK

- May 18, 2017
- Department of Planning and Development / Department of Transportation
- Goals
 - Maximize the North Branch as an Economic and Vital Job Center
 - Provide Better Access for all Transportation Modes
 - Enhance Natural Resources and Built Assets Throughout the Corridor
- Designates future rezonings of 1465 N. Elston to B or C Districts.
 - Any rezoning from a M to a B or C District requires payment to the Industrial Corridor System Fund

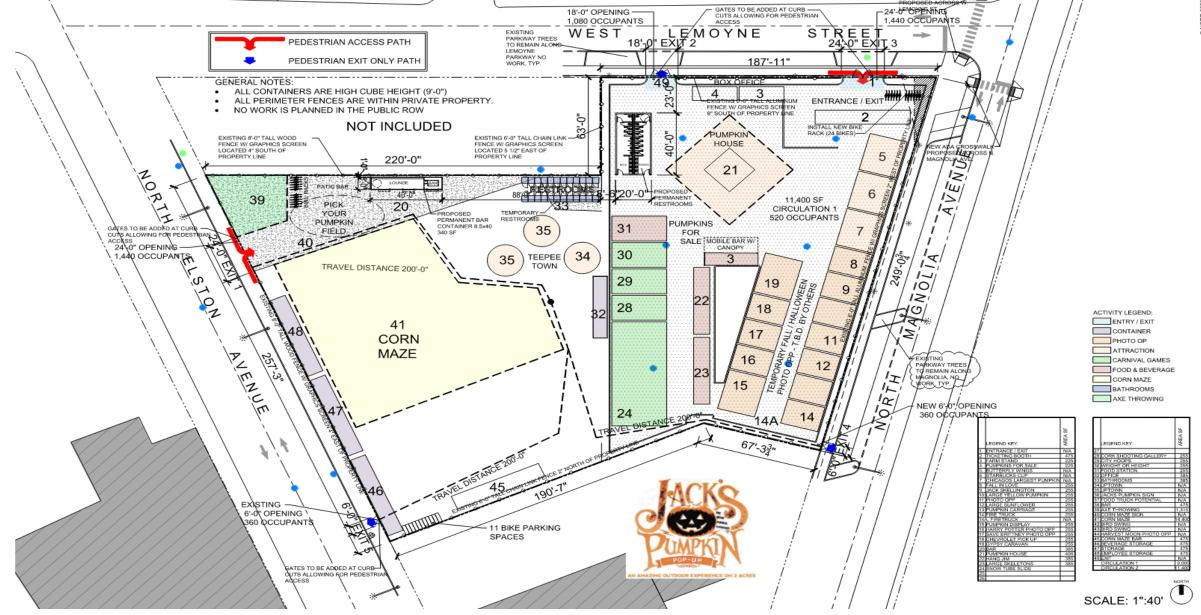
Project Timeline + Community Outreach

- <u>August 29, 2022</u> Meeting with North Branch Works
 - Letter of Support from North Branch Works
- January 3, 2023 General Community Meeting
 - No opposition from any of the public at the General Community Meeting between Residents and Businesses within 250 feet
- January 18, 2023 City Council Introduction
- January 2023 through May 2023
 - Reviews by CDOT, MOPD, Landscaping, and Stormwater
- June 15, 2023 Plan Commission

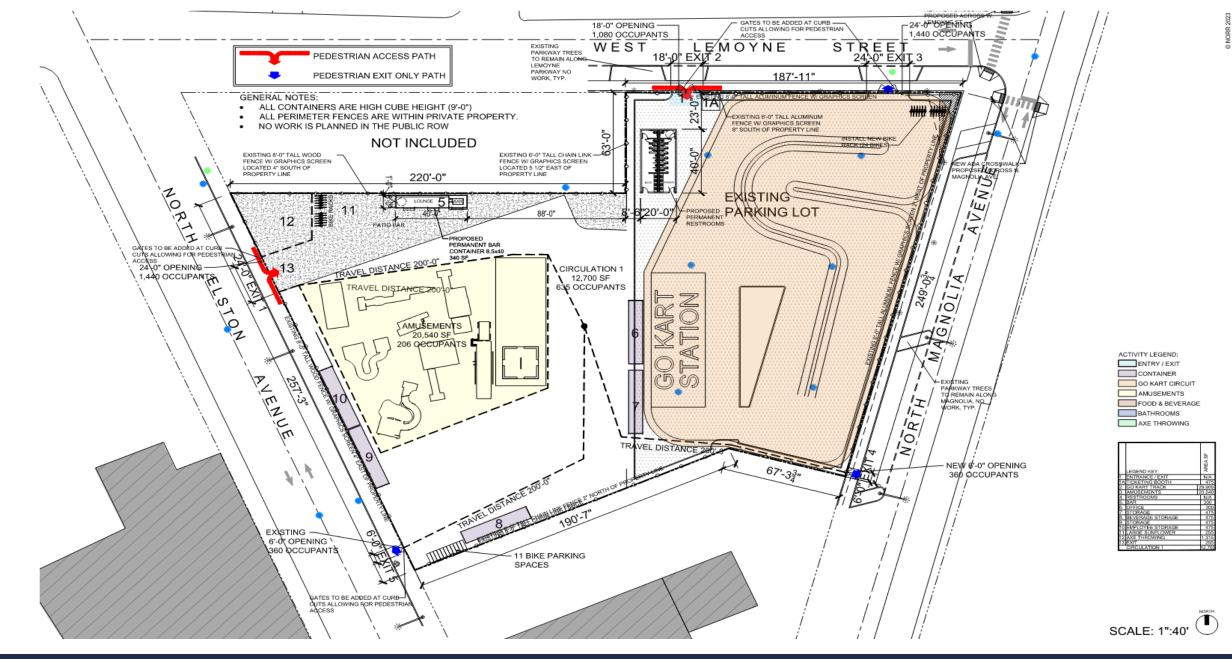


SITE & GROUND FLOOR PLAN

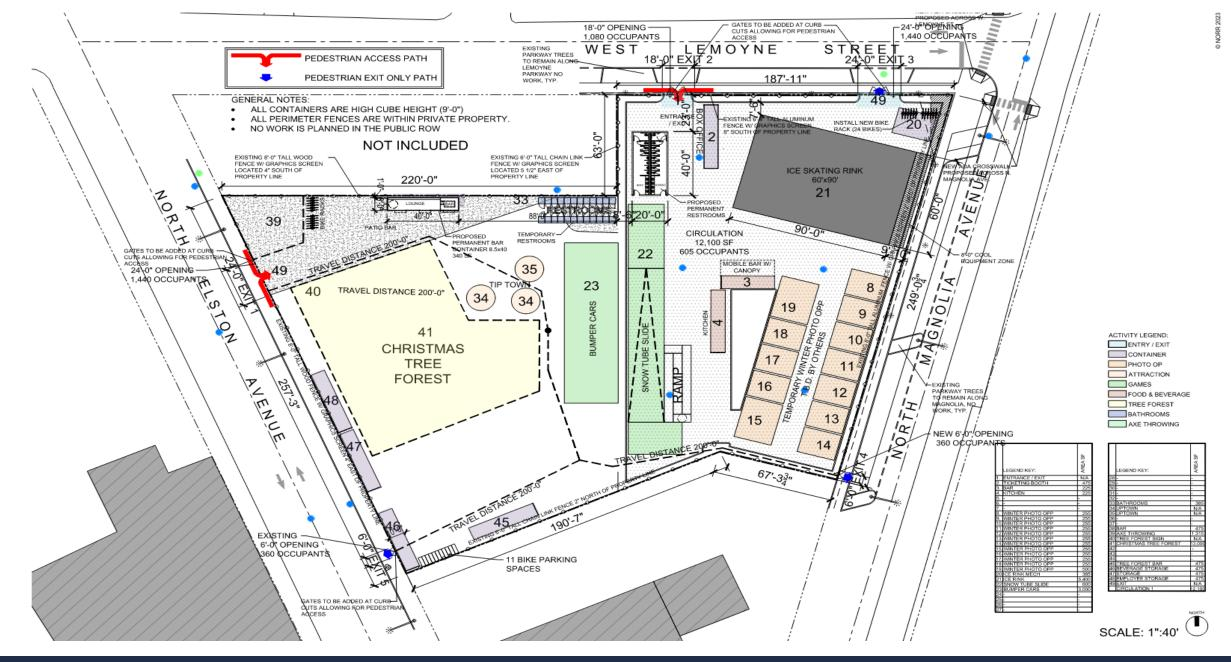
AUTUMN PROGRAMMING PLAN



SUMMER/SPRING PROGRAMMING PLAN

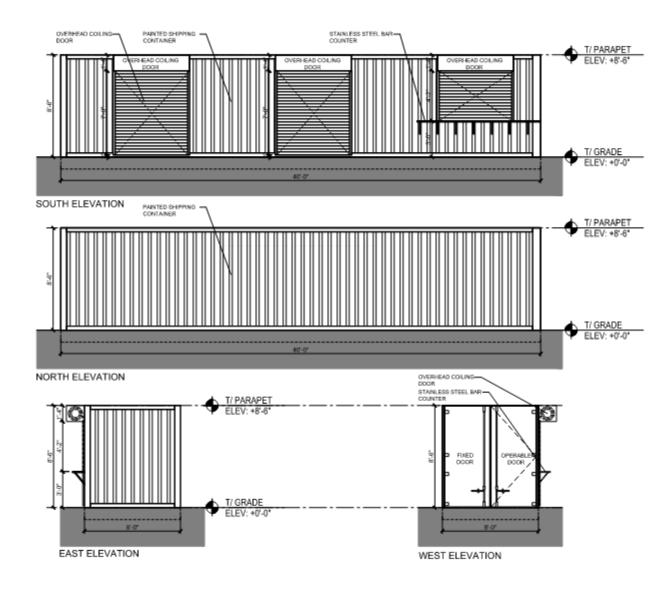


WINTER PROGRAMMING PLAN



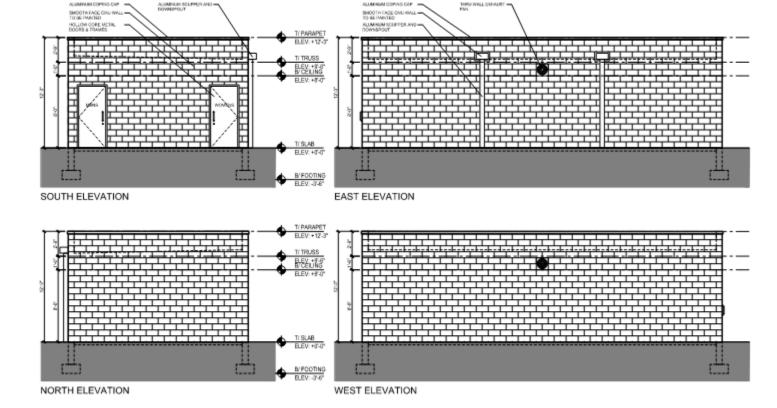
BAR & LOUNGE ELEVATIONS





RESTROOM ELEVATIONS





- 1. **\$895,867.00 CONTRIBUTION** TO INDUSTRIAL CORRIDOR SYSTEM FUND to preserve, develop, and grow industrial uses in the North Branch Corridor.
- 2. ADDITION OF **75 JOBS** TO THE AREA.
- 3. ESTIMATED **\$400,000** GROWTH IN **LOCAL TAXES**.
- 4. New Public ADA Accessible Crosswalks on LeMoyne and Magnolia
- 5. Fulfills ETOD by activating a surface parking lot with an entertainment use permitted under the North Branch Framework and adding substantial bicycle parking spaces.
- 5. PARTICIPATION GOALS
 - 26% Minority business enterprises
 - 5% Women-owned business enterprises
 - 50% Chicago residents

DPD Recommendations (staff to complete)