



CHICAGO PLAN COMMISSION Department of Planning and Development

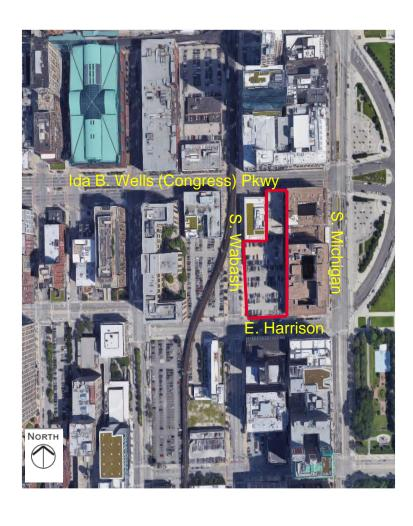
525 S. Wabash Mixed Use Development

523-45 S. Wabash Ave. /63-69 E. Ida B. Wells Dr. /50-66 E. Harrison St. (42nd Ward)

Eterra Plus, LLC



X Loop Community Area Snapshot

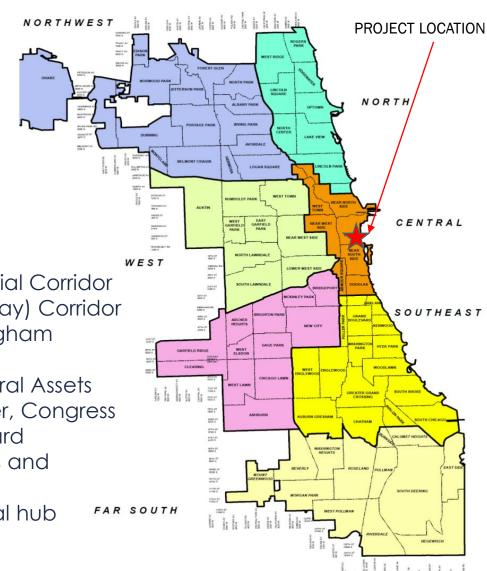


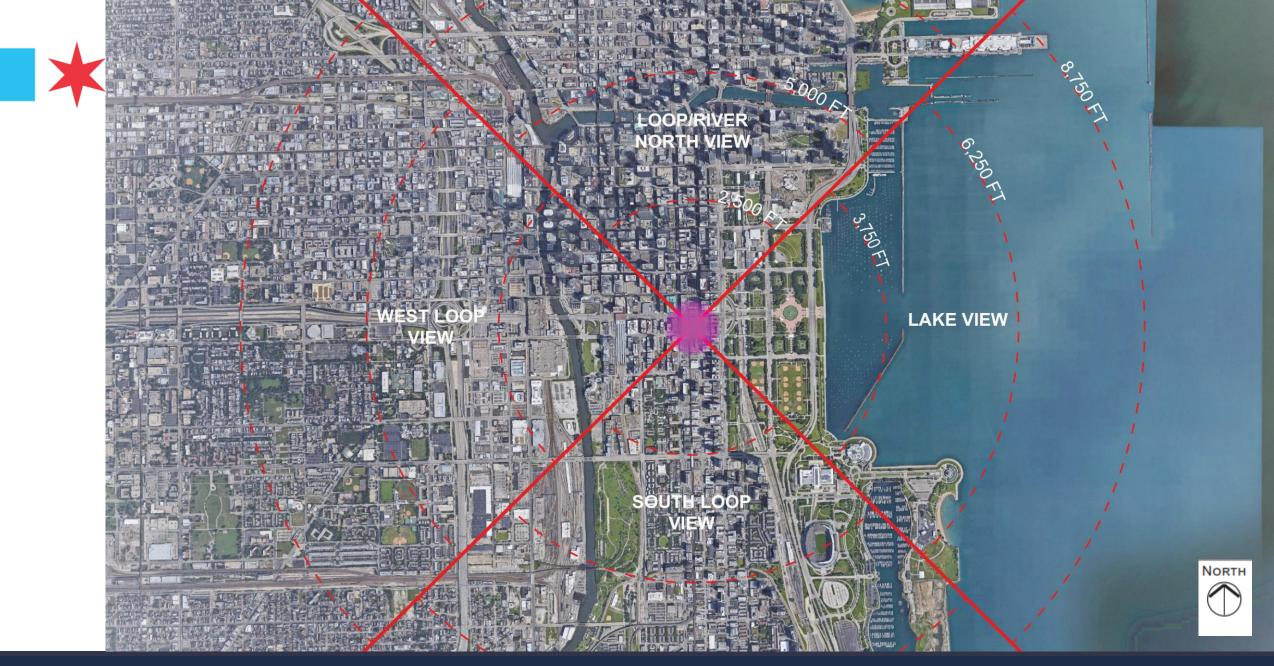
Demographics*

- 38,000 total population
- 41% residents age 20-49
- 33% age 50+
- 26% age 19 and under
- 1.9 average household size
- \$107,000 median income

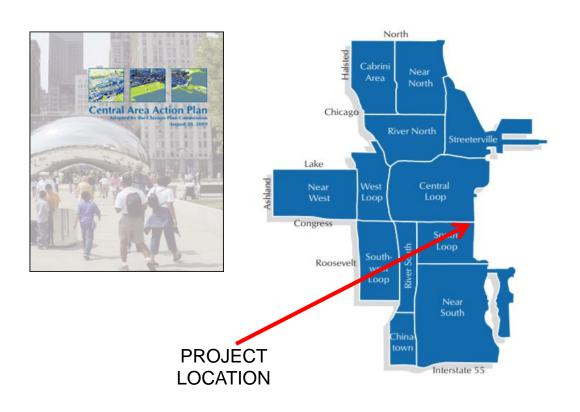
Cultural & Historic Context

- State St./Wabash Av. Commercial Corridor
- Ida B. Wells Dr. (Congress Parkway) Corridor
- Gateway to Grant Park, Buckingham Fountain, and the Lakefront
- Architectural, Historic and Cultural Assets including the Auditorium Theater, Congress Hotel, Historic Michigan Boulevard
- Educational Institutions, Libraries and Museums
- Dining, Tourism and Recreational hub





***** Planning Context



Chicago Central Area Action Plan (2009) Central Loop / South Loop 2020 Vision/Goals

- Area east of Dearborn should continue to be a vibrant mix of institutional, residential, hotel, entertainment and retail uses
- Residential projects should include ground-level retail to build upon and strengthen the pedestrian utilization of corridor
- Expand hotel segment between Millennium Park and McCormick Place
- Ida B. Wells (Congress Parkway) gateway enhanced to accommodate pedestrian mobility and safety while also maintaining its role as a key east/west vehicular arterial



 Lakefront Protection District Private-Use Zone

• Current Zoning: DX-12

Max Height: 420'

• **FAR**: 12.0

• **Bonus FAR:** 4.0

Overall FAR: 16.0

• Gross Site Area: 75,725 sq ft

• **Net Site Area:** 52,841.5 sq ft


Surrounding Land Uses:


Commercial


- Institutional (Colleges/Universities, Museums, Libraries)
- Residential
- Hotel
- Public Open Space





Pedestrian Context







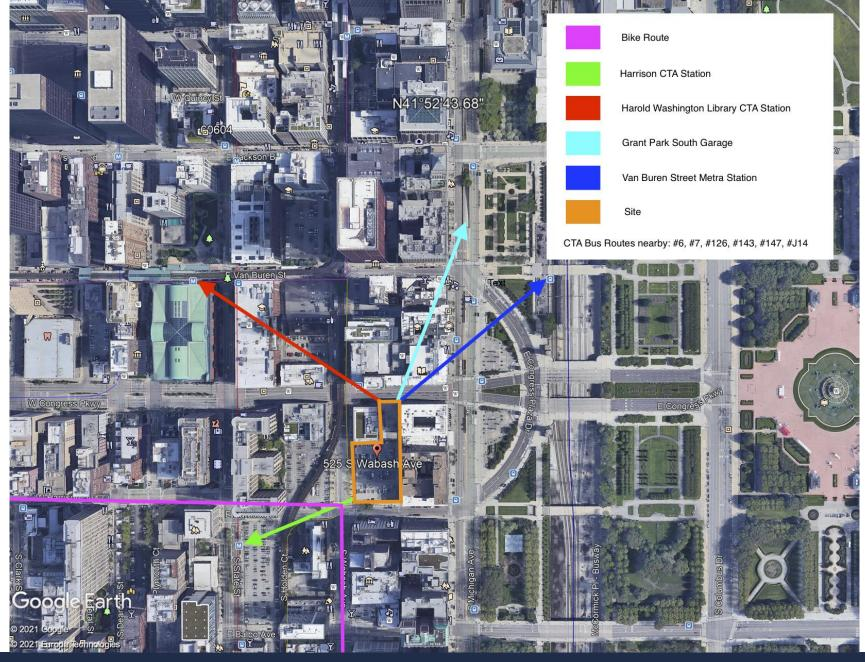






PEDESTRIAN CONTEXT – Congress Looking East and West / Harrison Looking East and West





* Project Timeline + Community Outreach

42nd Ward Development Review Process

- December 2019: Project submittal
- February 2020: Intake Meeting
- March June 2020: Review process and project modifications:
- December 2020 January 2021: Community Outreach
- January February 2021: Presentation to Near South Planning Board & Community follow-up
- June-July 2021: Project revisions, presentation to NSBP and re-approval

DPD PD Review Process

- July 2020: Intake Meeting
- August 2020 January 2021: DPD Review
- December 2020: PD Filing

Major Modifications Based on Aldermanic/Community/DPD Input

- Improved ground floor plan: creation of standing/loading zone areas, reconfiguration of interior loading area, reducing internal garage access width, and improvements to alley
- Reduction in hotel key counts
- Improved podium design, including significantly increased street activation on Wabash and Harrison
- Improvements to ground level public open space & landscaping

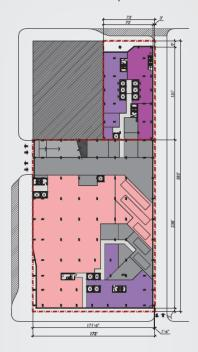


AUGUST 16[™], 2019



- SOUTH APARTMENT TOWER ENTRY ON HARRISON.
- MAIN RETAIL ON WABASH EXTENDED TO ESTABLISH CORNER PRESENSENCE ON HARRISON.
- RESTAURANT SAPCE ON IDA B.WELLS.
- NORTH ARPARTMENT AND HOTEL TOWER ENTRY ON IDA B. WELLS.
- GARAGE ENTRY OFF OF HARRISON.
- LOADING OFF OF EXISTING ALLEY.
- Curbside drop-off zones on Harrison, Wabash, and Ida B. Wells.

SEPTEMBER 24[™], 2019



- SOUTH APARTMENT TOWER ENTRY ON HARRISON.
- Main retail on Wabash and Harrison increased to two stories.
- RESTAURANT SPACE MOVED TO SECOND FLOOR AND INCORPORATED AS PART OF HOTEL EXPERIENCE.
- NORTH APARTMENT AND HOTEL TOWER ENTRY ON IDA B. WELLS.
- GARAGE ENTRY MOVED TO WABASH.
- Introduction of mid-block service drive to facilitate loading.
- CURBSIDE DROP-OFF ZONES ON WABASH, AND IDA B. WELLS.

APRIL 21ST, 2020



- SOUTH APARTMENT TOWER ENTRY ON HARRISON.
- GROUND FLOOR RETAIL FOOTPRINT RE-DUCED TO INCREASE SERVICE SPACES.
- Norht Apartments and Hotel Tower entry on Ida B. Wells.
- GARAGE ENTRY OFF OF WABASH.
- CURBSIDE DROP-OFF ZONES ON WABASH, IDA B. WELLS, AND ALLEY.

JULY 30[™], 2020




- SOUTH APARTMENT TOWER ENTRY ON HARRISON.
- GROUND FLOOR RETAIL ON WABASH
- North Apartment and Hotel Tower entry on Ida B. Wells.
- GARAGE ENTRY OFF OF WABASH.
- CURBSIDE DROP-OFF ZONES WABASH, IDA B. WELLS, ALLEY, AND MID-BLOCK SERVICE DRIVE.


AUGUST 3RD, 2021




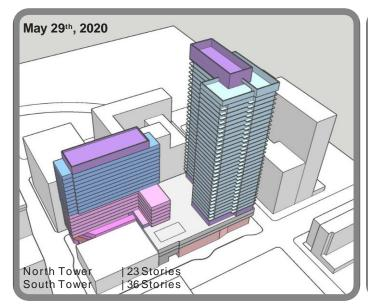
- SOUTH APARTMENT TOWER ENTRY ON HARRISON.
- . GROUND FLOOR RETAIL ON WABASH
- GROUND FLOOR RESTAURANT ON WABASH AND HARRISON.
- North Apartment and Hotel Tower entry on Ida B. Wells.
- . GARAGE ENTRY OFF OF WABASH.
- CURBSIDE DROP-OFF ZONES WABASH, IDA B.WELLS, ALLEY, AND MID-BLOCK SERVICE DRIVE.
- REDUCED CURB CUT AT MID-BLOCK SER-VICE DRIVE BY ADJUSTING PARKING RAMP ENTRY POINT.












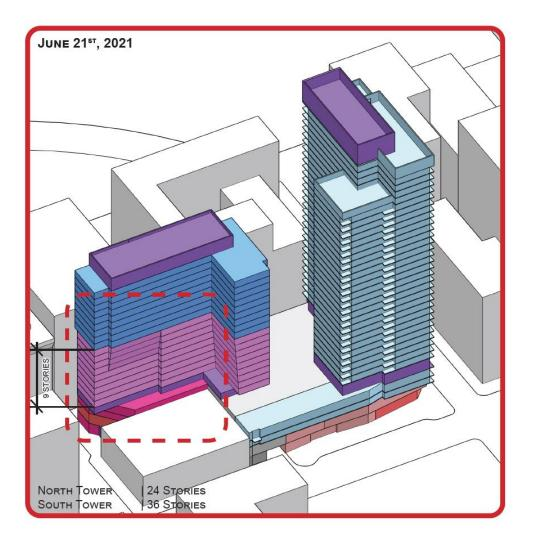































November 10th, 2020 - Views






Wabash Avenue

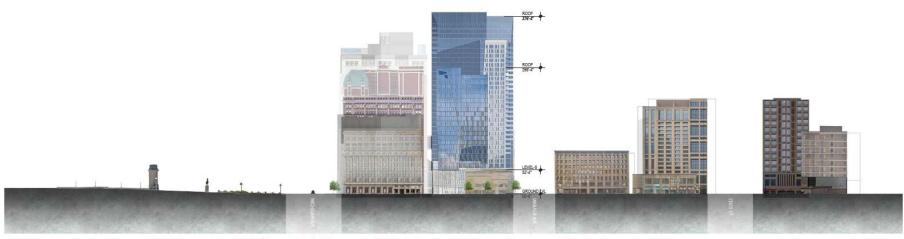






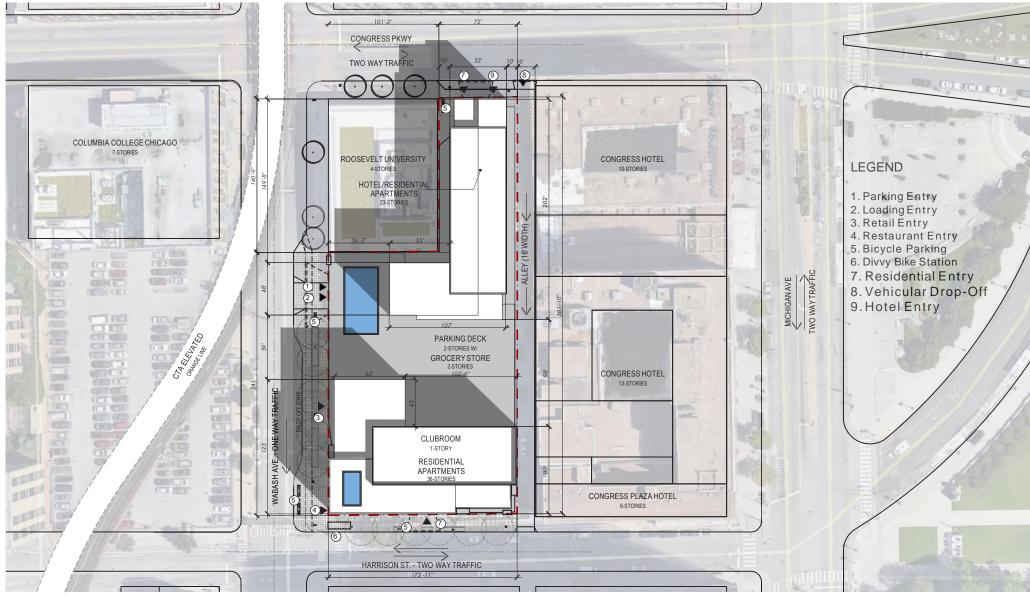


HARRISON STREET ELEVATION

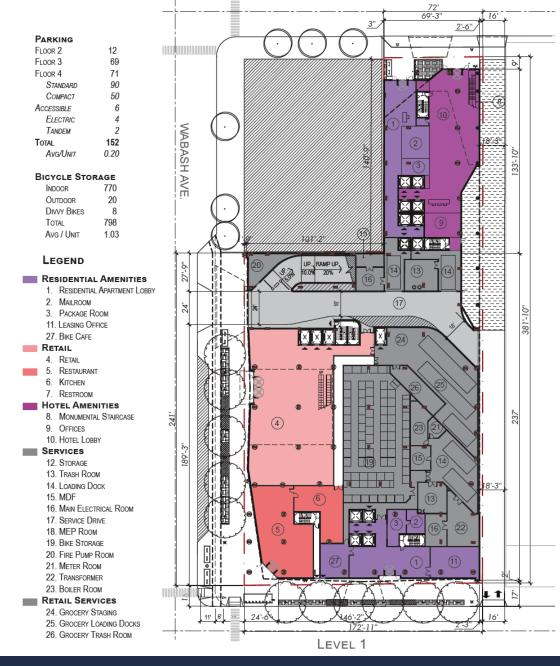


IDA B WELLS DR / CONGRESS PKWY ELEVATION













LEGEND

RESIDENTIAL

1. RESIDENTIAL UNITS

HOTEL AMENITIES

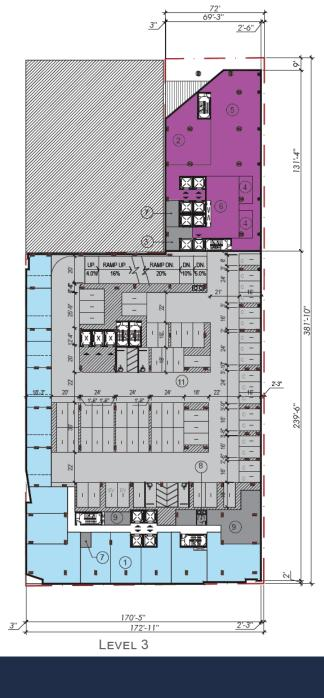
- Hotel Fitness
- STORAGE
- 4. Restrooms
- 5. Breakfast Cafe
- KITCHEN

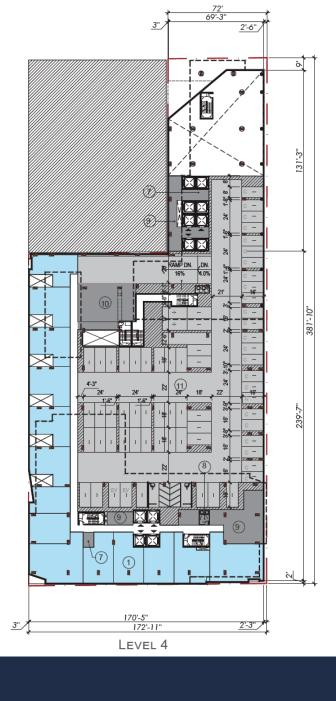
SERVICES

- MEP Room
- 8. TRASH ROOM
- 9. STORAGE
- 10. Pool Equipment Room

GARAGE

11. PARKING GARAGE







LEGEND

RESIDENTIAL

Residential Units

HOTEL

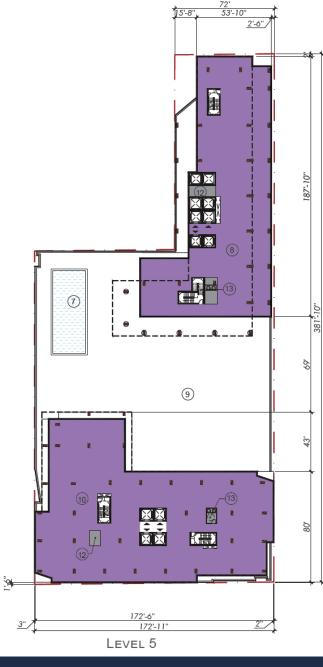
HOTEL KEYS

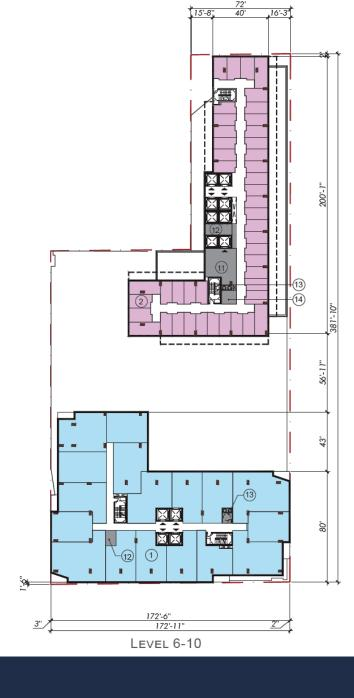
RESIDENTIAL AMENITIES

- 7. Pool
- 8. RESIDENTIAL AMENITY
- 9. AMENITY DECK
- 10. RESIDENTIAL CLUB ROOM FITNESS AMENITY


SERVICES

- 11. HOUSEKEEPING ROOM
- 12. MEP ROOM
- 13. TRASH CHUTE ROOM
- 14. VENDING



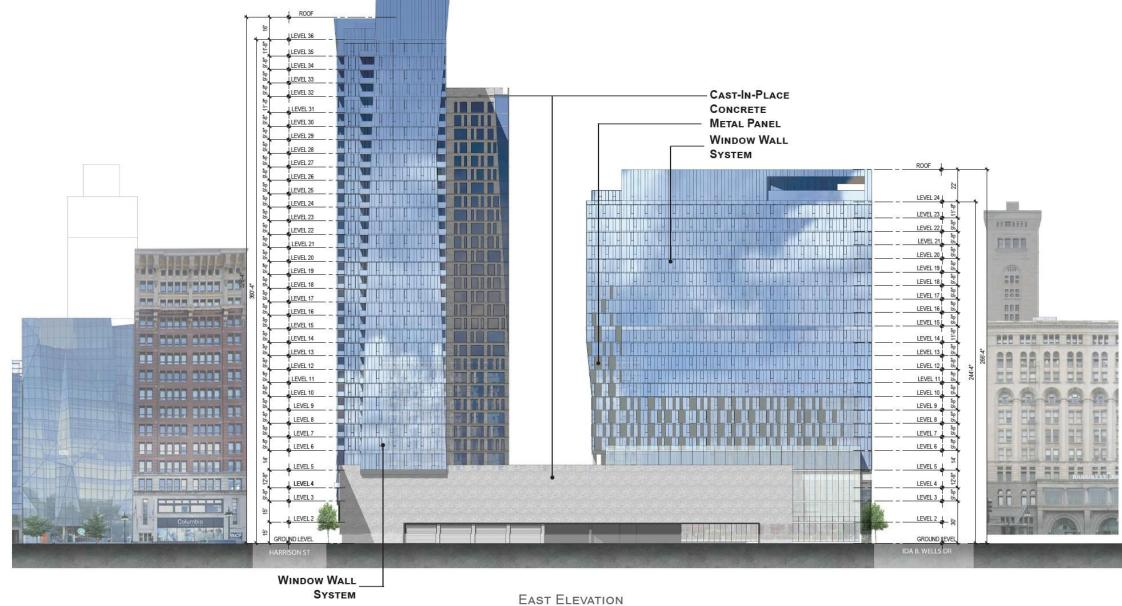







ROOF












South Elevation North Elevation





Night View of Wabash Avenue Facade





View of Harrison and Wabash Corner






View of Wabash Avenue Facade





Wabash Avenue Elevation



















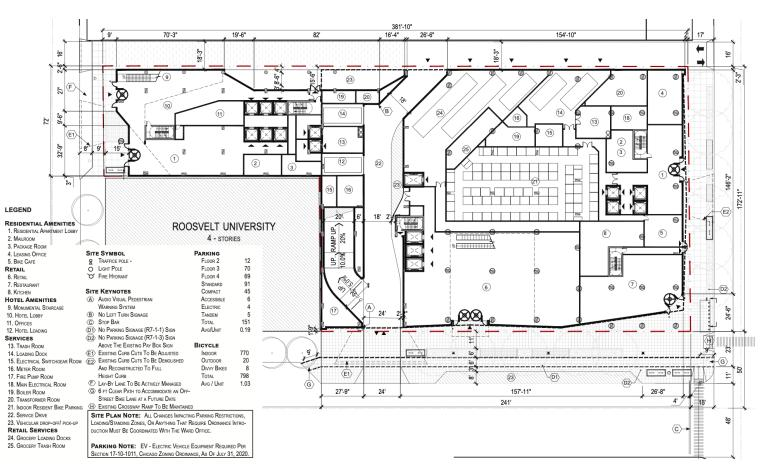
* Transportation, Traffic & Parking

17-8-0904-A:

The project promotes safe and efficient pedestrian, bicyclist & vehicular circulation by allocating all vehicular traffic into internal private drive and expanded public alley

Adequate bicycle and vehicle parking is provided on-site while promoting the site's Transit-Served Location.

Existing traffic patterns are respected and new traffic will be mitigated by the location of the internal private drive and curbside drop-off/pick-up zones.



17-8-0904-B:

All streets and sidewalks will be reconstructed per CDOT standards.

17-8-0904-C:

All parking is designed to be away from public view and will avoid pedestrian conflicts.

17-8-0904-D:

Existing alley, as improved, is utilized for egress for parking and for garage circulation and loading functions. Above grade parking levels are lined with active uses and architectural facades are articulated to screen parking from public view.



X Open Space & Landscape

17-8-0909-A:

Abundant open space will be provided at ground level and 5th level amenity terrace.

17-8-0909-B:

Open spaces are oriented to maximize the advantage of southern sun exposures. Ground level open spaces allow the public to navigate and gather around interior program functions.

17-8-0909-C:

The residential development provides fitness, open space, dog runs & recreational amenities.



5[™] LEVEL AMENITY TERRACE PLAN OVERLAID WITH SITE LANDSCAPING.



- Proposed development will meet or exceed the Chicago Sustainable Development Policy
- Green Globes 2- Globes along with additional strategies are targeted and at least 100 points will be obtained from these strategies.

Chicago Sustainable Development Policy 2017.01.12



Compliance Options	Points Required			Sustainable Strategies Menu																															
			Health	Energy						Stormwater						Landscapes				Green Roofs		Water		Transportation						Solid Waste	Work Force	Wild	life		
		ab			Choose one			Choose one		Choose										Choo	one	Choose one								П			Choos	e one	
Compliance Paths Options Without Certification	Starting Points	Number of Optional Points Required New Constructon / Substantal Rehab / Moderale Reh	1.1 Achieve WELL Building Standard	2.1 Designed to eam the Energy Star	2.2 Exceed Energy Code (5%)	2.3 Exeed Energy Code (10%)	2.4 Exeed Energy Code (25%)	2.5 Exeed Energy Code (40%)	2.6 Onsite Renewable Energy (3%)	2.7 Onsite Renewable Energy (5%)	3.1 Exceed Stormwater Ordinance by 25%	3.2 Exceed Stormwater Ordinance by 50%	3.3 100% Stormwater Infiltration	3.4 Sump Pump Capture & Reuse	3.5 100-year detention for lot-to-lot buildings	3.6 100-year Detention for Bypass	4.1 Working Landscapes	4.2 Natural Landscapes	4.3 Tree Planting	4.4 Achieve Sustainable Sites Certification	5.1 Green Roof 50-100%	5.2 Green Roof 100%	6.1 Indoor Water Use Reduction (25%) 6.2 Indoor Water Use Reduction (40%)		7.1 Proximity to Transit Service	7.2 Bikeshare Sponsorship	7.3 Bike Parking Residential	7.4 Bike Parking Commercial & Industrial	7.5 EV Charging Stations	7.6 EV Charger Readiness	7.7 CTA Digital Displays	8.180% Waste Diversion	8.2 Workforce Development	9.1 Bird Protection (Basic)	9.2 Bird Protection (Enhanced)
All Options Available	0	100 / 50 / 25	40	30	20	30	40	50	10	20	10	20	40	5	5	5	5	5	5	20	10	20	10	20	5	5	5	5	10	5	5	10	10	5	10
Options With Certification																																			
LEED Platinum	95	5/0/0	40	NA	NA	NA	NA	NA	NA	NA	10	20	40	5	5	5	NA	NA	NA	20	10	20	NA	NA	NA	5	NA	NA	NA	5	5	NA	10	5	10
LEED Gold	90	10/0/0	40	NA	NA	NA	NA	50	10	20	10	20	40	5	5	5	5	NA	5	20	10	20	NA	NA	NA	5	NA	NA	10	5	5	10	10	5	10
LEED Silver	80	20/0/0	40	NA	NA	NA	40	50	10	20	10	20	40	5	5	5	5	5	5	20	10	20	NA	20	NA	5	NA	NA	10	5	5	10	10	5	10
Green Globes 4-Globes Green Globes 3-Globes	90	10/0/0	40	NA NA	NA NA	NA NA	NA 40	50	10	20	10	20	40	5	5	5	5	NΑ	5	20	10	20	NA NA	NA NA	NA NA	5	NA NA	NA NA	10	5	5	10	10	5	10
Green Globes 3-Globes Green Globes 2-Globes		30/0/0		10.00	1034	10.0				į				5	5		5	100		20	_		1034		103	- 5		10.00	_	-5-	5	10			
Living Building Challenge	70 100	0/0/0	40 40	NA NA	NA NA	NA NA	40 NA	50 NA	10 NA	20 NA	10	20	40 40	5	5	5 5	NA	5 NA	5 NA	20	10 NA	20 NA	NA NA	20 NA	NA NA	5 NA	NA NA	NA NA	10 10	5 5	NA		10 10	5 5	10 10
Living Building Challenge Living Building Challenge Petal	90	10/0/0	40	NA NA	20	30	NA 40	50	NA NA	NA NA	10	20	40	5	5	5	NA 5	NA NA	NA 5	20	10	20	10	20	NA NA	NA 5	NA NA	NA NA	10	5	NA 5	NA 10	10	5	10
Enterprise Green Communities*	80	20/0/0	40	NA NA	NA.	NA	NA	NA.	10	20	10	20	40	1	5	5	5	5	5	20	10	20	10	20	NA 5	5	NA NA	NA NA	10	5	5	10	10	5	10
PassiveHouse	70	30/0/0	40	NA NA	NA NA	NA NA	NA NA	NA NA	10	20	10	20	40	5	5	5	5	5	5	20	10	20	10	20	5	5	NA 5	NA 5	10	5	5	10	10	5	10
*only available to affordable housing						1303	1975	1975	10	20					·	·		ŭ	J	20		20	10	20	,	,	,	J		,	J			J	10





Affordable Requirements Ordinance

- The proposal is located in a downtown district and has a total of 777 units
- The ARO obligation is **78 ARO Units** to be provided on-site (10% of 777 rounded up)
- Affordable to households earning no more than 60% AMI
- 39 studios, 26 one-bedrooms, 6 two-bedrooms, 7 three bedrooms



*

GENERAL CONTRACTOR & DEVELOPER MBE/WBE STRATEGY

- General Contractor will generate awareness and hiring among interested and qualified local contractors, minority and women-owned firms
- Encourage all awarded contractors to identify and utilize second and third tier MBE/WBE subcontractors, vendors & suppliers

PROJECT FACTS:

- Project Cost: ~ \$350 Million
- Construction Jobs: ~ 400
- Permanent Jobs: ~ 200
- Neighborhood Opportunity Fund Contribution: ~ \$3.65
 Million
- Local Impact Fund Contribution: ~ \$365,000
- Annual Tax Contribution: ~ \$6,000,000





Lake Michigan and Chicago Lakefront Protection Ordinance – Purposes and Policies

- 1. Complete the publicly owned and locally controlled park system along the entire lakefront
- 2. Maintain and enhance the landscaped, spacious, and continuous character of the lakeshore parks
- 3. Continue to improve the water quality and ecological balance of Lake Michigan
- 4. Preserve the cultural, historical, and recreational heritage of the lakeshore parks
- 5. Maintain and improve the formal character and open water vista of Grant Park with no new above-ground structures permitted
- 6. Increase the diversity of recreational opportunities while emphasizing lake-oriented leisure activities
- 7. Protect and develop natural lakeshore park and water areas for wildlife habitation
- 8. <u>Increase personal safety</u>
- 9. Design all lake edge and lake construction to prevent detrimental shoreline erosion
- 10. Ensure a harmonious relationship between the lakeshore parks and community edges but in no instance allow private development east of Lake Shore Drive
- 11. Improve access to lakeshore parks and reduce vehicular traffic on secondary park roads
- 12. Strengthen the parkway characteristics of Lake Shore Drive
- 13. Ensure all port, water supply, and public facilities are designed to enhance lakefront character
- 14. Coordinate all public and private development within the water, park, and community zones



DPD recommends that the proposed Residential-Business Planned Development is appropriate for the following reasons:

- 1. It complies with all Planned Development standards and guidelines (17-8-0900 and 17-13-0609-A);
- 2. It is compatible with the character of the surrounding area in terms of uses, density and building scale (17-13-0609-B). The materials, uses and density of the project are consistent with the surrounding land uses and the goals and objectives of the Central Area Action Plan (2009);
- 3. Public **infrastructure facilities and city services will be adequate** to serve the proposed development at the of occupancy (17-13-609-C);
- 4. The proposal is **compatible with surrounding zoning** (17-13-308-D). The existing planned development and new use proposed is compatible with other zoning districts including the planned developments and the proposed uses are permitted in the current/proposed underlying zoning classification of DX-12;
- 5. The proposal **promotes transit, pedestrian and bicycle use, ensures accessibility** for persons of all mobilities and minimizes conflicts with existing traffic patterns in the vicinity (17-8-0904-A1)