



CHICAGO PLAN COMMISSION Department of Planning and Development

Montrose Harbor Bridges

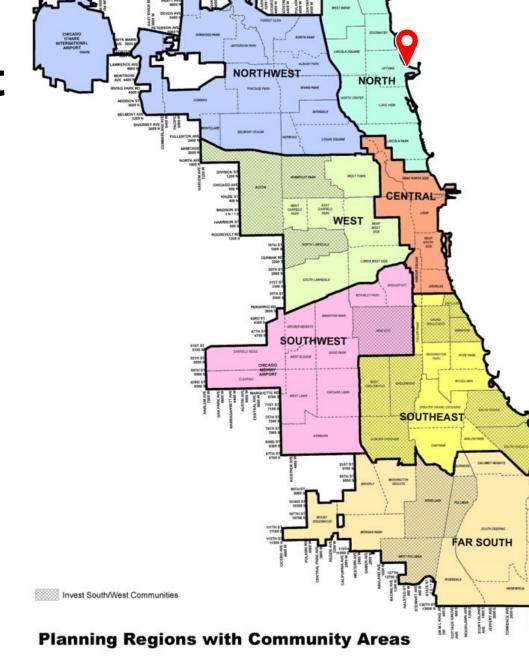
Montrose Ave, Simonds Dr, and Wilson Dr. in Lincoln Park (46 Ward)

CDOT



X Community Area Snap Shot

- North Region
- Uptown Community Area
- 46th Ward Alderman Cappleman
- POS-1 zoning







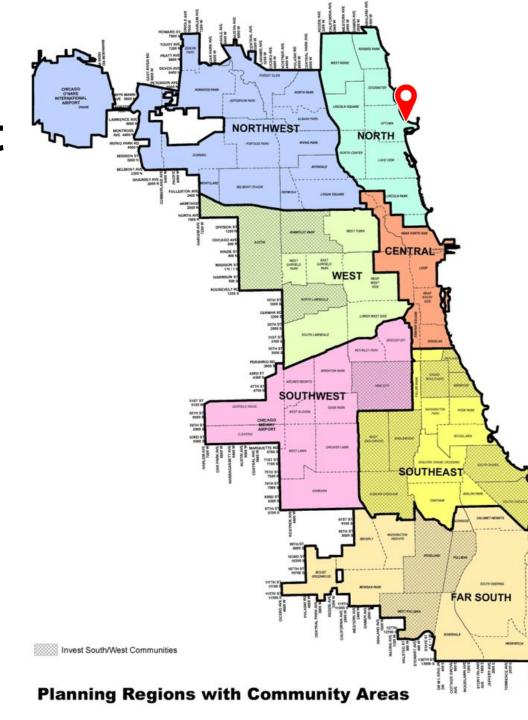
X Community Area Snap Shot

COMMUNITY AREA INFORMATION:

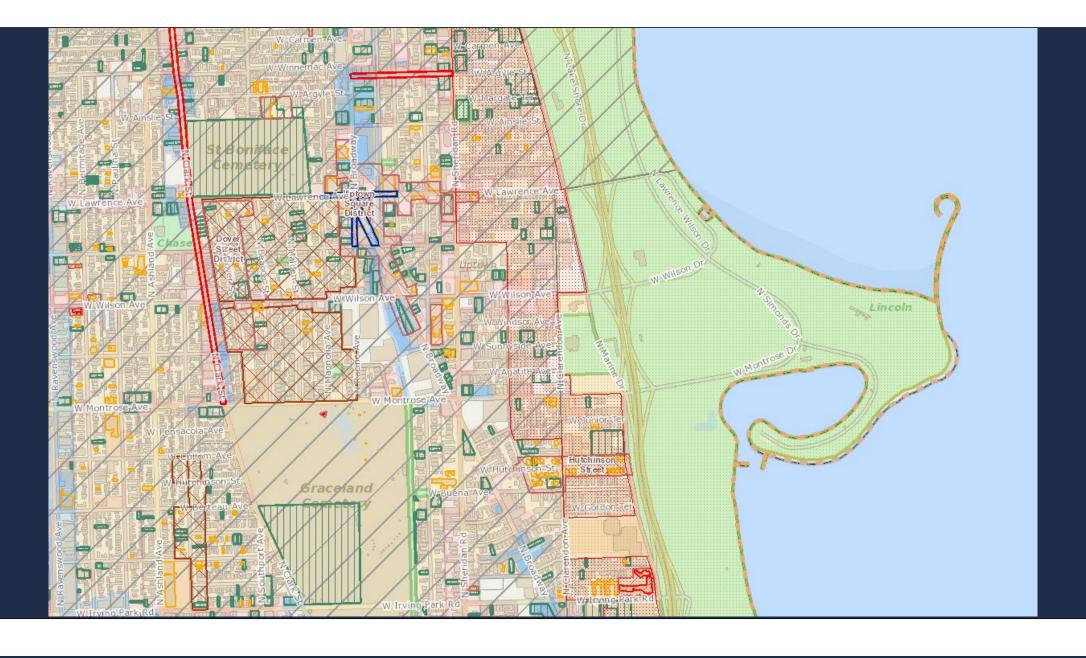
- **Uptown Community**
- Total Population: 58,424
 - 54.1% White non-Hispanic
 - 15.1% Hispanic or Latino
 - 17.5% Black non-Hispanic
 - 9.9% Asian non-Hispanic
- Median Income: \$51,889

SOURCE: CMAP COMMUNITY DATA SNAPSHOT; UPTOWN, CHICAGO COMMUNITY AREA, JUNE 2020 RELEASE













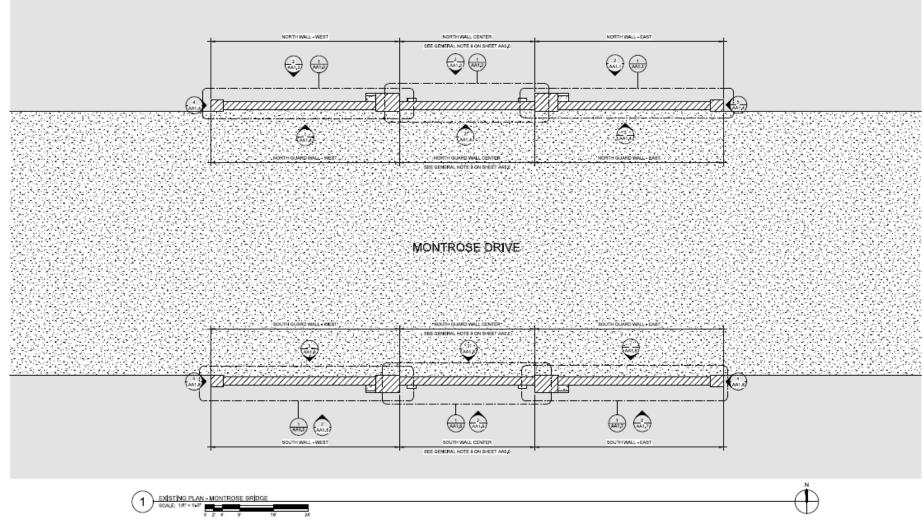








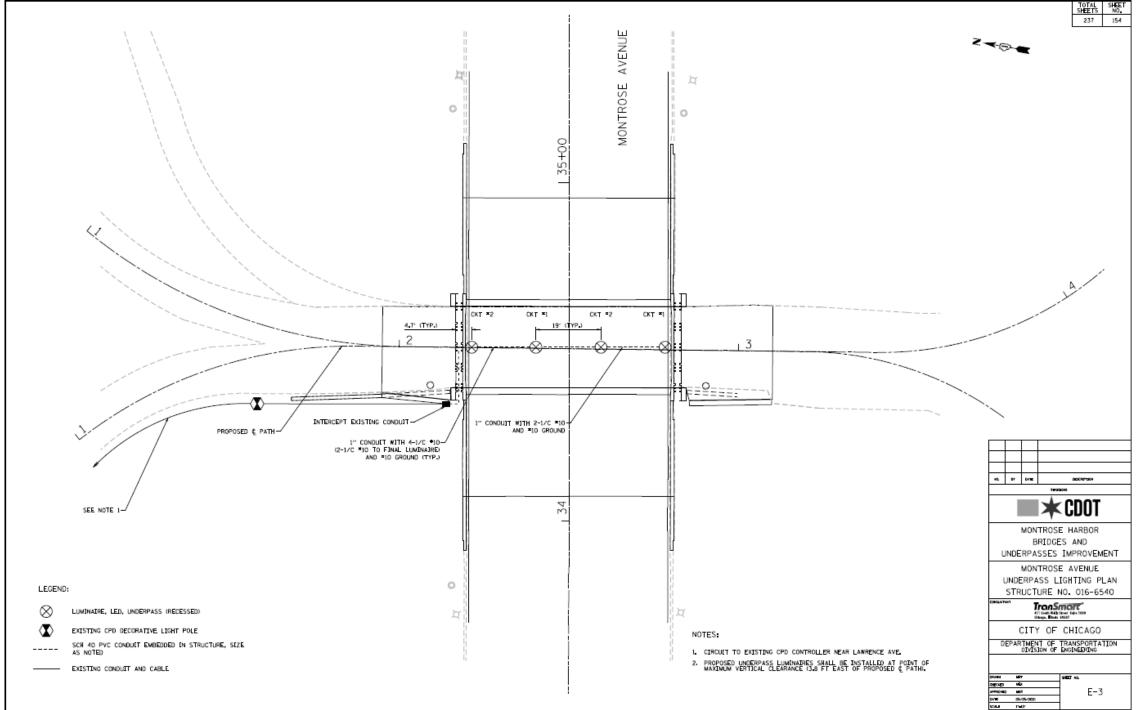
TOTAL SHEET NO. 237 189

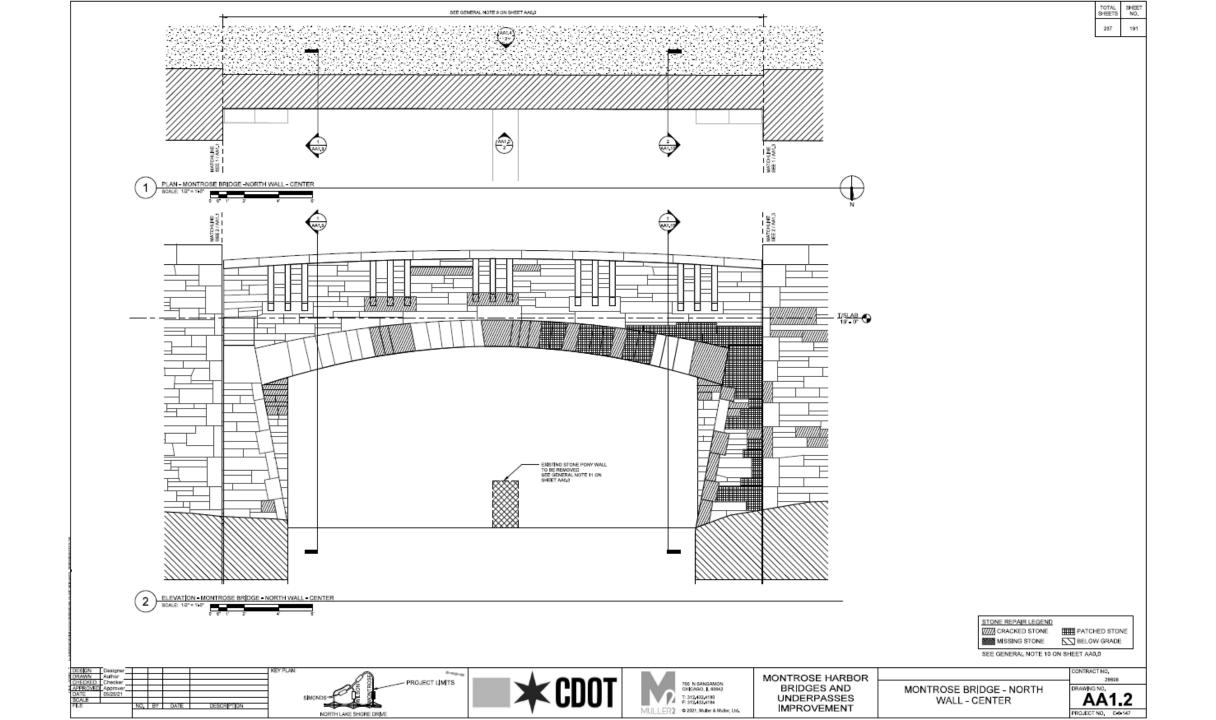


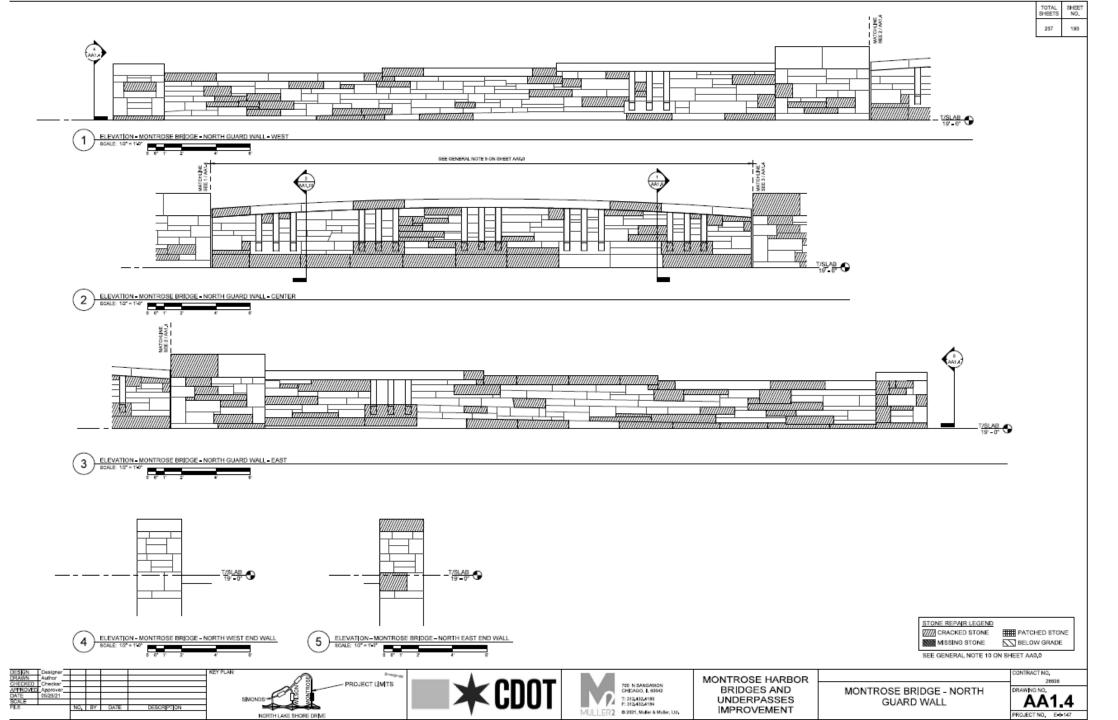
SCOPE OF WORK - MONTROSE BRIDGE

- REMOVE STRUCTURE AND STONES ON ARCHWAY BETWEEN BUT NOT INCLUDING PILASTERS, STONES TO BE SALVAGED,
- REPLACE STONES ON NEW STRUCTURE,
- REPAIR CRACKED, MISSING AND PATCHED STONES AS WELL AS REPAIRS AS NOTED.









- The project will provide modernized, completely accessible structures to continue open access to the Lakefront.
- The project will create an estimated 80 construction jobs.
- The CDOT's Goals are: 27% Participation from Qualified Minority Business Enterprises and 6% Participation from Qualified Women Business Enterprises.



Lakefront Protection - 14 Policies

- 1. Complete the publicly owned and locally controlled park system along the entire lakefront
- 2. Maintain and enhance the landscaped, spacious, and continuous character of the lakeshore parks
- 3. Continue to improve the water quality and ecological balance of Lake Michigan
- 4. Preserve the cultural, historical, and recreational heritage of the lakeshore parks
- 5. Maintain and improve the formal character and open water vista of Grant Park with no new aboveground structures permitted
- 6. Increase the diversity of recreational opportunities while emphasizing lake-oriented leisure activities
- 7. Protect and develop natural lakeshore park and water areas for wildlife habitation
- 8. Increase personal safety
- 9. Design all lake edge and lake construction to prevent detrimental shoreline erosion
- 10. Ensure a harmonious relationship between the lakeshore parks and community edges but in no instance allow private development east of Lake Shore Drive
- 11. Improve access to lakeshore parks and reduce vehicular traffic on secondary park roads
- 12. Strengthen the parkway characteristics of Lake Shore Drive
- 13. Ensure all port, water supply, and public facilities are designed to enhance lakefront character
- 14. Coordinate all public and private development within the water, park, and community zones



X DPD Recommendations

The Department of Planning and Development recommends that this application, being in conformance with the provisions of the Lake Michigan and Chicago Lakefront Protection Ordinance, be approved, subject to compliance with the Plans and Exhibits presented before you today.