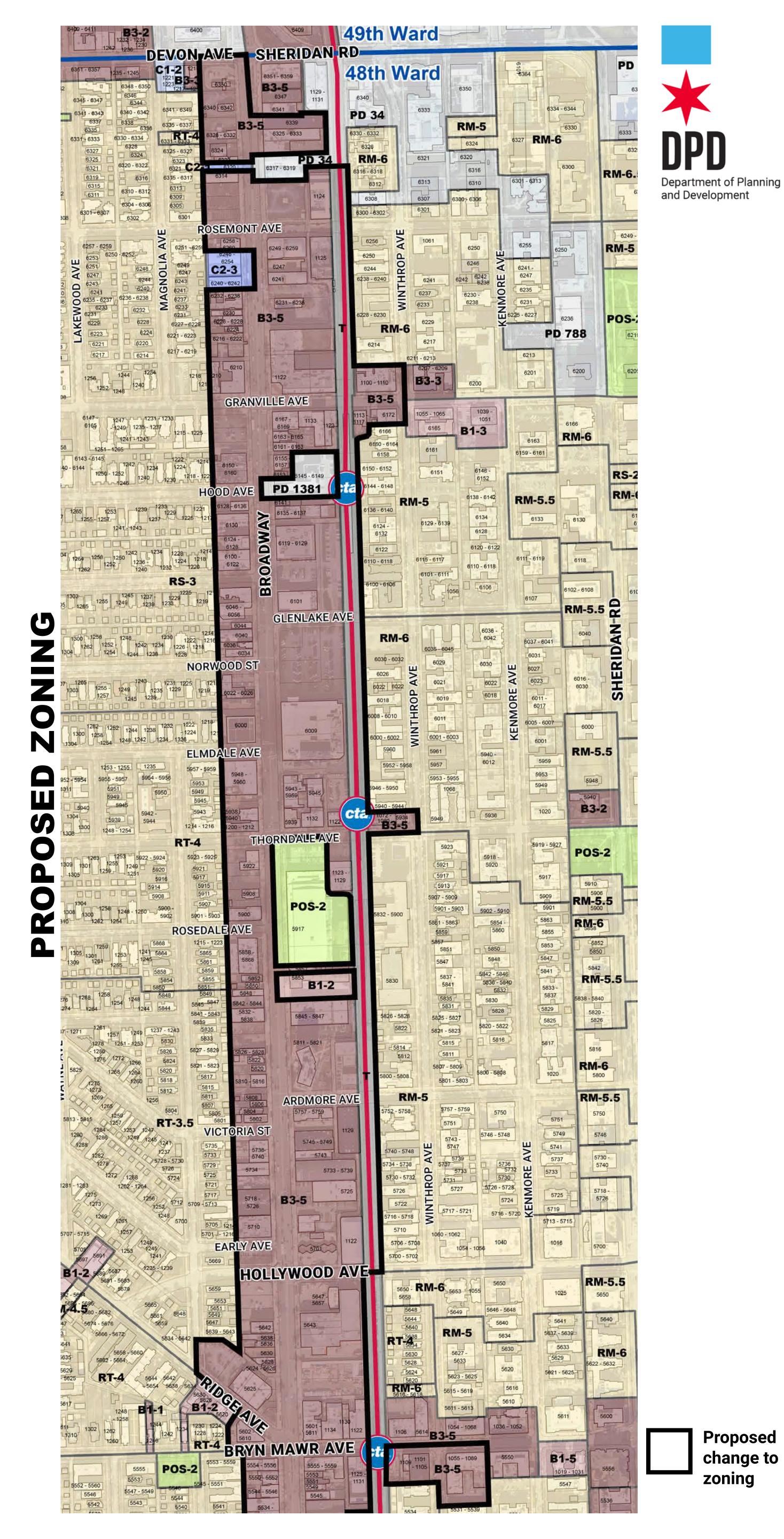
PD 1372 B3-5 409 49th Ward DEVON-AVE-SHERIDAN RD-C1-2 48th Ward 6348 - 6350 B3-5 6345 - 6347 6344 40 6342 6334 - 6344 6341 - 6349 6340 - 6342 PD 34 B3-1 6338 6339 6335 - 6337 RM-5 6325 - 6333 6330 - 6332 6330 - 6334 RM-6 C2-3 6324 6328 6325 - 6327 6324 6320 RM-6 6325 6320 - 6322 6316 RM-6. 6316 6310 6310 - 6312 6308 6307 B3-3 6304 - 6306 6301 C2-3 6301 - 6307 6300 -6302 6302 ROSEMONT AVE 6249 -1061 6255 RM-5 6250 6249 6247 6243 6241 6237 6237 6233 6233 C2-3 6247 6235 6231 6231 6225 - 6227 6241 6235 - 6237 6233 6231 6229 6241 6240 - 6242 6231 - 6235 6238 POS-6226 - 6228 6224 PD 788 6216 - 6222 6220 6217 6217 - 6219 6214 6211 - 6213 C1-5 6200 6201 B3-3 6200 1100 - 1110 1240 B1-3 -GRANVILLE-AVE B2-3 B1-3 B1-31113 1055 - 1065 1051 -1249 1235 - 1237 6165 B1-3 RM-6 B1-2 6163 - 616 6163 0 - 8144 1250 - 1252 1234 1224 1218 - 12 1240 1230 1218 - 12 6159 - 6161 6151 RS-2 6152 HOOD AVE PD 1381 RM-6138 - 6142 RM-5.5 RM-5 6134 6133 6130 6129 - 6139 6128 6119 - 6129 6120 - 6122 6122 1264 1258 1250 1242 1234 1228 1218 1262 1252 1240 1232 1220 6111 - 6119 6115 - 6117 6118 6110 - 6118 6101 - 6111 6102 - 6108 6107 RM-5.5 GLENLAKE AVE B1-3 6040 1300 1258 1248 1230 1222 1216 6040 1262 1252 1242 1234 1226 1218 6036 C-1 - 2 304 1254 1254 1238 1228 6034 RM-6 6042 ELMDALE AVE RM-5.5 5953 B3-2 1020 5936 THORNDALE AVE 5919 - 5927 POS-2 5907 - 5909 RM-5.5 5902 - 5910 RM-6 ROSEDALEAVE 5853 5841 RM-5.5 5829 5845 - 5847 5825 5820 - 5822 5821 - 5823 RM-6 RM-6 1020 RM-5.5 ARDMORE AVE 5745 - 5749 5733 - 5739 1122 EARLY AVE HOLLYWOOD AVE RM-5.5 5650 - RM-6 5653 1055 **C2-5**5647 5857 1025 RM-5 5634 5637 - 5639 RT-4 5633 5629 RM-6 5628 5624 5620 **RM-6** 5618 - 5618 5621 - 5625 5611 MAWR AVE B1-5 5555 - 5559 5553 5551 5549 5545 C1-5 T B1-5



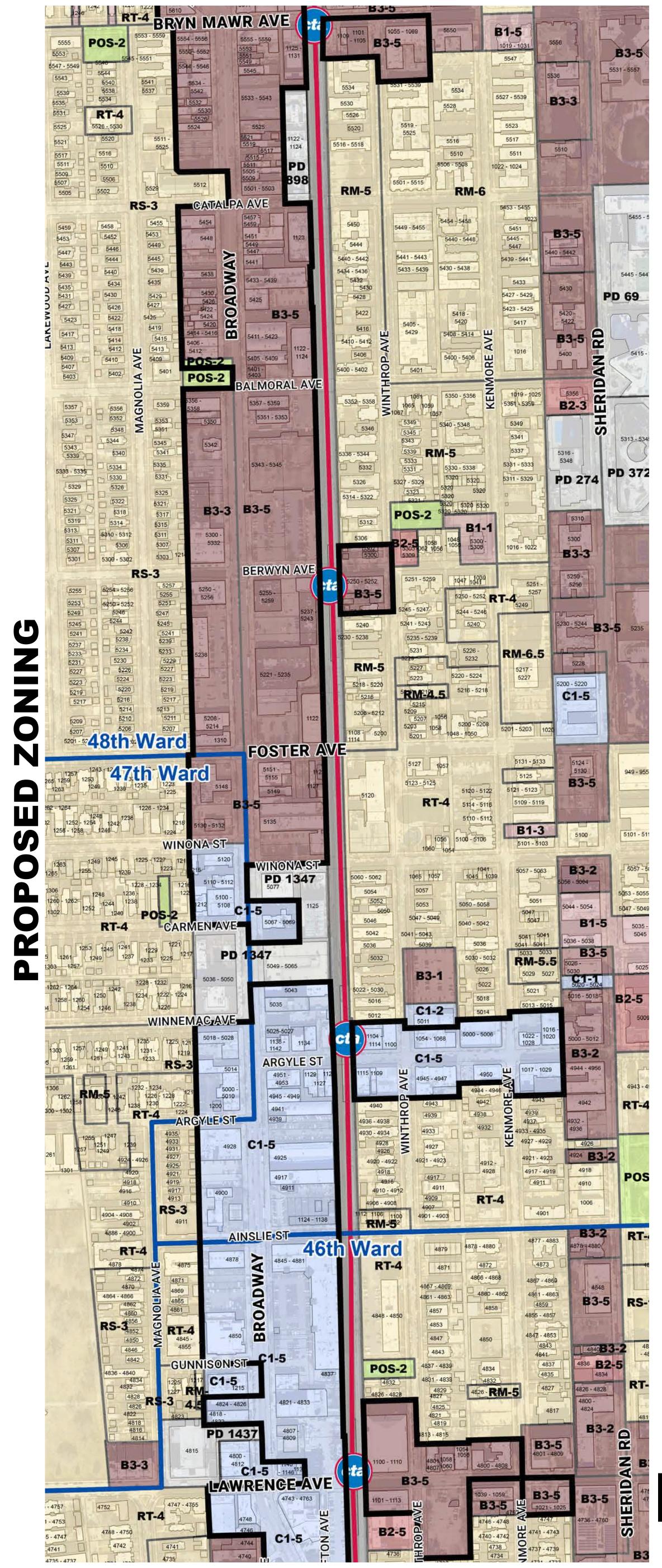


zoning



RT-4 BRYN MAWR AVE B1-5 POS-2 5555 C1-5 **B3-5** 5547 5531 - 5557 5545 B1-3 5540 5542 5527 - 5539 5533 - 5543 **B3-3** 5530 RT-4 5526 5526 5524 5526 - 5530 5523 5525 B1-2 5517 5516 5516 - 5518 5510 5510 5511 1022 - 1024 5501 - 5503 RM-5 RM-6 CATALPA AVE RS-3 5453 - 5455 5458 5451 **B3-5** 5440 - 5448 5444 5447 440 - 5442 5441 - 5443 5445 B1-2 5439 - 5441 5430 - 5438 5439 5433 - 5439 5432 5433 B3-3 5427 - 5429 PD 69 5423 - 5425 5425 5417 B3-5 5406 -C1-2 5405 - 5409 B3-3 5402 POS-2 LMORAL AV 5356 5357 - 5359 5359 B2-3 5356 B.3-3 5352 5351 - 5353 5349 5345 5342 5337 5341 5340 5348 5335 5331 - 5333 5343 - 5345 5330 - 5338 PD 372 5331 5311 - 5329 PD 274 5327 - 5329 5326 B1-3 5318 POS-2 5310 5314 5315 5310 - 5312 5300 -5300 **B3-3** 5300 - 5302 BERWYN AVE RS-3 5250 -5256 5250 - 5252 RT-4 5249 5255 -5259 5250 - 5252 **B1-2** 5247 5244 5245 5241 - 5243 RM-6.5 5228 5230 5220 - 5224 5200 - 5220 5216 - 5218 RM-4.5 C1-5 5217 5209 1056 5200 - 5208 5201 1058 1048 - 1050 5206 - 5212 5201 - 5203 1020 520 48th Ward FOSTER AVE 5131 - 5133 5124 -5130 949 - 955 5125 B3-5 5123 - 5125 5121 - 5123 RT-4 5109 - 5119 5114 - 511B 1218 5130 - 5132 B1-3 5101 - 511 WINONAST WINONAST 5057 -**B3-2** 5057 - 5063 PD 1347 5060 - 5062 1248 1236 1238 1244 1238 POS-2 5054 5100 -5051 5108 5050 - 5058 B1-2 5044 - 5054 5047 - 5049 CARMEN AVE B1-5 5040 - 5042 5035 -36 - 5038 5036 5036 PD 1347 5032 5030 - 5032 RM-5.5 **B3-1** 5020 - 5024 5022 B2-5 C1-2 WINNEMAGAVE 000 - 5012 B3-2 B3-2 **ARGYLE ST** RS-3 4953 1232 - 1234 1226 - 1228 1238 | 1230 | 12 4945 - 4949 ARGYLE ST C2-3 4926 4924 B3-2 4917 4918 4910 4916 RT-4 4906 - 4908 RS-3 4901 4904 - 4908 4901 - 4903 AINSLIE ST 46th Ward 4878 - 4880 4879 4878 4867 - 4869 4861 - 4863 4861 - 4863 B3-5 B3-3 **⋖** RS-4859 4855 - 4857 RS-34852 BR 4847 - 4853 4843 4841 4837 4846 4842 C2-3 -GUNNISONIST POS-2 4836 - 4840 4834 4832 4835 4827 4826 - RM-5 4826 - 4828 4825 4821 4819 4817 B3-2 QX B 4818 4816 4814 PD 1437 B3-5 B3-3 C1-5 1146¹¹³ LAWRENGE AVE **B3-3** SHERID B3-5 W 1 - 4757 1 - 4753 5 - 4747 4741 4735 - 4737 TON AVE RT-4 ROP

B2-5



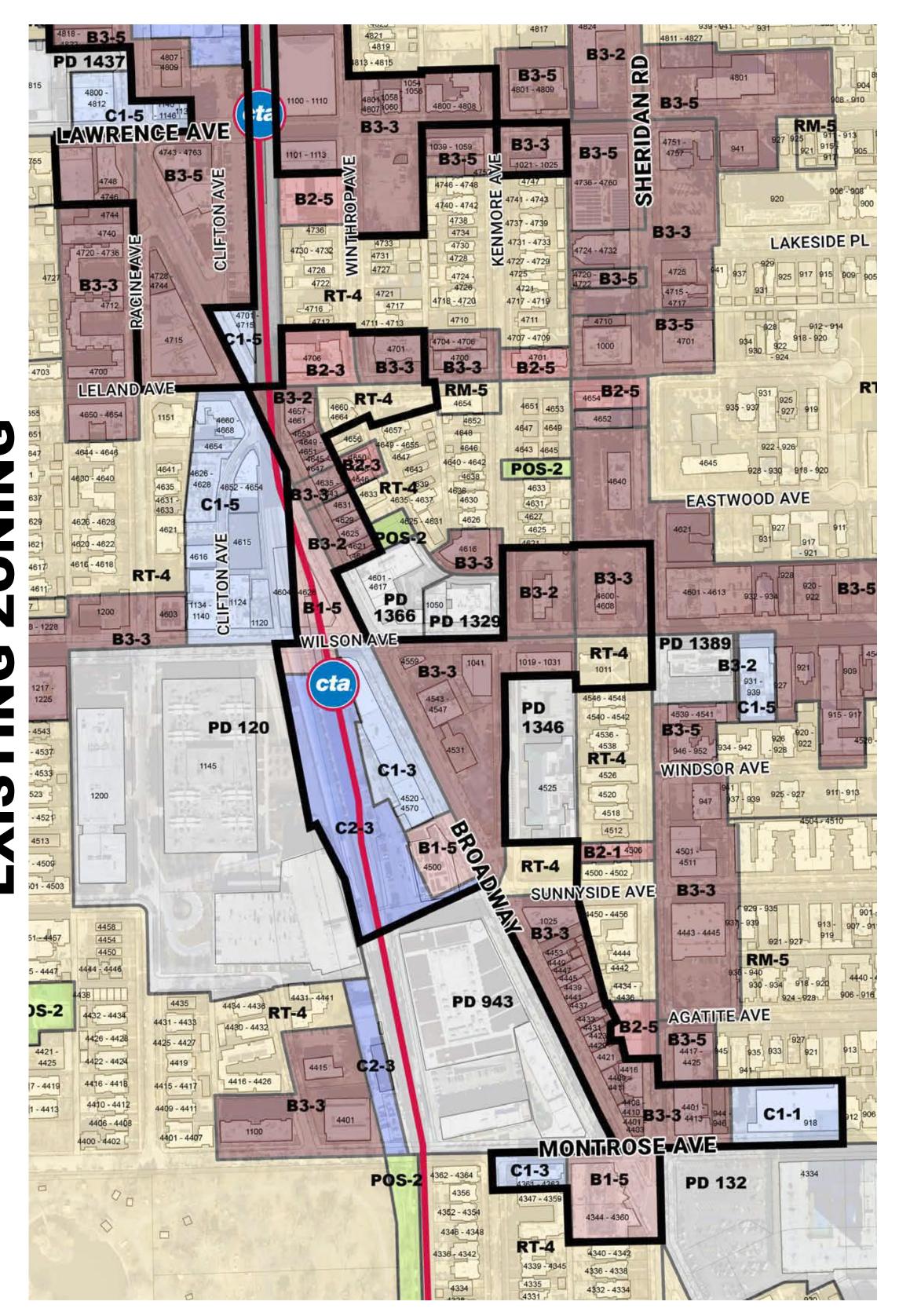


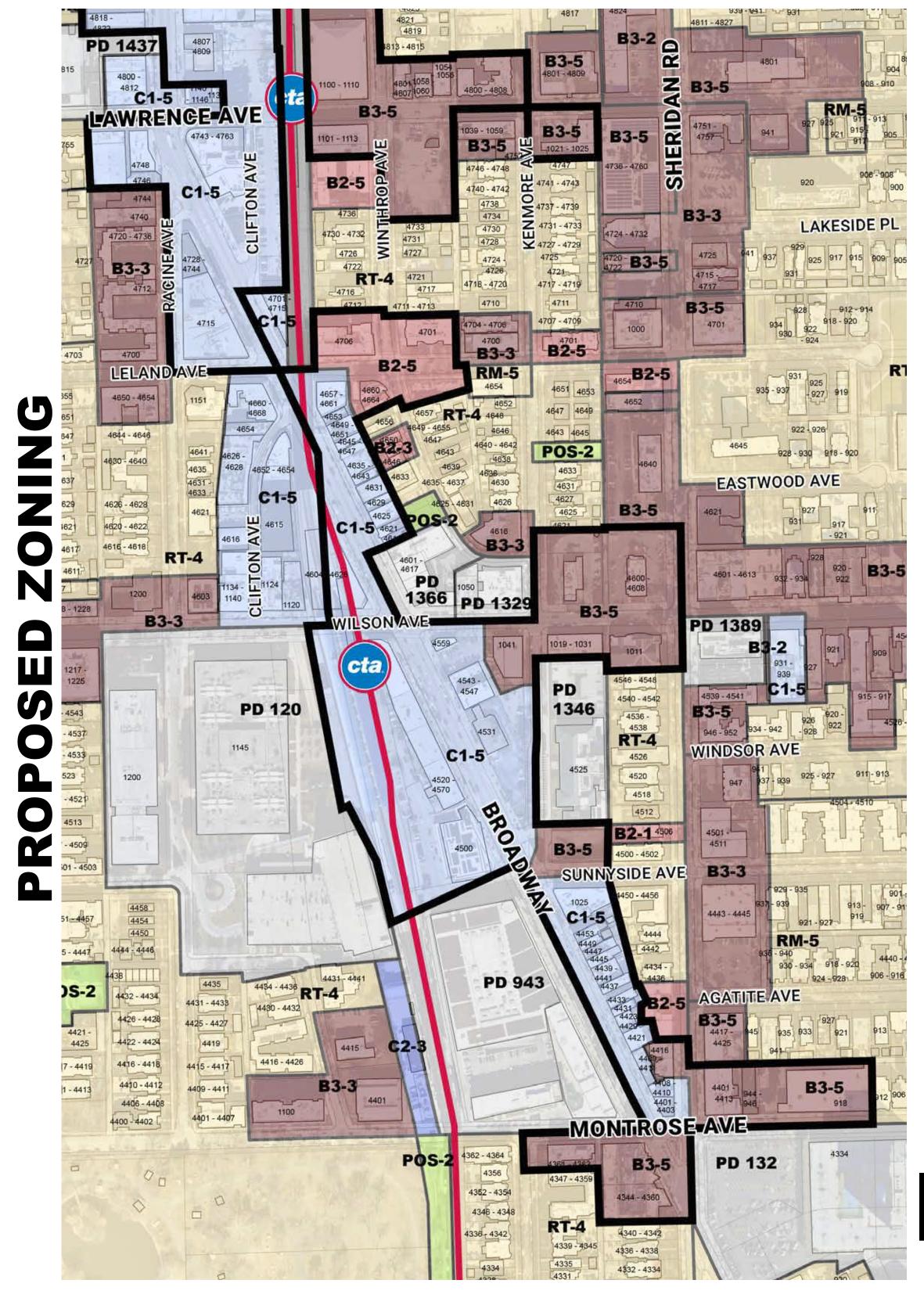




4748 - 4750

4742





Proposed change to zoning

Department of Planning

and Development

NOTE:

Properties at 6320 N Broadway, 6240-6250 N Broadway, and 5835 N Broadway were omitted in this proposed zoning map amendment because they active projects currently finalizing their approvals.

6320 N Broadway and 6240-6250 N Broadway are intended to be rezoned to B3-5 after their approvals are complete

5853 N Broadway will become a Planned Development once finalized.

PEDESTRIAN STREETS:



