### 2009-2013

### AFFORDABLE HOUSING PLAN

Keeping Chicago's neighborhoods affordable.







### 2010 Third Quarter Progress Report

### July-September

City of Chicago Richard M. Daley, Mayor





### LETTER FROM THE COMMISSIONER

We are pleased to submit the 2010 Third Quarter Progress Report, which presents the Department of Community Development's progress on the goals set forth in the City's fourth Affordable Housing Plan for the years 2009-2013.

Through the third quarter of 2010 the Department has committed over \$315 million to support over 7,000 units of affordable housing. This represents 77% of our resource allocation goal and 76% of our units assisted goal.

In the third quarter, the Department approved financing for four multifamily developments. DCD also hosted two Fix Your Mortgage events and one Borrower Outreach event, providing opportunities for over 750 Chicago homeowners to work with lenders and counselors to prevent foreclosure. DCD also hosted the 7th Annual Chicago Rents Rights Expo, assisting 150 renters and landlords.

Despite continued challenges with the housing and lending markets, the Department continues to make progress toward meeting our annual goals under our three main categories of work: Create and Preserve Affordable Rental Housing, Promote and Support of Homeownership, and Improve and Preserve Homes.

As always, we would like to thank all our partners for their continued support and cooperation. With their efforts we continue to progress in our goals to create and preserve affordable housing for Chicago residents

Christine Raguso Acting Commissioner

Christino Kaguss

Ellen Sahli First Deputy Commissioner





### TABLE OF CONTENTS

### INTRODUCTION PAGE Creation and Preservation of Affordable Rental Units 2 Multifamily Rehab and New Construction Promotion and Support of Homeownership 6 Improvement and Preservation of Homes 7 Policy and Legislative Affairs 8 **APPENDICES** Production 10. Multifamily Mortgage Revenue Bond 1. Estimates of Production Commitments 2. Commitments and Production 11. Multifamily Land Commitments Comparison to Plan 12. Donations Tax Credits Commitments 3. Units Accessing Multiple Benefits 13. Chicago Low-Income Housing Trust Fund 4. Summary of Multifamily Developments Commitments • Naomi & Sylvester Smith Senior Living Center 14. Troubled Buildings Initiative (Multi-family) • Independence Apartments (Westside Village) 15. Troubled Buildings Initiative (Condominiums) • Roseland Village 16. New Homes for Chicago Commitments • Hope Manor (Westside Veterans of America) 17. TIF Neighborhood Improvement Program 5. Loan Closings Report (Single-family)

### REFERENCE

1602 Exchange

Assistance Program

1. Chicago Metropolitan Area Median Incomes

9. Low-Income Housing Tax Credit Commitments/

6. Multifamily Loan Commitments/ Tax Credit

7. Multifamily MAUI Commitments

8. Multifamily TIF Commitments

2. City of Chicago Maximum Affordable Monthly Rents





18. Historic Chicago Bungalow Initiative

21. Neighborhood Stabilization Program

23. CHA Plan for Transformation Commitments

20. Neighborhood Lending Program

22. Density Bonus Commitments



### INTRODUCTION

his document is the 2010 Third Quarter Progress Report on the Chicago Department of Community Development's fourth Affordable Housing Plan, 2009-2013.

For 2010, DCD projected commitments over \$407 million to assist 9,523 units of housing.

Through the third quarter of 2010, the Department has committed over \$315 million in funds to support over 7,000 units, which represents 77% of the 2010 resource allocation goal and 76% of the 2010 unit goal.





1

### CREATION AND PRESERVATION OF AFFORDABLE RENTAL UNITS

In 2010, the Department has a goal to commit over \$306 million to support more than 6,300 units of affordable rental housing using loans for new construction or rehab, and rental subsidies.

Through the third quarter of 2010, DCD committed over \$276 million in resources to support over 5,000 units. These numbers represent 90% of the 2010 multifamily resource allocation goal and 82% of the 2010 multifamily unit goal.

### Multifamily Rehab and New Construction

### Naomi & Sylvester Smith Senior Living Center

In July, the Chicago City Council approved financing for the development of the Naomi & Sylvester Smith Senior Living Center, a HUD Section 202 housing development for the elderly.



The Naomi & Sylvester Smith Senior Living Center will create 60 units of affordable senior housing in the Auburn Gresham community of the 21st Ward.

The Naomi & Sylvester Smith Senior Living Center, to be developed by New Pisgah Missionary Baptist Church, will be located at 8019-8047 S. Halsted St. in the 21st Ward's Auburn Gresham community.

The Naomi & Sylvester Smith Senior Living Center will be a five-story, 60-unit new construction building that will provide affordable units for

elderly couples or single people age 62 years and older. Of the 60 units, 59 will be available to renters whose income does not exceed 50% Area Median Income (which is \$30,500 for a two-person household). One unit will be set aside for an on-site property manager.

This development will include a first floor community room, a multi-purpose room, hair salon, and social services area. On-site amenities will also include a laundry room, fitness room, computer room, and a library. Fifteen percent of the units will be adaptable and five percent will be fully accessible for individuals in wheelchairs.





City financing for this \$12 million development will include a \$2.4 multifamily loan, accounting for almost 19% of the total development cost. In addition, DCD conveyed seven City-owned parcels appraised at \$357,000 for \$1.

### **Independence Apartments**

In September the Chicago City Council approved financing for the construction of Independence Apartments. This investment will create 33 new affordable rental units and nine market rate rental units in seven, six-flat buildings. Independence Apartments, to be developed by Westside Village Phase V, L.P., will be located at 927 S. Independence Boulevard in the 24th Ward's North Lawndale community.

Independence Apartments is part of the ongoing redevelopment of the Homan Square area, former home of the Sears and Roebuck Company. Design elements for this phase will remain consistent with pre-existing homes in the area. Unit sizes will range from one to three bedrooms, with rents ranging from \$695 to \$1,030 depending on unit size and income level. The Chicago Housing Authority has awarded project-based vouchers to this development, thereby allowing nine very low-income households to pay no more than 30% of their adjusted income for rent.

One-to-one parking will be located on-site, and accessible units will be available on the ground floor. This development will also integrate a variety of green building strategies including a highly insulated building envelope, energy efficient windows, high efficiency furnaces and water heaters, and Energy Star appliances throughout.

City financing for this \$8.8 million development will include \$3 million in multifamily loan funds and standard City fee waivers.



Independence Apartments will create 33 affordable and nine market rate units in the 24th Wards North Lawndale community. This development is part of the ongoing Homan Square redevelopment.





### **Roseland Village Intergenerational Apartments**

Also in September, the Chicago City Council approved financing for Roseland Village Intergenerational Apartments, a 10-unit affordable rental development for grandparents raising grandchildren. Roseland Village, to be developed by the Neighborhood Housing Services Redevelopment Corporation, will be located at 10400-10 S. Michigan Ave. in the 9th Ward's Roseland Community. This is the third building in the Roseland Senior Campus.

Roseland Village is a HUD Section 202 development that will address the critical needs of grandparent's older than 62 raising grandchildren under the age of 19. To assist with these challenges an on-site social services agency will provide a variety of support services including counseling, relief services, peer support groups, workshops and training, legal and financial services, and childcare. All units will be available to seniors whose income does not exceed 50% AMI (which is \$37,550 for a four-person household).

Each unit at Roseland Village will have a combined living/dining area, full kitchen, bathroom, and provisions for storage. The building integrates green and energy efficient design elements, including a green roof and permeable paved parking lot. In addition, twenty percent of the total units will be fully accessible/ adaptable and an additional 5 percent will be hearing and vision compliant pursuant to Mayor's Office for People with Disabilities requirements.

City financing for this \$3.9 million development will include a \$1.7 million multifamily loan. In addition, DCD conveyed two City-owned parcels appraised at \$360,000 for \$1, which will generate Donations Tax Credit equity in the amount of \$144,000.







Roseland Village Intergenerational Apartments will create 10 affordable units for grandparents raising grandchildren in the Roseland community of the 9th Ward.





### **Hope Manor**

Also in September, the Chicago City Council approved financing for the development of Hope Manor, a supportive housing development which will create 50 new units for veterans at risk of homelessness. Hope Manor, to be developed by Volunteers of American of Illinois, will be located at 3053 W. Franklin Boulevard in the 27th Ward's Humboldt Park community.

Hope Manor, a four-story new construction building, will have unit sizes ranging from studios to three-bedrooms. Income eligibility will range from 30-60% AMI (\$15,800-\$31,560 for a household of one), with monthly rents ranging from \$781-\$1,457 depending on income and unit size. The developer has received CHA Project Based Section 8 vouchers for all studio apartments, allowing tenants to not pay any rent out-of-pocket. In addition, a Veterans Administration grant will subsidize rents for all two and three bedroom units, meaning tenants will pay no more than \$100 per month in rent.

Each unit Hope Manor will be fully furnished and equipped with a kitchen and private bathroom. There will also be an on-site laundry facility and fitness center. In addition, Volunteers of America provides job training, case management, education, legal assistance, mental health services, and substance abuse treatment to veterans.

City financing for this \$14.4 million development includes a \$1.5 million multifamily loan and the sale of one City-owned parcel valued at \$540,000 for \$1.



Hope Manor will create 50 units of supportive rental housing for veterans at risk of homelessness on the 27th Ward's Humboldt Park Community.





### PROMOTION AND SUPPORT OF HOMEOWNERSHIP

In 2010, DCD has a goal to commit over \$81 million to help more than 1,180 households achieve or sustain homeownership. DCD supports the construction of new homes, the acquisition and rehab of deteriorated and abandoned properties, and financing programs for home purchase and rehabilitation.

Through the thirds quarter of 2010, the Department committed over \$26 million to support over 519 units, achieving 32% of the annual homeownership resource allocation goal and over 44% of the annual homeownership unit goal.

### 2010 Fix Your Mortgage and Borrower Outreach Events

During the third quarter the Department of Community Development, in coordination with Neighborhood Housing Services of Chicago (NHS), hosted two Fix Your Mortgage events. The first event, held on July 24th at Little Village High School, assisted 223 households. The second event, held August 21st at Northside College Prep High School, assisted an additional 389 households.

The Fix Your Mortgage initiative helps homeowners at risk of foreclosure modify their loans in order to lower their payments. Volunteer real estate attorneys, City of Chicago staff, and HUD-certified counseling agencies review homeowners' paperwork to determine if they qualify for assistance under President Obama's "Homeowner Affordable Modification Program" (HAMP) also known as the Making Home Affordable Program.

Also during the third quarter the Department hosted one Borrower Outreach Day at Prosser Career Acadamy High School assisting 140 working families who are at risk of foreclosure. Borrower Outreach Days provide Chicago residents with free access to HUD-certified counseling agencies and lending institutions, facilitating loan work-out sessions and access to free legal advice and financial literacy programs.



During the 3rd quarter DCD helped more than 500 homeowners apply for loan modifications





### IMPROVEMENT AND PRESERVATION OF HOMES

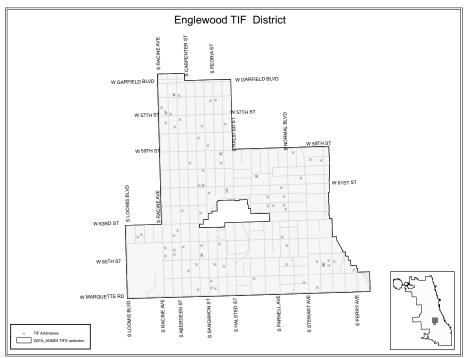
In 2010, the Department of Community Development has a goal to commit more than \$19 million to assist more than 1,900 households repair, modify or improve their homes.

Through the third quarter, DCD committed over \$12 million in resources to support over 1,400 units, achieving 66% of the annual improvement and preservation resource allocation goal and 75% of the annual improvement and preservation unit goal.

### Tax Increment Financing-Neighborhood Improvement Program

Since 1999 the Tax Increment Finance-Neighborhood Improvement Program (TIF-NIP) has been providing home repair grants in eligible TIF districts. The program provides home repair grants for both single and multi-family residences. Grants are primarily for exterior repairs however, up to 30 percent of the grant may be used for interior repairs that are health and safety related. Grant amounts are based on the number of units per residence.

In 2010 DCD has committed to assist 225 units with \$2.1 million in resources. Through the third quarter, the Department has assisted over 300 households with over \$2.7 million in resources in 10 TIF districts. This accounts for 118% of the annual units assisted goal and 104% of the homeownership resource allocation goal.



Englewood TIF is one of the ten districts to receive assistance through TIF-NIP in 2010.







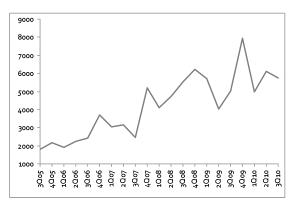
### **Third Quarter Foreclosure Update**

According to a new foreclosure report released by the Woodstock Institute, there were 5,745 foreclosure filings in the City of Chicago during the third quarter of 2010, accounting for a 14.2 percent increase from the same period last year. The report also cites 3,238 completed foreclosures in the third quarter, accounting for a 36.7% increase from the same period last year.

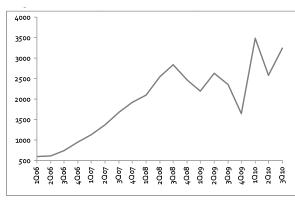
Through the third quarter of 2010 there have been 16,898 filings and 9,312 completed fore-closures in the City of Chicago. According to the Woodstock Institute, the City of Chicago's 14.2 percent increase in filings accounts for the smallest increase in the region. While there has been a significant increase in foreclosure filings in the Loop (76.7 percent), the Near South Side (70.1 percent), and the Near West Side (63.7 percent), large decreases have also occurred in areas previously affected such as Hermosa (-13.7 percent), Englewood (-11.1 percent), and West Englewood (-9.3 percent).

According to Geoff Smith of Woodstock, "While levels of new foreclosure filings are largely stable or on the decline in lower-income communities, this does not mean these communities have emerged from the crisis."

A separate report by Woodstock released on July 21st asserts that new filings on condominiums comprise a rising share of the Chicago area foreclosure activity. New filings on condominiums in Chicago grew by 38 percent since the first half of 2009, and are predominantly focused on middle- and higher- income communities.



Foreclosure Filings



**Completed Foreclosures** 





### **Mayor Daley Warns Against Loan Modification Fraud**

In August Mayor Richard M. Daley reminded residents of the danger of loan modification scams. The press conference, held at the Neighborhood Housing Services Office at 1279 N. Milwaukee Ave., served as a warning to at risk homeowners who are feeling desperate to modify their loans. The press event coincided with the City's filing of a consumer protection lawsuit against loan modification company E.A.C. Financial, who allegedly conducted an unlawful scheme whereby up-front fees were taken from homeowners, a practice prohibited by Illinois law.

Residents should avoid anyone who (1) Asks for a fee in advance of providing services, (2) Guarantees they will stop a foreclosure or modify your loan, or (3) Tells you to stop paying your mortgage and pay them instead.

"Getting help to stay out of foreclosure and keeping your home doesn't mean paying a fee. Advice and assistance are available from trusted non-profit organizations working in partnership with the City of Chicago, at no cost to the homeowner," the Mayor said.

### **City Hosts 7th Annual Rents Rights Expo**

On September 25th DCD and Chicago Rents Rights hosted the 7th Annual Rents Rights and Rental Housing Expo at Truman College, 1145 W. Wilson Ave., in the City's Uptown community. The free event informed renters and landlords of their rights and responsibilities, and included exhibitors and workshops to answer questions about landlord-tenant issues and various aspects of rental housing.

In addition to various government and community agencies on hand, developers, banks and real-tors where available to discuss topics including fair housing, the Chicago Residential Landlord and Tenant Ordinance, common building code violations, and laws pertaining to eviction lockouts and foreclosures.

The event was attended by 150 residents, and encouraged both landlords and tenants to continue working together for the betterment of Chicago neighborhoods.





### **Update on Senior Housing Plan**

Currently DCD is in the final year of the current Five-year Senior Housing Plan. Beginning in 2006, DCD committed to aggressively pursuing available resources and working closely with private and public partners to create 4,000 quality and affordable units of senior housing by 2010. Through the third quarter of 2010 DCD has committed over \$430 million in resources to assist over 4,000 units.

The most recent senior developments financed by DCD include:

Year	Development	Units
2010	Hancock House	81
2010	Oakwood Shores Senior Apartments	76
2010	Naomi & Sylvester Smith Apartments	60
2010	Roseland Village	10
2010	Pomeroy Apartments	104

### Center for Neighborhood Technology Releases Report on Housing and Transportation Costs

During the third quarter the Center for Neighborhood Technology (CNT) released *Driving: A Hard Bargain*, a new report on housing and transportation costs in the Chicago metropolitan region. The report brings transparency to the affect of transportation on housing costs across varying urban areas.

According to this report, transportation typically represents a household's second largest expenditure, in some cases consuming as much as 30 percent of household income. *Driving: A Hard Bargain* serves as a valuable tool for understanding the burden of transportation costs on affordable housing, and reinforces the City's commitment to transit oriented development. Specifically, developments in transit-rich areas support affordable and sustainable communities by reducing transportation expenditures to approximately 15 percent of total household income.

The full report can be found on CNT's website at www.CNT.org.







In the third quarter, the Department of Community Development met the mandatory obligation deadline for its first round of the Neighborhood Stabilization Program (NSP) grant, nearly a month ahead of schedule. As of September 1, 2010, the entire \$55.2 million NSP 1 grant was obligated in the U.S. Department of Housing and Urban Development (HUD) tracking system.

Mayor Richard M. Daley announced this accomplishment during a news conference showcasing a 46-unit NSP property that is being redeveloped at 6015 S. Indiana Avenue. Additionally, Mayor Daley announced that HUD has allocated an additional \$15.9 million in NSP 3 funds to the City of Chicago. This third allocation brings the City's total NSP funding to more than \$170 million, more than any other local government in the country. Over the next three to five years, Chicago expects to support 2,500 housing units using these grant funds as well as the proceeds from the sale of NSP homes and from the repayment of construction loans by developers.

The Department of Community Development is also pleased to report that the first home acquired and rehabbed with Chicago NSP funds was sold to a homebuyer during the third quarter. Several other homes are currently available for sale to households making up to 120% of the area median income (which is approximately \$90,000 for a family of four). Homebuyers interested in purchasing a Chicago NSP home are encouraged to visit www.chicagonsp.org. At the website, prospective homebuyers can register, view homes available for sale, and find a list of HUD-certified housing counseling agencies.

Through the end of September 2010, 343 units (85 properties) have been acquired using Chicago NSP funds. Construction has started on 84 of those units (12 properties). For the most updated status report of NSP activity, please visit www.chicagonsp.org.



This 46-unit property at 6015 S. Indiana was acquired and is being rehabbed using NSP funds. Photograph provided by Bill Healy.





### **APPENDICES**





Department of Community Development 2010 ESTIMATES OF PRODUCTION BY INCOME LEVEL

	F	Total Funds			Units	Units by Income Level	Level			Total
	⋖	Anticipated	0-15%	16-30%	31-50%	%09-15	61-80%	81-100%	101+%	Cnits
TO CREATE AND PRESERVE AFFORDABLE RENTAL UNITS										
MULTI-FAMILY REHAB & NEW CONSTRUCTION										
Multi-family Loans/ Tax Credit Assistance Program	€9	60,217,472	46	92	1,180	641	,	ı	115	2.074
Multi-year Affordability through Up-front Investments (MAUI)	↔	2,000,000	80	7		,	,			15
TIF Subsidies	€9	23,122,870	20	15	274	259	,	1	35	603
Tax Credity Equity/ 1602 Exchange	₩.	76,598,728	က	143	427	478	ı	١	110	1,171
Multi-family Mortgage Revenue Bonds	₩	75,000,000	ı	56	217	142	22	,	,	437
City Land (Multi-family)	₩	000'000'9	2	က	161	28			\$	200
City Fee Waivers (Multi-family)	₩	1,655,667	413	29	1,003	711	•	,	247	2,403
Illinois Affordable Housing Tax Credit (value of donations/equity)	↔	3,414,564	,	30	244	66	,	,	4	377
Lawdale Restoration Redevelopment	<del>⊌</del> >	1,982,000	125	,	•	•				125
RENTAL ASSISTANCE										
Low-Income Housing Trust Fund Rental Subsidy Program	↔	15,347,000	3,000			,	,	٠	ı	3.000
SAFETY & CODE ENFORCEMENT										222
Heat Receivership	\$	1,550,000	30	136	312	98	24	1	,	900
MULTI-FAMILY PRESERVATION										) )
Troubled Buildings Initiative	₩	2,000,000	,	44	131	75	438	62	ŝ	750
TIF-NIP (Multi-family)	<del>63</del>	400,000	,	*	,	ı	80	¥		80
Neighborhood Stabilization Program (multifamily acquisitions)	<del>•</del>	000'000'9	19	94	187	•	,	,		300
Neighborhood Stabilization Program (multifamily rehabs)	₩	30,000,000	13	63	124	s	,		•	200
Energy Savers	<del>69</del>	250,000	25	13	12	,		•	,	50
SITE ENHANCEMENT										)
Site Improvements (Multi-family)	s,	750,000	26	46	185	53	47	^	က	420
Subfotal	\$	306,288,301	3,793	771	4,457	2,584	119	69	520	12,805
Less Multiple Benefits			(561)	(264)	(3,087)	(1,837)	(69)	(2)	(393)	(6,418)
Net, Creation and Preservation of Affordable Rental	\$	306,288,301	3,232	507	1,370	747	542	62	127	6,387
Breakdown of income level distribution, % of net total	ution,	% of net total	51%	8%	21%	12%	8%	1%	2%	

### Department of Community Development 2010 ESTIMATES OF PRODUCTION BY INCOME LEVEL

	Total Funds	spun			Units	Units by Income Level	Level			Total
	Anticipated	ated	0-15%	16-30%	31-50%	51-60%	61-80%	+101 %01-108 101+	101+%	Units
TO PROMOTE AND SUPPORT HOMEOWNERSHIP			·······						1	
SINGLE-FAMILY REHAB & NEW CONSTRUCTION										
New Homes for Chicago/City Lots for City Living (value of City-owned land)	\$ 2,2	2,250,000	,	+	,	2	28	28	17	75
(Chicago Partnership for Affordable Neighborhoods (value of developer write-down)	€÷		,	,	,	,	1	5	,	τO.
Affordable Requirements Ordinance (Single Family)	€9	,	,	,	1	ı	,	40	1	40
City Fee Waivers (Single Family)	₩	54,190	ı	,	ı		_	70	46	120
SITE ENHANCEMENT										
Site Improvements (Single Family)	€9	750,000	56	33	132	38	34	3	2	300
ABANDONED PROPERTY TRANSFER PROGRAMS										
Troubled Buildings Initiative (Single Family)	\$ 2,2	2,200,000	,	,	1		149	,	1	150
HUD Homes & Preserving Communities Together	€	,		•	•	•	ιΩ	ı		τ.
Neighborhood Stabilization Program (single family acquisitions)	3,0	3,000,000	,	,		11	43	43	53	150
Neighborhood Stabilization Program (single family rehabs)	\$ 15,0	5,000,000	,		,	7	29	28	36	100
HOMEOWNERSHIP ASSISTANCE										
TaxSmart/MCC (SF Mortgage Revenue Bonds)	\$ 30,0	30,000,000	,	,	5	4	32	55	79	175
Public Safety Officer Home Buyer Assistance	· +9	150,000	,	,	•	ı	-	15	44	09
Teacher Home Buyer Assistance	€	200,000	ş		•	,	5	53	142	200
Home Purchase Assistance	\$ 1,0	000'000'1	,	•	4	14	17	6	9	20
Purchase Price Assistance (CPAN & NHFC)	\$ 1,0	000'009'1	1	,	00	25	30	17	2	90
Choose to Own (ADDI/CHAC)	<del>√</del> 7	200,000	,	•	7	14	74	5		40
Neighborhood Lending Program: Purchase/Purchase Rehab (NHS)	\$ 15,(	000'000'5	,	-	18	18	99	71	46	220
Neighborhood Lending Program: Homeownership Preservation Loans (NHS)	\$ 9,	000'000'6		4	11	7	15	16	27	80
Subtoral	\$ 81,3	81,204,190	99	38	185	141	469	460	511	1,860
Less Multiple Benefits			(56)	(33)	(143)	(73)	(107)	(139)	(123)	(674)
Net, Promotion and Support of Homeownership	\$ 81,	81,204,190	,	5	42	68	362	321	388	1,186
Breakdown of income fevel distribution,	ntion, % of	% of net total	%0	%0	4%	%9	31%	27%	33%	

Department of Community Development
2010 ESTIMATES OF PRODUCTION BY INCOME LEVEL

	Total Funds			(Inits	laits by locome level	laval			1
	Anticipated	0-15%	16-30%	31-50%	51-60%	%0	81.100%	101+%	Chits
TO IMPROVE AND PRESERVE HOMES									
Emergency Housing Assistance Program (EHAP)	\$ 7,500,000	35	308	507			,		850
H-RAIL	\$ 1,825,688	59	218	175	42	33		,	525
Targeted Blocks	\$ 250,000	<b>,</b>	-	5	5	m	4	_	20
TF-NP (Single-family)	\$ 1,750,000	7	33	44	22	39	28	2	175
Neighborhood Lending Program: Home Improvement (NHS)	\$ 6,000,000	•	7	24	9	17	12	34	100
Bungalow Initiative	\$ 1,885,000	•	,	42	47	106	89	17	280
Subtotal	\$ 19,210,688	102	567	797	122	196	112	54	1,950
Less Multiple Benefits			•	-			,	-	-
Net, Improvement and Preservation of Homes	\$ 19,210,688	102	567	797	122	196	112	54	1,950
Breakdown of income level distribution,	ution, % of net total	2%	29%	41%	%9	10%	%9	3%	
PROGRAMMATIC APPLICATION TBD GO Bonds	\$ 1,250,000		,	1	,		,	,	,
HOUSING PRODUCTION INITIATIVES: NET TOTAL	\$ 407,953,179	3,334	1,079	2,209	937	1,100	495	569	9,523
Breakdown of income level distribution, % of net total	ution, % of net total	35%	11%	23%	10%	12%	2%	%9	
OTHER INITIATIVES									
Delegate Agencies	\$ 2,274,940								
Housing Resource Centers \$ 799,940 Citwide Resource Centers									
- • •									
Community Housing Development Orgs. (CHDO) Operating Assistance	\$ 740,000								
Subtofal	\$ 3,014,940								
OPERATING EXPENSES									
Administrative	\$ 12,287,600								
GRAND TOTAL	\$ 423,255,719								

Department of Community Development 2010 ESTIMATES OF PRODUCTION Units Accessing Multiple DCD Programs

	% of Units to Receive			Units	Units by income Level	Level			Total
	Multiple Benefits	0-15%	16-30%	31-50%	21-60%	%08-19	81-100%	101+%	Units
TO CREATE AND PRESERVE AFFORDABLE RENTAL UNITS	TS								
MULTI-FAMILY REHAB & NEW CONSTRUCTION									
Multi-family Loans	85%	39	78	1,003	545	1	,	86	1,763
Multi-year Affordability through Up-front Investments (MAUI)	100%	∞	7		ı	ı	r	,	15
TIF Subsidies	100%	20	15	274	259	,	,	35	603
Low Income Housing Tax Credit (LIHTC) Equity		1	,	,	1	ŧ	,		,
Multi-family Mortgage Revenue Bonds	100%	•	56	217	142	22	,		437
City Land (Multi-family)	3001	2	က	161	28	,	1	9	200
City Fee Waivers (Multi-family)	100%	413	29	1,003	111	ι	ı	247	2,403
Illinois Affordable Housing Tax Credit (value of donations)	,00°	F	30	244	66	,	3	4	377
Neighborhood Stabilization Program (multifamily rehabs)	100%	5	63	124	1		,	ı	200
SITE ENHANCEMENT									
Site Improvements	100%	79	46	185	53	47	7	က	420
	Subtotal	261	264	3,087	1,837	69	7	393	6,418
TO PROMOTE AND SUPPORT HOMEOWNERSHIP									
SINGLE-FAMILY REHAB & NEW CONSTRUCTION									
City Fee Waivers (Single Family) ABANDONED PROPERTY TRANSFER PROGRAMS	100%	ı	ı	,	,	_	20	49	120
Neighborhood Stabilization Program (single family rehabs)	100%	,		ŧ	7	29	28	36	100
HOME BUYER ASSISTANCE									
TaxSmart/MCC (SF Mortgage Revenue Bonds)	33%	ı	,	2	<del></del>	Ξ	18	26	58
Purchase Price Assistance (CPAN & NHFC)	3001			80	25	30	17	10	90
Choose To Own (ADDI/CHAC)	15%	,	,	_	2	2	_	*	9
SITE ENHANCEMENT									
Site Improvements	100%	56	33	132	38	34	5	2	300
	Subtotal	56	33	143	73	107	139	123	674
GRAND TOTAL PROJECTED UNITS RECEIVING MULTIPLE BENEFITS	JLTIPLE BENEFITS	617	297	3,230	1,910	176	146	919	7,092

## Department of Community Development COMMITMENTS AND PRODUCTION COMPARISON TO PLAN January 1 - September 30, 2010

	Total Funds		2010	2010 COMMITMENTS					2010	2010 UNITS SERVED	E	
	Anticipated	First Quarter	Second	Third Quarter	Year to Date	% of	Projected	First	Second	Third	Year to	% of
TO CREATE AND PRECEDVE ARECORDADIC DENITAL LINES			Cudner			Goal		Quarter	Quarter	Quarter	Dafe	Goal
יייי ביייי ביייי ביייי ביייי ביייי בייייי בייייי בייייי ביייייי												
MULTIFAMILY REHAB & NEW CONSTRUCTION												,,,,,,,,,,,,,,,,,,,,,,,,,,,,,,,,,,,,,,,
Multifamily Loans / Tax Credit Assistance Program	\$ 60,217,472	\$ 11,644,557	\$ 17,751,671	\$ 8,618,755	\$ 38.014.983	63 13%	2.074	730	200	2,	d	
Multi-year Affordability Through Up-front Investments (MAU!)	2,000,000	\$ 1,000,000	\$ 2.135,000		,		4,0,7	474	37.2	701	283	47.40%
TIF Subsidies	33133870		-			221.37%	ç	80	22	œ	38	253.33%
Tax Credit Equity / 1602 Exchange		÷ •		1		100.43%	603	404	286	,	969	115,26%
	-	A	\$ 62,443,785	· ••	\$ 96,956,207	126.58%	1,171	481	544	•	1,025	87.53%
Multiplinity Mongage Revenue bonds	\$ 75,000,000	\$ 39,600,000	\$ 36,000,000	· •>	\$ 75,600,000	100.80%	437	328	180		508	116.25%
City Land (Multitamily)	000'000'9	\$ 4,307,000	\$ 774,965	\$ 1,256,997	\$ 6,338,962	105.65%	200	157	137	120	717	207.00%
City Fee Waivers (Multifamily)	1,655,667	\$ 288,691	\$ 461,630	\$ 111,618	\$ 861,939	52.06%	2.403	481	670	149	0101	54 4 A B
Illinois Affordable Housing Tax Credit (value of donations/equity)	3,414,564	· ₩	\$ 2,505,435	3 144 000	25 0 6 A 2 C	77 500/	110			70	2	04:04:0
Lawndale Restoration Redevelopment	1 982 000	¥				0/10.//	1/0	,	749	0	259	68.70%
RENTAL ASSISTANCE				, <del>9</del>	\$ 223,178	11.26%	125	ŗ	27	,	27	21.60%
Fust Fund Reptal Subsidy Program	4 7 7 7 7 7 7 7 7 7 7 7 7 7 7 7 7 7 7 7	6									<del></del>	
	000,742,61	43,302,354	\$ 222,519	\$ (71,186)	\$ 13,653,687	88.97%	3,000	2,724	4	(40)	2,688	89.60%
	\$ 1,550,000	\$ 393,241	\$ 112,219	\$ 21,877	\$ 527,337	34.02%	009	287	0	24	2,2	50 170
MULTIFAMILY PRESERVATION									ı		2	04.17.0
Troubled Buildings Initiative	\$ 2,000,000	\$ 674,884	\$ 504,980	\$ 490.845	\$ 1,670,709	82 5.4%	750	67.	5	1	(	
TIF-NIP (Multifamily)	400,000	\$ 12,843	\$ 16,275	\$ 237.578	\$ 766.496	44 4700	000	2 5	2 5	0/7	4,40	%07.47
Neighborhood Stabilization Program (multifamily acquisitions)	6,000,000	\$ 1,5	\$ 1.415,500	\$ 362 150	CY.	45 20%	3 6	7 .	÷ ;	, (	85	102.50%
Neighborhood Stabilization Program (multifamily rehabs)	30,000,000	•9		α		70.00	2000		Ö	67	<u>x</u>	60.33%
Energy Savers	250.000		+ 6			20.01	2007	•	1	89		34.00%
SITE ENHANCEMENT	,,,,,		† <del>?</del>	247,290	\$ 247,290	98.92%	20		,	48	84	%00'96
Site Improvements (Multitamily)	- 1	€9	\$ 104,000	\$ 290,000	\$ 394,000	52.53%	420	,	227	327	554	131 90%
Subtotal \$	306,288,301	\$ 116,998,262	\$ 138,377,257	\$ 21,044,317	\$276,419,836		12,805	5,560	3,042	1.188		200
Less Multiple Benefits							(6,418)	(1,812)	(2.037)	(695)	(4.544)	******
Net, Creation and Preservation of Affordable Rental \$	306,288,301	\$ 116,998,262	\$ 138,377,257	\$ 21,044,317	21,044,317 \$276,419,836	90.25%	6.387	3 748	1,005	403	5.044	90.1.00

## Department of Community Development COMMITMENTS AND PRODUCTION COMPARISON TO PLAN January 1 - September 30, 2010

	Total Europe				2010 C	2010 COMMITMENTS			Projected		2010	2010 UNITS SERVED	Œ	
	Anticipated	pet	First Quarter	ırter	Second Quarter	Third Quarter	Year to Date	% of Goal	Units	First Quarter	Second	Third Quarter	Year to Date	% of Goal
TO PROMOTE AND SUPPORT HOMEOWNERSHIP														
SINGLE-FAMILY REHAB & NEW CONSTRUCTION														
New Homes for Chicago/City Lots for City Living (value of City-owned land) \$		2,250,000	<b>.</b>	<del>6/3</del>	139,999	۰,	666'681 \$	6.22%	75		15	1	15	20.00%
Chicago Partnership for Affordable Neighborhoods (CPAN)	<b>6</b>		44	<i>ج</i>	•	, \$	٠.		'n	•		1	i	0.00%
Affordable Requirements Ordinance (Single-family)	•		4.5	<b>↔</b>	,	, <del>(</del> 2	. ↔		40	,			1	0.00%
City Fee Waivers (Single-family)	C)	54,190	<del>69</del>	<i>y</i> 3	12,570	, <del>(3</del>	\$ 12,570	23.20%	120	,	15	,	35	12.50%
Site Improvements (Single-family)	\$ 75	750,000	<b>4</b>	₩	143,000	\$ 65,000	\$ 208,000	27.73%	300	,	82	n	21	7.00%
ABANDONED PROPERTY TRANSFER PROGRAMS												•		
Troubled Buildings Initiative (Single-family)	\$ 2,20	2,200,000	\$ 267	267,814 \$	572,014	\$ 207,964	\$ 1,047,792	47.63%	150	က		13	16	10.67%
HUD Homes & Preserving Communities Together	49	,	₩	<del>69</del>	,	•	; <del>(</del> ∕}		Ŋ	_	2	<b>,</b>	4	80.00%
Neighborhood Stabilization Program (single family acquisitions)	3,00	3,000,000	\$ 1,056,238	238 \$	304,882	\$ 186,606	\$ 1,547,726	51.59%	150	48	13	Ξ	72	48,00%
Neighborhood Stabilization Program (single family rehabs)	\$ 15,00	5,000,000	\$ 1,052,586	\$ 985	2,734,358	\$ 2,169,085	\$ 5,956,029	39.71%	100	9	21	16	43	43.00%
HOMEOWNERSHIP ASSISTANCE														
Tax Smart/MCC (SF Mortgage Revenue Bonds)	30,00	30,000,000	<del>69</del>	<del>69</del>	ı	\$ 3,755,143	\$ 3,755,143	12.52%	175	,	t	6	19	10.86%
Public Safety Officer Homeowner Incentive Program	\$ 15	000'051	\$ 27	27,000 \$	27,000	\$ 27,000	\$ 81,000	54.00%	99	٥.	=		31	51.67%
Teacher Home Buyer Assistance	\$ 70	200,000	\$ 147	147,000 \$	264,000	\$ 72,000	\$ 483,000	%00'69	200	49	85	24	158	79.00%
Home Purchase Assistance	3 1,00	000'000'	€9	<del>69</del>	40,000	\$ 161,250	\$ 201,250	20.13%	50	•	2	82	10	20.00%
Purchase Price Assistance (CPAN & NHFC)	39′1 \$	000'009'1	\$ 100	\$ 000,000	88,200	\$ 130,000	\$ 318,200	19.89%	06	ന	4	4		12.22%
Choose to Own (ADDI/CHAC)	\$ 50	500,000	\$ 70	70,000 \$	000'06	30,000	\$ 190,000	38.00%	40	7	6	က	19	47.50%
Neighborhood Lending Program: Purchase/Purchase Rehab (NHS)	\$ 15,00	000'000'51	\$ 2,626,155	,155 \$	4,202,917	\$ 1,741,575	\$ 8,570,647	57,14%	220	45	42	30	154	70.00%
Neighborhood Lending Program: Homeownership Preservation (NHS)	\$ 9,00	9,000,000	\$ 1,362,820	\$ 028,	1,915,491	\$ 576,498	\$ 3,854,809	42.83%	80	10	17	6	33	41.25%
Subforal	\$ 81,20	81,204,190	\$ 6,709,613	\$ 819	10,534,431	\$ 9,122,121	\$ 26,366,165		1,860	181	291	149	621	
Less Multiple Benefits									(674)	(10)	(20)	(42)	(102)	
Net, Pramotion and Support of Hameownership	81,20	81,204,190	6,709,613	,613 \$	10,534,431	\$ 9,122,121	\$ 26,366,165	32.47%	1,186	17.	241	107	519	43.74%

## Department of Community Development COMMITMENTS AND PRODUCTION COMPARISON TO PLAN January 1 - September 30, 2010

	Total Funds		2010	2010 COMMITMENTS					2010	2010 UNITS SERVED		
	A		Second			9	rrojecied		-	i	:	;
	Anticipated	First Quarter	Quarter	Third Quarter	Year to Date	ة <del>و</del>	Units	First	Second	Third	Year to	% (
TO IMPROVE AND PRESERVE HOMES								Koni iei	₹0arrer	⊊υαπ <b>e</b> r	Cale	Soai
Fmernency Housing Assistance Program (FLA B)												
First garry 1 octains to see a contract (ETAT)	000'005'/	\$ 833,124	\$ 3,185,239	\$ 2,397,823	\$ 6,416,186	85.55%	850	109	340	240	689	81.06%
H-KAIL	\$ 1,825,688	· •>	\$ 239,013	\$ 627,598	\$ 866,611	47.47%	525	•	203	154	777	71016
Targeted Blacks	\$ 250,000	· •		<del>(3</del>	. ,	%000	27.		277	5	· ·	0.10.1
TIF-NIP (Single-family)	1,750,000	\$ 561,318	\$ 851.680	\$ 1061558	757 177 6 \$	141 40%	37.1	. 1	. 1	. ;	, ;	0.00%
Neighborhood Lending Program: Home Improvement (NHS)	\$ 000 000 \$	1 7 63 607		:		9	0.2	o c	χ,	5	735	134.29%
	,	-` •	\$17,725 ¢	¥49,942	\$ 2,543,552	42.39%	100	27	12	<u>6</u>	52	52.00%
Bungalow initiative	\$ 1,885,000	\$ 176,276	\$ 179,657	\$ 39,799	\$ 395,732	20.99%	280	54	51	01	115	41.07%
Subtotal	\$ 19,210,688	\$ 3,334,614	\$ 4,785,303	\$ 4,576,720	\$ 12,696,637		1,950	246	704	518	1 468	
Less Multiple Benefits							,	ŀ	,		}	
Net, Improvement and Preservation of Homes	\$ 19,210,688	\$ 3,334,614	\$ 4.785.303	\$ 4576720	\$ 12 696 637	%OU 99	1 050	77.0	100			1
PROGRAMMATIC APPLICATION TBD				ı	100,000	00.00	00%	047	704	n n	1,458	/5.28%
GO Bonds	\$ 1,250,000		<del>U</del>		<del>4/</del> 3	0.00%					•••••	
Less Multiple Benefits						0.00%		1		,		
Net, Programmatic Application TBD	\$ 1,250,000	₩.	·			%UU U			•	,		<del></del>
RESOURCE CHALLENGE							,				,	
Resource Challenge	₩											
L							-					
DET GRAND TOTAL	\$ 407,953,179	₩.	127,042,489 \$ 153,696,991	\$ 34,743,158	\$315,482,638	77.33%	9,523	4,165	1,950	1,118	7,233	75.95%
										-		

# Department Community Development COMMITMENTS AND PRODUCTION COMPARISON TO PLAN January 1 - September 30, 2010

			:		  -  -			
			Onits	Units by income Level	revel			T
	0-15%	16-30%	31-50%	51-60%	61-80%	81-100%	% + LOL	
TO CREATE AND PRESERVE AFFORDABLE RENTAL UNITS								
MULTIFAMILY REHAB & NEW CONSTRUCTION		***************************************						
Multifamily Loans/ Tax Credit Assistance Program	7	123	271	483	1	r	66	983
Multi-year Affordability Through Up-front Investments (MAUI)	19	19	3	1	,	j	ı	38
TIF Subsidies		58	148	424	r	ŧ	58	969
Tax Credit Equity/ 1602 Exchange	7	123	166	629	,	١	100	1,025
Multifamily Mortgage Revenue Bonds	•	1	•	484	ı	ż	24	508
City Land (Multifamily)	7	72	129	161	1	,	45	414
City Fee Waivers (Multifamily)	7	140	269	780	r	,	117	1,313
Illinois Affordable Housing Tax Credit (value of donations)	1	66	63	49	1	ı	48	259
Lawndale Restoration Redevelopment	27	1	•	,	t	•	ı	27
RENTAL ASSISTANCE							1	
Low-Income Housing Trust Fund Rental Subsidy Program	1,718	970	,	•	3	ı	ŧ	2,688
SAFETY & CODE ENFORCEMENT							ı	
Heat Receivership	15	71	163	51	13	5	3	313
MULTIFAMILY PRESERVATION							r	
Troubled Buildings Initiative	,	1	594	,	ı	•	J	594
TIF-NIP (Multifamily)	ŧ	ı	·	ı	82	•	1	82
Neighborhood Stabilization Program (multifamily acquisitions)	12	53	94	ı	1	22	ı	181
Neighborhood Stabilization Program (multifamily rehabs)	4	17	35	1	ı	12	ı	89
Energy Savers	24	12	12	,	1	ı	3	48
SITE ENHANCEMENT								
Site Improvements	105	61	244	69	62	6	4	554
Subtotal	1,959	1,818	2,188	3,130	157	43	495	062'6
(less Multiple Benefits)	(156)	(572)	(1,206)	(2,149)	(62)	(21)	(378)	(4,544)
Net, Creation and Preservation of Affordable Rental	1,803	1,246	982	981	66	22	117	5,246
% of category subtotal	34%	24%	19%	%61	2%	2%	2%	

# Department Community Development COMMITMENTS AND PRODUCTION COMPARISON TO PLAN

January 1 - September 30, 2010

			Units	Units by Income Level	revel			Tabel 11-3-
	0-15%	16-30%	31-50%	21-60%	61-80%	81-100%	101+%	
TO PROMOTE AND SUPPORT HOMEOWNERSHIP								
SINGLE-FAMILY REHAB & NEW CONSTRUCTION								
New Homes for Chicago/City Lots for City Living (value of City-owned land)	ı	,	4			15	•	15
Chicago Partnership for Affordable Neighborhoods (CPAN)	,	,	·	ı	•	1	١	,
Affordable Requirements Ordinance (Single Family)	1	,	1	ı	1	1	,	1
City Fee Waivers (Single-family)	ı	•	1	,	1	15	,	15
SITE ENHANCEMENT							٠	
Site Improvements	4	က	6	2	2	,		21
ABANDONED PROPERTY TRANSFER PROGRAMS								
Troubled Buildings Initiative (Single-family)	ı	ı	1	_	12	8	ı	16
Single Family Preservation Programs (HUD Homes, PCT, CHIRP)	ı	*	1	ı	4	ı	τ	4
Neighborhood Stabilization Program (single family acquisitions)	j	,	ŧ	9	21	21	24	72
Neighborhood Stabilization Program (single family rehabs)	ı	,	1	က	13	13	14	43
HOMEOWNERSHIP ASSISTANCE		***************************************					,	
TaxSmart/MCC (SF Mortgage Revenue Bonds)	ŧ	ı	2	,	2	2	13	19
Public Safety Officer Homeowner Incentive Program	,	,	1	ſ	-	3	27	31
Teacher Homebuyer Assistance	ı	1	ı	ŧ	33	32	93	158
Home Purchase Assistance	ı	f	2	-	5	2	•	01
Purchase Price Assistance (CPAN & NHFC)	,	ŀ		က	5	_	2	
Choose to Own (ADDI/CHAC)	ı	,	7	9	9	ì	ı	19
Neighborhood Lending Program: Purchase/Purchase Rehab (NHS)	ı	_	33	18	47	29	26	154
Neighborhood Lending Program: Homeownership Preservation Loans (NHS	ŧ	5	6	3	9	9	7	33
Subtotal	4	6	59	43	151	142	207	621
(less Multiple Benefits)	(2)	(4)	(12)	(9)	(22)	(30)	(21)	(102)
Net, Promotion and Support of Homeownership	(1)	5	47	34	135	112	186	615
% of category subtotal	%0	1%	%6	7%	26%	22%	36%	

# Department Community Development COMMITMENTS AND PRODUCTION COMPARISON TO PLAN

January 1 - September 30, 2010

			Units	Units by Income Level	Level			:
	0-15%	16-30%	31-50%	51-60%		61-80% 81-100%	101+%	otal Units
TO IMPROVE AND PRESERVE HOMES								
Emergency Housing Assistance (EHAP)	33	187	469	•	1	ı	ı	689
H-RAIL	42	157	126	30	22	,	ı	377
Facade Improvements/Targeted Blocks Program	4	ı	•	1	1	•	ı	ı
TIF-NIP (Single-family)	20	39	67	4	49	42	4	235
Neighborhood Lending Program: Home Improvement (NHS)	1	4	10	9	19	5	∞	52
Bungalow Initiative	ŀ	ı	17	20	43	28	7	115
Subtotal	95	387	689	70	133	75	19	1,468
(less Multiple Benefits)	ı	1	,	1	ı	,	ı	t
Net, Improvement and Preservation of Homes	95	387	689	70	133	75	19	1,468
% of category subtotal	%9	26%	47%	5%	%6	2%	1%	
NET GRAND TOTAL	1,897	1,638	1,718	1,085	363	209	322	7,233

## Department of Community Development 2010 UNITS ACCESSING MULTIPLE DCD PROGRAMS

%	% of Units to			Units	Units by Income Level	Level			
Reco	Receive Multiple Benefits	0-15%	16-30%	31-50%	51-60%	%08-19	81-100%	101+%	Total Units
TO CREATE AND PRESERVE AFFORDABLE RENTAL UNITS	S								
MULTIFAMILY REHAB & NEW CONSTRUCTION									
Multifamily Loans	100%	7	106	168	391	,	ı	82	754
Multi-year Affordability through Upfront Investsments (MAUI)	100%	61	19	•	,	ı	1		38
TIF Subsidies	100%	7	58	148	365	,	1	58	636
Tax Credit Equity	100%	,	,	,		,	ı		
Multifamily Mortgage Revenue Bonds	100%	,	ı	75	409	1	,	24	508
City Land (Multi-family)	100%	7	72	129	161	,	ı	45	414
City Fee Waivers (Multi-family)	100%	7	140	344	705	,	,	117	1,313
Illinois Affordable Housing Tax Credit (value of donations)	100%	1	66	63	49	3	•	48	259
MULTI-FAMILY BUILDING STABILIZATION			·	************					
Neighborhood Stabilization Program (multifamily rehabs)	100%	4	17	35	•	,	12	ı	89
SITE ENHANCEMENT				***************************************			!		)
Site Improvements	100%	105	61	244	69	62	6	4	554
	Subtotal	156	572	1,206	2,149	62	21	378	4,544
TO PROMOTE AND SUPPORT HOMEOWNERSHIP									
SINGLE-FAMILY REHAB & NEW CONSTRUCTION									
City Fee Waivers (Single Family)	100%	-		-	ı	ŧ	15	,	18
ABANDONED PROPERTY TRANSFER PROGRAMS	***************************************								
Neighborhood Stabilization Program (single family rehabs)		r	1	,	က	13	13	14	43
HOMEOWNERSHIP ASSISTANCE	********								
TaxSmart/MCC	33%	1	ı	_	•	_	•	4	νο
Purchase Price Assistance (CPAN & NHFC)	100%	ı	,		က	5	_	2	11
Choose to Own (ADDI/CHAC)	15%	t	ı	_	<b></b>	1	,	,	က
SITE ENTANCEMENT									,
Site Improvements	100%	4	3	6	2	2	1	-	21
	Subtotal	5	4	12	6	22	30	21	102
GRAND TOTAL		161	276	1,218	2,158	84	51	399	4,646

### City of Chicago Department of Community Developments

### Summaries of Approved Multifamily Developments

### Third Quarter 2010

### **Attachments**

Naomi and Sylvester Smith Senior Living Center 8019-8047 S. Halsted New Pisgah Missionary Baptist Church

> Independence Apartments 927 S. Independence Blvd. Westside Village Phase V, L.P.

Roseland Village 10400-10 S. Michigan Ave. Neighborhood Housing Services of Chicago

> Hope Manor 3053 W. Franklin Blvd. Volunteers of America of Illinios

### City of Chicago Department of Community Development

### **Project Summary**

### Third Quarter 2010

BORROWER/DEVELOPER:

New Pisgah Missionary Baptist Church

**FOR PROFIT/NOT-FOR-PROFIT:** Not-for-Profit

**PROJECT NAME AND ADDRESS:** Naomi and Sylvester Smith Senior Living Center

8019-8047 S. Halsted

WARD/ALDERMAN:

21<sup>st</sup> Ward/ Alderman Howard Brookins

**COMMUNITY AREA:** 

Auburn Gresham

CITY COUNCIL APPROVAL:

7/28/10

TYPE OF PROJECT:

New construction of a 60 HUD Section 202 senior housing units for the seniors age 62 and older earning more than 50% AMI. Each unit will receive a Project Rental Assistance Contract (PRAC) allowing renters to pay no more than 30% of their income towards rent. On-site amenities activities and social services will be available for all residents. This development will include a first floor community room, a multi-purpose room, salon, and a social services area. Also on-site will be a laundry room, fitness room, computer room, and a library for residents.

MF Loan:

\$2,387,421 in HOME

City Land:

Seven City-owned parcels appraised at \$357,000 for \$1

Fee Waivers:

Standard City MF fee waivers

### UNIT MIX/ RENTS

Type	Number	Rent	Income Levels Served
1-bedroom	59	\$915*	≤ 50% AMI
l-bedroom	1	\$0	Custodian Unit
TOTAL	60		

<sup>\*</sup>Tenants will pay no more than 30% of their monthly income for rent. The difference is paid under the Project Rental Assistance Contract (PRAC)

### Project Summary Naomi and Sylvester Smith Senior Living Center Page 2

### PROJECT COSTS

	Amount	Per Unit	% of Project
Acquisition	\$0	\$0	0%
Construction	\$11,018,846	\$183,647	89%
Soft Costs	\$455,500	\$7,592	4%
Professional Services	\$835,900	\$13,932	7%
Financing Costs	\$12,975	\$216	0%
Total	\$12,323,221	\$205,387	100%

### PROJECT FINANCING

Source	Amount	Rate	Per Unit	% of Project
HUD Section 202	\$9,527,500	NA	\$158,792	77%
City HOME Loan	\$2,387,421	NA	\$39,790	19%
FHLB AHP	\$265,500	NA	\$4,425	2%
IHDA DTCs	\$142,800	NA	\$2,380	1%
Total	\$12,323,221		\$205,387	100%

### City of Chicago Department of Community Development

### **Project Summary**

### Third Quarter 2010

**BORROWER/DEVELOPER:** 

Westside Village Phase V, L.P.

FOR PROFIT/NOT-FOR-PROFIT: Not-for-Profit

**PROJECT NAME AND ADDRESS:** Independence Apartments

927 S. Independence

WARD/ALDERMAN:

24th Ward/ Alderman Sharon Denise Dixon

**COMMUNITY AREA:** 

North Lawndale

**CITY COUNCIL APPROVAL:** 

9/07/10

**TYPE OF PROJECT:** 

New construction of a 42 mixed-income rental units in seven, three-story, six-flat buildings. Units will be available for households earning 0% AMI to market rate renters. Each unit will include a washer/drying, dishwasher, and one-to-one on-site parking. The building will include energy efficient and green design elements throughout. Independent Apartments is part of the ongoing

Homan Square Redevelopment.

CHA has awarded nine project-based vouchers, allowing income eligible tenants to pay no more than 30% of their adjusted income for

rent.

MF Loan:

\$3,050,000 in HOME

Fee Waivers:

Standard City MF fee waivers

### **UNIT MIX/ RENTS**

Туре	Number	Rent	Income Levels Served
1-bedroom/1 bathroom	2*	\$770*	0-30% AMI*
1-bedroom/1 bathroom	2*	\$770*	31-50% AMI*
1-bedroom/1 bathroom	2*	\$695*	51-60% AMI*
1-bedroom/1 bathroom	11	\$695	51-60% AMI
1-bedroom/1 bathroom	4	\$770	Unrestricted
2-bedroom/1 bathroom	2*	\$940*	0-30% AMI*
2-bedroom/1 bathroom	9	\$765	51-60% AMI
2-bedroom/1 bathroom	4	\$940	Unrestricted
3-bedroom/1.5 bathroom	1*	\$1,030*	0-30% AMI*
3-bedroom/1.5 bathroom	4	\$950	51-6-% AMI
3-bedroom/1.5 bathroom	1	\$1,030	Unrestricted
TOTAL	42		

<sup>\*</sup>CHA project-based voucher

### PROJECT COSTS

	Amount	Per Unit	% of Project
Acquisition	\$177,000	\$4,214	2%
Construction	\$6,152,500	\$146,488	70%
Other Construction	\$337,565	\$8,037	3.8%
Soft Costs	\$1,004,264	\$23,911	11.5%
Developers Fee	\$784,856	\$18,687	9%
Deferred Dev. Fee	\$11,780	\$280	.1%
Reserves	\$300,499	\$7,155	3.4%
Total	\$8,768,464	\$208,722	100%

### **PROJECT FINANCING**

Source	Amount	Rate	Per Unit	% of Project
Permanent Loan	\$1,080,000	7%	\$25,714.28	12.3%
City HOME Loan	\$3,050,000	NA	\$72,619.04	34.8%
Def. Developers Fee	\$11,780	NA	\$280.47	.1%
LIHTC Equity/Richman Grp.	\$4,626,684	NA	\$110,159.14	52.8%
Total	\$8,768,464		\$208,722	100%

### City of Chicago Department of Community Development

### **Project Summary**

### Third Quarter 2010

**BORROWER/DEVELOPER:** NHS Redevelopment Corp.

**FOR PROFIT/NOT-FOR-PROFIT:** Not-for-Profit

PROJECT NAME AND ADDRESS: Roseland Village Intergenerational Apartments

10400-10 S. Michigan Ave.

**WARD/ALDERMAN:** 9<sup>th</sup> Ward/ Alderman Anthony A. Beale

**COMMUNITY AREA:** Roseland

CITY COUNCIL APPROVAL: 9/07/10

**TYPE OF PROJECT:** New construction of a two-story affordable HUD Section-202 rental

development providing 10 units of housing for grandparent raising grandchildren. Residents will be able to utilize services provided by the adjacent Roseland Senior Living Center and Roseland Place Senior Apartments, including the full service on-site City of Chicago Senior

Satellite Center.

Units will accommodate the needs of seniors as well as provide secure open spaces and play areas to meet the needs of children. Twenty percent of the units will fully accessible/adaptable and an additional five percent will be H/V compliant with City disability requirements.

**MF Loan:** \$1,681,334 in HOME

City Land: Two parcels appraised at \$360,000 for \$1

**Donations Tax Credits:** \$144,000 in DTCs generated by the City land donation valued at

\$180,00 (\$.80/\$1.00).

Fee Waivers: Standard City MF fee waivers

### UNIT MIX/ RENTS

Туре	Number	Rent	Income Levels Served
3-bedroom	6	\$601*	≤50% AMI*
4-bedroom	4	\$601*	≤50% AMI*
TOTAL	42	·	

<sup>\*</sup>The development has been awarded a Project Rental Assistance Contract (PRAC) allowing tenants to pay no more than 30% of their income towards housing costs

### PROJECT COSTS

	Amount	Per Unit	% of Project
Acquisition	\$1	\$0	0%
Construction	\$3,245,725	\$324,572	84%
Soft Costs	\$619,859	\$61,986	16%
Developers Fee	\$0	\$0	0%
Reserves	\$10,500	\$1,050	0%
Total	\$3,876,084	\$387,608	100%

### **PROJECT FINANCING**

Source	Amount	Rate	Per Unit	% of Project
HUD 202 Grant	\$2,000,000	NA	\$200,000	51.60%
City HOME Loan	\$1,681,334	NA	\$168,133	43.48%
IL DCEO Grant	\$40,750	NA	\$4,075	1.05%
DCD Donations Tax Credits	\$144,000	NA	\$14,400	3.72%
Sponsor Equity	\$10,000	NA	\$1,000	.25%
Total	\$3,876,084		\$387,608	100%

### City of Chicago Department of Community Development

### **Project Summary**

### Third Quarter 2010

**BORROWER/DEVELOPER:** Volunteers of American of Illinois

**FOR PROFIT/NOT-FOR-PROFIT:** Not-for-Profit

**PROJECT NAME AND ADDRESS:** Hope Manor Apartments

3053 W. Franklin Blvd.

**WARD/ALDERMAN:** 27<sup>th</sup> Ward/ Alderman Walter Burnett

**COMMUNITY AREA:** Humboldt Park

**CITY COUNCIL APPROVAL:** 9/07/10

TYPE OF PROJECT: New construction of a four-story affordable rental development

providing 50 units of housing for veterans at risk of homelessness. Each unit Hope Manor will be fully furnished and equipped with a kitchen and private bathroom. There will also be an on-site laundry facility and fitness center. In addition, Volunteers of America provides job training, case management, education, legal assistance, mental

health services, and substance abuse treatment to veterans.

The developer has applied for CHA project based section 8 vouchers for all studio apartments, and if awarded will allow tenants to not pay any rent out-of-pocket. In addition, a Veterans Administration grant will subsidize rents for all two and three bedroom units, thereby allowing tenants to pay no more than \$100 per month in rent.

MF Loan: \$1,500,000 in HOME

City Land: One parcel appraised at \$540,000 for \$1

Fee Waivers: Standard City MF fee waivers

### **UNIT MIX/ RENTS**

Type	Number	Rent	Income Levels Served	
Studio	5	\$781*	≤30% AMI	
Studio	5	\$781*	≤30% AMI	
Studio	20	\$781*	≤30% AMI	
2-bedroom/ 1-bathroom	10	\$1,025*	≤30% AMI	
3 bedroom/ 2-bathroom	10	\$1,467*	≤30% AMI	
TOTAL	50			

<sup>\*</sup>The developer has applied for project based section 8 vouchers for all studio apartments and it is expected tenants will pay no out-of-pocket rents. VA Grant per diem will subsidize all two and three bedroom units, lowering out-of-pocket rents to \$100.

### Project Summary Hope Manor Apartments Page 2

### PROJECT COSTS

	Amount	% of Project	
Construction	\$10,068,253	<b>Per Unit</b> \$201,365	70%
Soft Costs	\$1,080,760	\$21,616	7%
Lenders Fees & Interest	\$731,855	\$14,637	6%
Developers Fee	\$1,307,859	\$26,157	9%
Reserves	\$1,179,457	\$23,589	8%
Total	\$14,368,184	\$287,364	100%

### PROJECT FINANCING

Source	Amount	Rate	Per Unit	% of Project
IHDA ARRA 1602	\$1,355,973	NA	\$27,120	9.44%
City HOME Loan	\$1,500,000	NA	\$30,000	10.44%
IHDA HOME Loan	\$1,000,000	NA	\$20,000	6.96%
VA Grant	\$1,000,000	NA	\$20,000	6.96%
Deferred Dev. Fee	\$307,859	NA	\$6,157	2.14%
FHLB	\$300,000	NA	\$6,000	2.09%
IHDA DTCs	\$210,900	NA	\$4,218	1.47%
IL DCEO Energy Grant	\$125,000	NA	\$2,500	.87%
NEF Tax Credit Equity	\$8,568,452	NA	\$171,369	59.63%
Total	\$14,368,184		\$287,364	100%

### CITY OF CHICAGO DEPARTMENT OF COMMUNITY DEVELOPMENT

### MULTI-FAMILY DEVELOPMENT CLOSING STATUS REPORT JANUARY -- SEPTEMBER 2010

		City Council		
Development	Developer	Approval Date	Closing Date	Status Comments
Senior Suites - Autumn Green				
at Wright Campus	Senior Lifestyles Corporation	NA (ARRA)	1/29/10	Under construction
Breakthrough Ministry Center	Breakthrough Urban Ministries	NA (DTC)	1/27/10	Construction completed
Hairpin Lofts	Brinshore Development	3/10/10	3/31/10	Under construction
Hancock House Senior	SourcewWorks	12/2/09	01/1/9	Under construction
Enola Dew	Habilitative Systems Inc.	60/6/6	5/27/10	Under construction
Parkside 2A Rental	Holsten Development	4/14/10	6/30/10	Under Construction
Oakwood Shores Senior	Oakwood Shores L.P.	5/12/10	9/29/10	Under Construction
N&S Smith Senior	New Pisgah Baptist Church	7/28/10	9/30/10	Under Construction
Clifton-Magnolia	Community Housing Partners	5/12/10	8/19/10	Under Construction
Mercy Uptown Preservation	Mercy Housing Lakefront	3/10/10	8/5/10	Under Construction
Woodlawn Center South	WCS Preservation Associates	5/12/10	7/23/10	Under Construction
Pomeroy Apartments	Chicago Housing Authority	5/12/10	7/30/10	Under Construction
Park Douglas	Brinshore-Michaels, LLC	6/30/10	9/8/10	Under Construction
West End Phase 2	East Lake/West End, LLC	6/30/10	8/26/10	Under Construction

#### Department of Community Development MULTIFAMILY LOAN COMMITMENTS January 1 - September 30, 2010

Γ	Τ	+	T		12	20		7	20	28	,	6	<u> </u>	Τ	00
	_	=	%			2			2	2				Ľ	ľ
		81-	100%	•	ŧ	,	1	'	<u>'</u>	ŧ	<b>,</b>	•	,	<u>'</u>	
e Level		-19	80%	1	1	1	,	,			ı	,	,	-	
Units by Income Level		51-	%09	26	36	280	•	41	,	49	,	26	,	25	783
Units b		3.	20%	40	1	-	75	12	53	3	59	2	10	20	27.1
		-91	30%	7	ı	,	,	7	39	09	-	5		5	123
		ò	15%	7	ı	,	,	,	,	ı				-	7
	<b></b>	Total	Units	81	48	300	76	67	112	137	09	42	10	50	983
			Loan Amount	2,229,355	2,085,814	7,329,388	2,688,256	3,063,415	3,710,019	8,289,981	2,387,421	3,050,000	1,681,334	1,500,000	38.014.983
			Log	₩	₩	⊌s	₩	₩	↔	↔	€\$	€9	₩.	\$	s
		•	Ward	34	4	46	4	20	27	28	21	24	٥	27	TOTAL
			Primary Project Address	12045 S. Emerald	3753-55 S. Cottage Grove	4946 N. Sheridan, 850 W. Eastwood	3750 S. Cottage Grove Ave.	6227 & 6230 S. Cottage Grove Ave.	544 W. Oak St.	Area bounded by W. Roosevelt, N. Talman, N. Ogden, and N. California	8019-8047 S. Halsted	927 S. Independence	10400-10 S. Michigan	3053 W. Franklin	
		-		Hancock House, LLP	Oakwood Terrace, L.P	Mercy Housing Lakefront			Parkside Nine II, L.P.	Brinshore-Michaels, LLC	Niw Pisgah Missionary Baptist Church	Homan Arthington Foundation/The Shaw Company/William King	Neighborhood Housing Services of Chicago	Volunteers of America	
			ame	Hancock House	Oakwood Terrace	Mercy Preservation	Oakwood Shores Senior The Community Builders, Apartments Inc.	Woodlawn Center South   WCS Preservation Assoc., Apartments   L.P.	Parkside of Old Town	Park Douglas	Naomi & Sylvester Smith Niw Pisgah Missionary Senior Living Center Baptist Church		Roseland Village Intergerational Apartments	Hope Manor	
		Quarter	Approved	lst	1st	1st	2nd	2nd	2nd	D E N	3rd	3rd	3rd	3rd	

Department of Community Development
MULTI-YEAR AFFORDABILITY THROUGH UPFRONT INVESTMENTS (MAUI) COMMITMENTS

#### January 1 - September 30, 2010

	Jewish Elderly			)		Ť	ŧ
***************************************	Sewish Cidelly						<del></del>
	Wilson Yards Family		•				
5/11/2010	5/11/2010 Apts/ Holsten	1026 W. Montrose	\$985,000	α	4 2-bedroom from \$851 to \$170	•	
	Development		2	)	Choose a kind of control of Ch	4	4
	William Varial Canin			1	4 z-Uedi DOM 180M \$65 1 10 \$340		
	MISOL TOTAS SELLO						
5/11/2010	5/11/2010 Apts/ Holsten	1026 W. Montrose	\$1,150,000 14	4	7 1-bedroom from \$625 to \$150	7	^
	Development				7 1-bedroom from \$625 to \$300	`	`
	Melanie Herron Short/			1	3.2-hadroom from \$9.25 to \$050		
	4300 West End 11 C	4300 West End, 4050		*****			
7/14/2010	() () () () () () () () () () () () () (	West End. 4316 West	\$1.797.468	α	4 2-bedroom from \$800 to \$340	*	•
	4050 West End LLC,		0017777	)		4	4
	4316 West End LLC				1 3-bedroom from \$850 to \$300		
		IATOT	84 177 148	90			
				ဂ္ဂ		^	6

# Department of Community Development TAX INCREMENT FINANCING (TIF) MULTIFAMILY COMMITMENTS January 1 - September 30, 2010

Offile by Incoming Love	51 51	-10 -10 -10	50%   60%   80%	50% 60% 80% 100%	50% 60% 80% 100%	50% 60% 80% 100% - 25	50% 60% 80% 100% - 25	50% 60% 80% 100% - 25	50% 60% 80% 100% 40 26
	31- 51- 61-	%08   %09   %0c		- 25		7	2	. 40	
30% 50%	30% 30%	T. T				2	7		55 55
0-15%	%C1-0	ı		7 7		4	1 1		. 12
Total Units 70 28	70 28	28	l	81	\$3,000,000 300		900 59	. 59 000	000 59 000 115 .
Commitment \$5,941,770	\$5,941,770	\$5,941,770		\$575,000	000	\$3,000,000	\$3,000,000	\$4,265,000 59 \$1,225,000 115	\$4,265,000 59 \$4,265,000 115 \$1,225,000 112
Community	Area	500	Avondale	West Pullman		Uptown	Uptown	Uptown Uptown Near West Side	Uptown Uptown Near West Side Near North Side
	-	Ward	21	34		46	46	46 46 2	46 46 27 27
	-	Address	2800-12 N. Milwaukee, 3416 W. Diversy	12045 S. Emerald		4946 N. Sheridan, 850 W. Eastwood	4946 N. Sheridan, 850 W. Eastwood 4412-46 N. Clifton Ave.	W. Eastwood 4412-46 N. Clifton Ave. Area bounded by W. Adams, S. Artesian, W. VanBuren, S. Maplewood	4946 N. Sheridan, 850 W. Eastwood 4412-46 N. Clifton Ave. Area bounded by W. Adams, S. Artesian, W. VanBuren, S. Maplewood 544 W. Oak St.
•		Developer	Brinshore, LLC	Hancock House, LLP 12045 S. Emerald		Mercy Housing Lakefront	using		
		Development	Hairpin Lofts	Hancock House		Mercy Perservation A Housing L	servation agnolia ts	servation agnolia ts Rockwell	servation agnolia Its Rockwell Rental

### Department of Community Development 2010 LOW INCOME HOUSING TAX CREDIT COMMITMENTS

_		· · · · · · · · · · · · · · · · · · ·										
	101+		20	,	_	12	14	20	28	-	-	100
	81. 100%		ŧ	,	,	ı	,	,		ī		
ie Level	61- 80%		•	,	-	,	1		ŧ	,	,	,
Units by Income Level	51- 60%	25	280	104	75	36	34	-	49		26	629
Units Ł	31. 50%		,		-	,	55	53		18	64	166
	16- 30%	1		-	,	,	12	39	09	5	7	123
	0-15%		t	,	,	,	'	'	,	,	7	7
	Total Units	28	300	104	76	48	115	112	137	24	81	1025
	Equity Generated	\$2,413,678	\$12,135,719	\$11,841,611	\$5,555,768	\$7,923,896	\$5,220,763	\$17,883,212	\$21,942,431	\$4,917,595	\$7,121,534	\$96,956,207
	Tax Credit Allocation	\$310,503	\$1,685,517	\$1,354,229	\$740,843	\$1,100,651	\$715,173	\$2,450,000	\$2,743,365	1602 Exchange	1602 Exchange	\$11,100,281
	Ward	25	46	48	4	4	2	27	28	7	34	TOTAL
	Primary Project Address	2800-12 N. Milwaukee, 3416 W. Diversy	4946 N. Sheridan, 850 W. Eastwood	5650 N. Kenmore Ave.	3750 S. Coffage Grove Ave.	3753-55 S. Cottoge Grove	Area bounded by W. Adams, S. Artesian, W. VanBuren, S. Maplewood	544 W. Oak St.	Area bounded by W. Brinshore-Michaels, Roosevelt, N. Talman, N. LLC California California	8425 S. Saginaw	12045 S. Emerald	
	Developer	Brinshore, LLC	Mercy Housing Lakefront	Chicago Housing Authority	Oakwood Shores L.P., The Community Builders, Inc.	Oakwood Terrace, 3	East Lake/West End, Area bounded by W. LLC VanBuren, S. Artesian, VanBuren, S. Maplew	Parkside Nine II, L.P.	Brinshore-Michaels, R LLC	esn	Hancock House,	
	Approved Development Name	Hairpin Loffs	Mercy Housing Preservation	Pomeroy Apartments	Oakwood Shores Senior Apartments	Oakwood Terrace	West End/Rockwell Phase II-A Rental	Parkside of Old Town	Park Douglas	Bettenforf Place SRO	Hancock House	
	Approved	1st	]st	2nd	2nd	то (	2nd	2nd	2nd	] st	1st	
		STAX CREDITS				LOCATION	YNNNYF Y	, HOQ	2010	:µau8e 903		

# Department of Community Development MULTI-FAMILY MORTGAGE REVENUE BOND COMMITMENTS January 1 - September 30, 2010

										Units b	Units by Income Level	e Level		
Quarter						•	Total	6	-91 -0	31-   51-		61- 81-	-18	101+
Approved	Approved Development Name	Developer	Primary Project Address	Ward	Bond A	Ward Bond Allocation	Units	15%		20%		80%	100%	%
1st	Hairpin Lofts	Brinshore, LLC	2800-12 N. Milwaukee, 3416 W. Diversy	25	₩	000'009'9	28	,	,	,	25	,	,	е
1st	Mercy Housing Preservation	Mercy Housing Lakefront	4946 N. Sheridan, 850 W. Eastwood	46	69	33,000,000	300	1		'	280	'	,	20
2nd	Pomeroy Apartments	Chicago Housing Authority	5650 N. Kenmore	48	\$	23,000,000	104	,	-	,	104	,	,	,
2nd	Oakwood Shores Senior ILP., The Aparlments Communi	Oakwood Shores LP., The Community Builders, Inc.	3750 S. Coffage Grove Ave.	4	69	13,000,000	76	1	-	j	75	,	1	_
				TOTAL \$	1 1	75,600,000	508	'	F	,	484	,		24

### Department of Community Development MULTI-FAMILY CITY LAND COMMITMENTS January 1 - September 30, 2010

								Units by Income Level	hcom	e l eve		
				Value of								
Quarter	Development			Land Write	Total		16-	31-	51-	-19	81-	101+
Approved	Name	Developer	Primary Project Address	Down	Units 0-15%		30%	20%	%09	80%	100%	, %
1st	Hairpin Lofts	Brinshore, LLC	2800-12 N. Milwaukee, 3416 W. Diversy	\$ 2,899,000	28	,	,	,	25	,		3
1st	Hancock House	Hancock House, LLP	12045 S. Emerald	\$ 449,000	18	7	7	40	26	,	F	-
1st	Oakwood Terrace	OakwoodTerrace, L.P.	3753-55 S. Cottage Grove	\$ 959,000	48	ļ ,		,	36	,	ę	12
2nd	Park Douglas	Park Douglas Brinshore-Michaels, LLC	Area bounded by W. Roosevelt, N. Talman, N. Ogden, and N. California	\$ 774,965	137	,	09		49	-	1	28
3rd	Smith Senior Living	New Pisgah Missionary Baptist Church	8019-8047 S.Halsted	\$ 356,999	09	1		59	,		-	-
3rd	Hope Manor	Volunteers of America	3053 W. Franklin	\$ 539,999	50	,	5	20	25		,	
3rd	Roseland Village	NHS Redevelopment Corp.	10400-10 S. Michigan Ave.	\$ 359,999	10		,	0.	,	,		'
			TOTAL	TOTAL \$ 6,338,962	414	1	72	129	141	ľ	,	45

### Department of Community Development ILLINOIS AFFORDABLE HOUSING TAX CREDIT COMMITMENTS

#### State Fiscal Years 2010

	101+	%	20	28	10	58
	81- 101+	100%	,		-	-
e Level	-19	80%	ı	,,,,,,	-	-
Units by Income Level	51-	%09	ı	49	-	49
Units b	31-	30% 50% 60%	53	*	10	63
	16-	30%	39	09	,	66
		0-15%		,	,	1
		Units	112	137	10	259
	Resources	Generated Units 0-15%	\$2,040,000 112	\$465,435 137	\$144,000 10	\$2,649,435 259
	Tax Credit	Reservation	\$2,500,000	\$774,696	\$359,999	\$3,274,696
χ̈	Credit	Year	2008/ 2009	2010	2010	PROJECTS
		Address	544 W. Oak St.	Area bounded by W. Roosevelt, N. Talman, N. Ogden, and N. California	10400-10 S. Michigan Ave.	TOTAL APPROVED TAX CREDIT I
		Approved Development Name	Parkside of Old Town	Park Douglas	3rd Roseland Village	DT
	Quarter	Approved	2nd	2nd	3rd	
	-					_

CHICAGO LOW-INCOME HOUSING TRUST FUND RENTAL SUBSIDY PROGRAM AS OF SEPTEMBER 30, 2010

and invited Q	Amount	11.1.1		Income		
Address of Project	Afrinual Subsidy		Lotal Number of Units Receiving Assistance and Breakdown of Subsidized Rents	Level	Ward	Community Area
Avelar, Manuel 2735-37 W. Chanay	\$ 16440	3 unit(s)	7 br: 1, \$525 to \$125	3: 0-15%	_	22
Barnes Real Estate 2658 W. Armitage	\$ 10920	1 unit(s)	ž —	70000 / 1 1	<b></b>	Logan square
Bickerdike Redevelopment Corp (Howard Apartments LP) 1567-69 N. Hoyne	\$ 38400	16 unit(s)	Studios: 14, \$538 to \$210-\$338 1 br: 2, \$614 to \$269-\$357	12: 0-30% 4: 16-30%	-	East Garrield Park 24 West Town
Ferrer, Francisca 2944 N. Rockwell	\$ 5028	1 unit(s)	2 br: 1, \$750 to \$331	1. 16-30%		21 Avondale
Fregoso, Leticia & Joaquin 3415 W. Lyndale / 2449 N. Maplewood	\$ 15480	2 unit(s)	2 br: 2, \$1250 to \$605	2: 16-30%	-	22 Logan Square
Hernandez, Monserrate 2540 W. Augusta	\$ 8688	2 unit(s)	3 br: 2, \$735-866 to \$300-577	1: 0.15%	-	24 West Town
Putz, Erica 2856 N. Rockwell	\$ 15360	2 unit(s)	2 br: 2, \$985 to \$260-\$430	1: 0-15%		21 Avondale
Renaissance Companies (Wicker Park Renaissance LP) 1527 N. Wicker Park	\$ 6300	1 unit(s)	Studios: 1, \$790 to \$160	2: 0-15%		24 West Town
Renaissance Realty Group, Inc. (Renaissance West) 2517 W. Fullerton	\$ 95820	30 unit(s)	Studios: 13, \$541-586 to \$306-351 and 17, \$541-586 to \$306-351	30: 16- 30%	 	22 Logan Square
Torres, Maria G. 1544 N. Bosworth	\$ 4200	1 unit(s)	1 br: 1, \$850 to \$500	1: 0-15%	-	24 West Town
Barnes Real Estate 2710 W. Jackson	\$ 71800	24 unit(s)	Studios: 14, \$375 to \$150 and 10, \$470 to \$130	24: 0-15%	2	27 East Garfield Park
Barnes Real Estate 319 S. California	\$ 10800	1 unit(s)	3 br: 1, \$1,100 to \$200	1: 0-15%	2	27 East Garfield Park

CHICAGO LOW-INCOME HOUSING TRUST FUND RENTAL SUBSIDY PROGRAM AS OF SEPTEMBER 30, 2010

Organization	Amount of	Total No	Total Number of Units Receiving Assistance and			Community
Address of Project	Annual Subsidy		Breakdown of Subsidized Rents	Served	Ware	
Barnes Real Estate	\$ 7620	1 unit(s)	3 br. 1, \$800 to \$165	1: 0-15%	2   2	27
2847 W. Congress						East Garfield Park
Harris Jr., Roosevelt	\$ 11760	1 unit(s)	4 br: 1, \$1,200 to \$220	1: 0-15%	1% 2	27
2724 W. Jackson						East Garfield Park
Herron Enterprises	\$ 27816	6 unit(s)	1 br: 2, \$700 to \$316-412	%08-91 :9	10% 2	27
122-24 S. California	·		2 br: 4, \$800 to \$349-412			East Garfield Park
Herron Enterprises	\$ 22584	3 unit(s)	3 br: 3, \$950 to \$200-\$414	2: 0-15%	3% 2	27
116-18 S. California				1: 16-30%	%0%	East Garfield Park
Mercy Housing Lakefront	\$ 36012	26 unit(s)	SROs: 24, \$330 to \$305-\$70 and	26: 0-1	0-15% 2	33
(South Loop Apts)			2, \$350 to \$99-\$70	0: 16-30%	%01	Near South Side
1521 S. Wabash						
A Safe Haven LLC /	\$ 69480	8 unit(s)	2 br: 2, \$800 to \$370	4: 0-15%	3%	38
KWA Holdings LLC			3 br: 2, \$950 to \$200-\$410	4: 16-30%	— %OS	Grand Boulevard
4750-58 S. Michigan / 64 E. 48th			4 br: 4, \$1100 to \$220-\$470			
Barnes Real Estate	\$ 32460	5 unit(s)	1 br: 3, \$600 to \$125-140	5: 0-15%	3%	35
3840-02 S. King Dr			2 br: 2, \$780 to \$125-140			Douglas
Barnes Real Estate	\$ 17520	2 unit(s)	5 br: 2, \$990 to \$260		က	38
4824 S. Prairie			A desiration of the medical section of the section	2: 16-30%	%0%	Grand Boulevard
Barnes Real Estate	\$ 21624	2 unit(s)	2 br: 1, \$982 to \$190	2: 0-15%	3% 3	38
4637-39 S. Prairie			5 br: 1, \$1250 to \$240			Grand Boulevard
Barnes Real Estate	\$ 7380	] unit(s)	3 br: 1, \$1050 to \$435	1: 0-15%	3% 3	61
4749 S. Throop						New City
Barnes Real Estate	\$ 17520	1 unit(s)	5 br: 1, \$1700 to \$240	1: 0-15%	3%	38
4221 S. Prairie						Grand Boulevard
Chicago Metro Hsg Dev Corp	\$ 26280	4 unit(s)	2 br: 3, \$875 to \$340		m	38
(Progressive Square LP) 4748-56 S. Wabash			3 br: 1, \$975 to \$390	4: 16-30%	30%	Grand Boulevard
4/40-Jo 3, YYGDGSH						

CHICAGO LOW-INCOME HOUSING TRUST FUND RENTAL SUBSIDY PROGRAM AS OF SEPTEMBER 30, 2010

CONTRACTOR OF THE PROPERTY OF	LWBLN GO,	0107					
Organization	Jo	Total Ne	ımber	Total Number of Units Receiving Assistance and	Income		Confidence of the
Address of Project	Annual Subsidy		Breakd	Breakdown of Subsidized Rents	Served	Ward	Area
hicago Metro Hsg Dev Corp	\$ 6120	1 unit(s)	1 br.	1, \$630 to \$120	1: 0-15%	8	40
c/o Kass Management 5152-78 S. King Dr			******************************				Washington Park
Dubiel, Morgan 4149 S. Wells	\$ 8760	1 unif(s)	2 br:	1, \$900 to \$170-340	1: 0-15%	က	37 Fulley Dock
Holsten Management	\$ 17340	7 unit(s)	1 br:	7, \$580-\$705 to \$380-\$505		8	33
(Hilliard Homes LP) 2111 S. Clark					7; 16-30%		Near South Side
Hull, Stanley 8010 S. Evans	09/8 \$	1 unit(s)	2 br:	1, \$900 to \$170	1: 0-15%	က	Chatham
Jackson, Sammie 4945 S. Halsted	\$ 6120	1 unit(s)	2 br:	1, \$900 to \$390	1. 16-30%	က	61
King Preservation LP	\$ 54948	8 unit(s)	2 br:	5, \$725 to \$190-279	1 -		38
5049 S. King Drive							Grand Boulevard
The state of the s			3 br:	1, \$1,050 to \$260			
Metroplex (Park Ante 14 Partmership)	\$ 211892	38 unif(s)		3, \$675 to \$140		3	40
220 E. Garfield / 5730 S. Calumet			. Ja 7	16, \$740-833 to \$431-421 and 2, \$850 to \$170	32: 16- 30%		Washington Park
			3 br:	12, \$860 to \$490 and 3. \$900-950 to \$360-258			
Tria Adealfi, LLC /	\$ 7650	1 unit(s)	4 br:	1, \$1,100 to \$465	1: 16-30%	က	38
Redevelopment Services Corp. 4331 S. King Dr							Grand Boulevard
alker Properties, Inc.	\$ 19140	5 unit(s)	2 br:	4, \$505-\$575 to \$140-325	3: 0-15%	က	38
4457-59 S. Indiana			3 br:	1, \$575 to \$325	2: 16-30%		Grand Boulevard
Chicago Metro Hsg Dev. Corp (Kenwood Oakland LLC)	\$ 21840	2 unit(s)	4 br:	2, \$1,350 to \$440		4	39
4341-43 S. Greenwood					7: 10-30%	·	Kenwood
						*	

CHICAGO LOW-INCOME HOUSING TRUST FUND RENTAL SUBSIDY PROGRAM AS OF SEPTEMBER 30, 2010

Address of Project         Amount of Junis Address of Project         Total Number of Units Receiving Assistance and Amount of Subsidized Renss         Income Laws	MENTAL CODGID I INCOMMING OF ICHIDEN OO, 20	American So,	0				
Stroke   1   Unit(s)   1 hr. 2,\$750 to \$140   11: 0-15%   2 hr. 7,\$925 to \$170   2 hr. 7,\$925 to \$170   3 hr. 2,\$1100 to \$200   2: 0-15%   1:	Organization Address of Project	Annual Subsidy	Total M	mber of Units Receiving Assistance and Breakdown of Subsidized Rents	Income Level Served	Ward	Community Area
S   11280   2 unit(s)   5 tradios: 2, \$600 to \$130   2: 0-15%	Community Housing Partners II LP 3555 S. Cottage Grove	09966\$	11 unit(s)			4	36 Oakland
S   10500   1 unit(s)   5 br: 1, \$1,050 to \$175   1: 0-15%	Hinojoso, Oscar 5222 S. Harper	\$ 11280		)S:		4	41 Hvde Park
self \$ 5900   1 unit(s)   3 br: 1,\$1025 to \$200   1: 0-15%    self \$ 53640   10 unit(s)   2 br: 10,\$597-\$800 to \$150-\$400   10: 0-15%    a \$ 16800   2 unit(s)   3 br: 2,\$900 to \$200   1: 0-15%    b \$ \$ 5720   1 unit(s)   3 br: 1,\$950 to \$390   1: 16-30%    a \$ \$ 13520   3 unit(s)   2 br: 2,\$775 to \$170   2: 0-15%    b \$ \$ 23520   3 unit(s)   2 br: 1,\$950 to \$360   1: 16-30%    e \$ \$ \$ 5020   1 unit(s)   2 br: 1,\$950 to \$365   1: 16-30%    d \$ \$ \$ 10800   1 unit(s)   3 br: 1,\$950 to \$355    d \$ \$ \$ \$ \$ \$ \$ \$ \$ \$ \$ \$ \$ \$ \$ \$ \$ \$	Oates, Beutonna 4340 S. Lake Park	\$ 10500	1 unit(s)	۲)		4	39 Kenwood
self \$ 53640 10 unit(s) 2 br: 10,\$597-\$800 to \$150-\$400 10: 0-15% at \$ 16800 2 unit(s) 3 br: 2,\$900 to \$200 1: 0-15% 1: 16-30% at \$ 6720 1 unit(s) 3 br: 1,\$950 to \$390 1: 16-30% at \$ 23520 3 unit(s) 2 br: 2,\$775 to \$170 2 unit(s) 2 br: 1,\$850 to \$340 1: 16-30% at \$ 5 7020 1 unit(s) 2 br: 1,\$850 to \$340 1: 16-30% at \$ 5 7020 1 unit(s) 2 br: 1,\$850 to \$365 1: 16-30% at \$ 5 7020 1 unit(s) 3 br: 1,\$950 to \$365 1: 16-30% at \$ 5 10800 1 unit(s) 3 br: 1,\$1100 to \$390 2: 16-30% at \$ 5 10800 2 unit(s) 3 br: 1,\$1100 to \$390 2: 16-30% at \$ 5 21600 2 unit(s) 3 br: 2,\$1100 to \$390 2: 16-30% at \$ 5 21600 2 unit(s) 3 br: 2,\$1100 to \$390 2: 16-30% at \$ 5 21600 2 unit(s) 3 br: 2,\$1100 to \$390 2: 16-30% at \$ 5 21600 2 unit(s) 3 br: 2,\$1100 to \$390 2: 16-30% at \$ 5 21600 2 unit(s) 3 br: 1,\$100 to \$390 2: 16-30% at \$ 5 21600 2 unit(s) 3 br: 1,\$100 to \$390 2: 16-30% at \$ 5 21600 2 unit(s) 3 br: 1,\$100 to \$390 2: 16-30% at \$ 5 21600 2 unit(s) 3 br: 1,\$100 to \$390 2: 16-30% at \$ 5 21600 2 unit(s) 3 br: 1,\$100 to \$390 2: 16-30% at \$ 5 21600 2 unit(s) 3 br: 1,\$100 to \$390 2: 16-30% at \$ 5 21600 2 unit(s) 3 br: 1,\$100 to \$390 2: 16-30% at \$ 5 21600 2 unit(s) 3 br: 1,\$100 to \$390 2: 16-30% at \$ 5 21600 2 unit(s) 3 br: 1,\$100 to \$390 2: 16-30% at \$ 5 21600 2 unit(s) 3 br: 1,\$100 to \$390 2: 16-30% at \$ 5 21600 2 unit(s) 3 br: 1,\$100 to \$390 2: 16-30% at \$ 5 21600 2 unit(s) 3 br: 1,\$100 to \$300 to \$100 2 unit(s) 3 br: 1,\$100 to \$300 to \$100 2 unit(s) 3 br: 1,\$100 to \$300 to \$100 2 unit(s) 3 br: 1,\$100 to \$100 2 unit(s) 3 to \$100	Sardin, Darlene 8722 S. Crandon	\$ 9900	1 unit(s)			4	48 Calumet Heiahts
\$ 16800 2 unit(s) 3 br: 2, \$900 to \$200 1 1: 0-15% 1: 16-30% 1 unit(s) 3 br: 1, \$950 to \$390 1 1: 16-30% 1: 16-30% 1 unit(s) 3 br: 1, \$950 to \$390 1 1: 16-30% 1: 16-3	W. & W. Properties LLC 4611-17 S. Drexel	\$ 53640	10 unit(s)			4	39 Kenwood
rde         \$ 6720         1 unit(s)         3 br: 1,\$950 to \$390         1: 16-30%           IChannel Price)         \$ 23520         3 unit(s)         2 br: 2,\$775 to \$170         2: 0-15%           Clyde / 2106-08 E 68th         \$ 6120         1 unit(s)         2 br: 1,\$850 to \$200         1: 16-30%           ad St         \$ 7020         1 unit(s)         3 br: 1,\$850 to \$365         1: 16-30%           III LP         \$ 7020         1 unit(s)         3 br: 1,\$950 to \$365         1: 16-30%           nwood         \$ 10800         1 unit(s)         3 br: 1,\$1100 to \$200         1: 16-30%           an         \$ 21600         2 unit(s)         3 br: 1,\$1100 to \$390         2: 16-30%           Ridgeland         \$ 82710         2 unit(s)         1 br: 6,\$380 to \$52-\$356         22: 0-15%           Ridgeland         3 br: 10,\$530 to \$41-\$385         22: 0-15%	AIC Holdings, LLC 2017-19 E. 72nd	\$ 16800	2 unit(s)			5	43 South Shore
8 E 68th       \$ 23520       3 unit(s)       2 br: 2,\$775 to \$170       2 corp.       2 br: 1,\$950 to \$200       1: 16-30%       1: 16-30%         \$ 6120       1 unit(s)       2 br: 1,\$850 to \$340       1: 16-30%       1: 16-30%       1: 16-30%         \$ 7020       1 unit(s)       3 br: 1,\$950 to \$365       1: 16-30%       1: 16-30%       1: 16-30%         \$ 10800       1 unit(s)       3 br: 1,\$1100 to \$390       1: 0-15%       2: 16-30%         \$ 21600       2 unit(s)       3 br: 2,\$1100 to \$350       2: 16-30%       2: 16-30%         \$ 82710       22 unit(s)       1 br: 6,\$380 to \$52-\$356       22: 0-15%       22: 0-15%         \$ 2 br: 6,\$475 to \$65-\$219       3 br: 10,\$530 to \$41-\$385       22: 0-15%	All Properties 6734 S. Clyde	\$ 6720	1 unit(s)	_`	i	5	43 South Shore
St       \$ 6120       1 unit(s)       2 br:       1,\$850 to \$340       1: 16-30%         LP       \$ 7020       1 unit(s)       3 br:       1,\$950 to \$365       1: 16-30%         Hyde       \$ 10800       1 unit(s)       3 br:       1,\$1100 to \$200       1: 0-15%         rood       \$ 21600       2 unit(s)       3 br:       2,\$1100 to \$390       2: 16-30%         Development Corp.       \$ 82710       22 unit(s)       1 br:       6,\$380 to \$52-\$356       22: 0-15%         3 br:       10,\$530 to \$475 to \$65-\$219       22: 0-15%       3 br:       10,\$530 to \$41-\$385	All Properties (Channel Price) 6757-59 S Clyde / 2106-08 E 68th	\$ 23520	3 unit(s)	2, –		2	43 South Shore
S. Clyde       \$ 7020       1 unit(s)       3 br: 1, \$950 to \$365       1: 16-30%         Enwood       \$ 10800       1 unit(s)       3 br: 1, \$1100 to \$200       1: 0-15%         gan       \$ 21600       2 unit(s)       3 br: 2, \$1100 to \$390       2: 16-30%         S. Chappel       \$ 2 unit(s)       1 br: 6, \$380 to \$52-\$356       2: 16-30%         S. Ridgeland       2 br: 6, \$475 to \$65-\$219       22: 0-15%         S. Ridgeland       3 br: 10, \$530 to \$41-\$385	Beverly, Vernita 2055 E 72nd St	\$ 6120	1 unit(s)	Į	1	2	43 South Shore
enwood       1 unit(s)       3 br: 1, \$1100 to \$200       1: 0-15%         gan       \$ 21600       2 unit(s)       3 br: 2, \$1100 to \$390       2: 16-30%         S. Chappel       \$ 82710       22 unit(s)       1 br: 6, \$380 to \$52-\$356       22: 0-15%         S. Ridgeland       3 br: 10, \$530 to \$41-\$385       22: 0-15%	CJD Projects III LP 6936-44 S. Clyde	\$ 7020	1 unit(s)	1	1: 16-30%	5	43 South Shore
\$ 21600 2 unit(s) 3 br: 2, \$1100 to \$390 2: 16-30%	Dibane LLC 7353 S. Kenwood	\$ 10800	1 unit(s)		1: 0-15%	5	43 South Shore
\$ 82710 22 unit(s) 1 br: 6, \$380 to \$52-\$356 22: 0-15% 2 br: 6, \$475 to \$65-\$219 3 br: 10, \$530 to \$41-\$385	Dubiel, Morgan 7437-39 S. Chappel	\$ 21600	2 unit(s)		l	5	43 South Shore
	Family Rescue Development Corp. 6820-30 S. Ridgeland	\$ 82710	22 unit(s)	6, 6		5	43 South Shore

CHICAGO LOW-INCOME HOUSING TRUST FUND RENTAL SUBSIDY PROGRAM AS OF SEPTEMBER 30, 2010

Amount	Amount	)					
Organization	Jo	Total No	Number of Units Receiving Assistance and	ome	Income		Community
Address of Project	Annual Subsidy		Breakdown of Subsidized Rents		Level	Ward	Area
Island Terrace Apartments	\$ 13272	2 unit(s)	1 br: 1, \$781 to \$264		1: 0-15%	5	42
6430 S. Stony Island		!	2 br: 1, \$955 to \$366		1: 16-30%		Woodlawn
King Oden c/o Unique Real Estate	\$ 7200	1 unit(s)	3 br. 1, \$900 to \$300			5	42
1509 E. Marquette	-				1: 16-30%		Woodlawn
Kingston Properties LLC	\$ 40800	7 unit(s)	Studios: 7, \$635 to \$130		7: 0-15%	5	43
7110-16 S. Cornell							South Shore
Lakeside Real Estate	\$ 42840	8 unit(s)	1 br: 4, \$725 to \$195 and		4: 0-15%	5	43
(2358 E 70th Place LLC)			4, \$725 to \$290-477		4: 16-30%		South Shore
Z338 E. / Oth Place						***********	
Luster, Jacqueline	\$ 5700	1 unit(s)	2 br: 1, \$700 to \$225		1: 0-15%	5	43
2353 E. 70th St.			The second secon				South Shore
M & A Management	\$ 46860	5 unit(s)	2 br: 1, \$800 to \$170		4: 0-15%	5	43
7001-09 S. Clyde / 2107 E 70th			3 br: 1, \$1,200 to \$325 and	•	1: 16-30%		South Shore
			3, \$1000 to \$200				
M & A Management	\$ 87360	10 unit(s)	2 br. 4, \$850 to \$170-340		10: 0-15%	5	69
(Andrzei and Margaret Pacult) 7834-44 S. Ellis			3 br: 6, \$1000 to \$200-390				Greater Grand Boulevard
Oliwa, Slawomir	\$ 22440	2 unit(s)	1 br: 2, \$935 to \$0		2: 0-15%	5	43
6946 S. Dorchester / 1401-09 E. 69th							South Shore
Pro Invest Realty	\$ 34716	6 unit(s)	1 br: 5, \$650 to \$140 and 1, \$500 to \$157	T	6: 0-15%	5	43
(TWG Merrill South LLC) 7048-50 S. Merrill		-				)	South Shore
Scher, Jason c/o Urban Properties (6914 S Clyde LLC)	\$ 28500	6 unit(s)	Studios: 2, \$500 to \$130 1 br: 4, \$550 to \$140		6: 0-15%	2	South Shore
6916 S. Clyde							>

NEINIAL JUDGIU I NOUNAWI AS OF JENIBER SO, ZO	LIMBER OC,	0107					
Organization Address of Project	Amounit of Annual Subsidy	Total No	Total Number of Units Receiving Assistance and Breakdown of Subsidized Rents	and	Income Level Served	Ward	Community Area
The Genesis Group 7024, Inc. 7024-32 S. Paxton	\$51768	8 unif(s)	2 br: 2, \$775 to \$196-\$125 and 3, \$775 to \$300 -\$250 3 br: 1, \$775 to \$200 and 2, \$815 to \$345-\$250		3: 0-15% 5: 16-30%	5	43 South Shore
WECAN 1554-56 E. 65th	\$ 46656	8 unit(s)			8: 0-15%	5	42 Woodlawn
Wilbourn, Sandy 6511 S. Blackstone	\$ 5724	1 unit(s)	_`		1: 16-30%	5	42 Woodlawn
Wolcott Real Property (TWG Shorewood LLC) 1734 E. 72nd	\$ 12240	2 unit(s)	1 br: 2, \$650 to \$140		2: 0-15%	5	43 South Shore
Wolcott Real Property (TWG Shorewood LLC) 1734 E. 72nd	\$ 37860	6 unit(s)	1 br: 2, \$650 to \$140 and 2, \$675 to \$140-285 2 br: 2, \$775 to \$170-340		4: 0-15% 2: 16-30%	5	43 South Shore
7854 S. Ellis LLC (Izabela Dawid) 7854 S. Ellis	\$ 30600	4 unit(s)	1		4: 0-15%	9	69 Greater Grand Boulevard
7948-58 Wabash LLC (Gurvayse Wilkes) 7948-58 S. Wabash / 20-22 E 80th	0966\$	2 unit(s)	1 br: 2, \$700 to \$285		2: 16-30%	9	44 Chatham
Baldwin, Stephanie Monique 147 W. 71st St	\$ 8520	1 unit(s)	3 br: 1, \$1100 to \$390		1: 16-30%	9	69 Greater Grand Crossina
Barnes Real Estate 7531 S. Eberhart	\$ 7896	1 unit(s)	5 br: 1, \$1,093 to \$435		1: 0-15%	9	69 Greater Grand Crossina
Boyd, Christopher / DAQ Inc. 6712 S. Halsted	\$ 9360	1 unit(s)	2 br: 1, \$975 to \$195		1: 0-15%	9	68 Englewood

CHICAGO LOW-INCOME HOUSING TRUST FUND RENTAL SUBSIDY PROGRAM AS OF SEPTEMBER 30, 2010

	A manual	2					
Organization Address of Project	Annual Subsidy	Total N	Total Number of Units Receiving Assistance and Breakdown of Subsidized Rents	nce and	Income Level Served	Ward	Community Area
Breges Mgt (Lynette & Jerry Hopkins) 7557-59 S. Calumet / 348-58 E 76th	\$ 15120	3 unit(s)	1 br: 2, \$600-650 to \$140-285 2 br: 1, \$775 to \$340		3: 0-15%	9	69 Greater Grand Crossing
Brown, Yolanda 7556 S. Langley / 654 E 76th	\$ 7620	1 unit(s)	Studios: 1, \$775 to \$140	a manadatah, pertebutuan dan kanadatah	1: 0-15%	9	69 Ground Couring
Ekong, Eno 6712 S. Emerald	\$ 8100	1 unit(s)	3 br: 1, \$900 to \$225		1: 0-15%	9	68 Frodewood
Kennedy, Sonia 7110 S. Lafayette	\$ 12960	1 unit(s)	4 br: 1, \$1300 to \$220	The state of the s	1: 0-15%	9	69 Greater Grand
Kennedy, Sonia 57 W. 74th St.	0009 \$	1 unit(s)	2 br: 1, \$775 to \$275		1: 16-30%	9	69 Greater Grand
Markotic, Luka 7203-07 S Vincennes	\$ 21900	5 unit(s)	1 br: 5, \$650 to \$365		5: 16-30%	9	69 Greater Grand Crossing
Marsh, Mary Ann & Reginald 7538 S. Rhodes	\$ 5832	1 unit(s)	3 br: 1, \$1,100 to \$614	A TANGET OF THE PARTY OF THE PA	1: 16-30%	9	69 Greater Grand
Payne, Charles 7331 S. Vernon	\$ 5460	1 unit(s)	1 br: 1, \$800 to \$345		1: 16-30%	9	69 Greater Grand Crossina
Peoples, Sedalia 6948 S. Wabash	\$ 11400	1 unit(s)	3 br: 1, \$1150 to \$200		1: 0-15%	9	69 Greater Grand Crossina
Pierce, Lee & Barbara 7934-42 S. Wabash	\$ 6720	1 unit(s)	1 br: 1, \$700 to \$140	and the state of t	1: 0-15%	9	44 Chatham
Stephens, Stephanie 7445-47 S. Rhodes	\$ 11580	2 unit(s)	1 br: 1, \$600 to \$140 2 br: 1, \$675 to \$170	101	2: 0-15%	9	69 Greater Grand Crossina
							0

RENIAL SUBSIDI FROGRAM AS OF SEPTEMBER SO, ZOI	IEMBER SU, A	0107					
Organization Address of Project	Amount of Annual Subsidy	Total Nu	ımber o Breakd	Total Number of Units Receiving Assistance and Breakdown of Subsidized Rents	Income Level Served	Ward	Community Area
<b>687 Property Group LLC</b> 7526-36 S. Colfax	\$ 83880	8 unit(s)	2 br:	3, \$900 to \$170 5, \$950-1050 to \$200	8: 0-15%	7	43 South Shore
<b>7613 Kingston, LLC</b> 7613-17 S. Kingston	\$ 24600	4 unit(s)	2 br:	3, \$725 to \$170 and 1, \$725 to \$340	3: 0-15% 1: 16-30%	7	43 South Shore
Adebayo, Emmanuel 8513 S. Saainaw	\$ 4800	1 unit(s)	1 br:	1, \$540 to \$140		7	46 South Chicago
Amuwo, Shaffdeen / Public Health Associates LLC 2666 E. 78th	\$ 8352	2 unit(s)	2 br:	2, \$750-\$700 to \$500-\$250	1: 0-15% 1: 16-30%	7	43 South Shore
de la Cruz, Modesto 1145 N. Keeler	\$ 7800	1 unit(s)	2 br:	1, \$850 to \$200	1: 0-15%	7	43 South Shore
Dibane LLC 9747 S. Merrion	\$ 12720	1 unit(s)	5 br:	1, \$1300 to \$240	1: 0-15%		51 South Deering
Elahi, Anis c/o Paramont Mgt Co 7701 S. Yates	\$ 8160	1 unit(s)	2 br:	1, \$850 to \$170	1: 0-15%	7	43 South Shore
El-Amin, Jihad 6613 S. Langley	\$ 7500	l unit(s)	3 br:	1, \$1025 to \$400	1: 16-30%	7	46 South Chicago
Globe Realty 7559 S. Essex	\$ 5580	1 unit(s)	3 br:	1, \$900 to \$435	1: 16-30%		43 South Shore
H&J Real Estate (7763 S Shore Drive LLC) 3000-08 E. 78th / 7763 S. Shore Dr	\$ 6900	1 unit(s)	2 br:	1, \$750 to \$175	1: 0-15%		43 South Shore
Hawthorn Property Mgt (Newby Partners) 2512-14 E. 79th	\$ 27600	5 unit(s)	1 br:	5, \$600 to \$140	5: 0-15%	7	43 South Shore
IBF Property Mgt (2523 75th LLC) 2523 E. 75th / 7502 S. Kingston	\$ 33600	5 unit(s)	1 br:	5, \$700 to \$140-265	5: 0-15%	7	43 South Shore

CHICAGO LOW-INCOME HOUSING TRUST FUND RENTAL SUBSIDY PROGRAM AS OF SEPTEMBER 30, 2010

Amount	Amount			•		
Organization Address of Project	Ammod	Total No	Total Number of Units Receiving Assistance and Breakdown of Subsidized Rents	Level	Ward	Community Area
	Subsidy			naviae		
Jackson, Safiyah	\$ 8760	1 unit(s)	2 br: 1, \$900 to \$170	1: 0-15%	7	46
8737 S. Colfax						South Chicago
Jean, Hector	\$ 7020	1 unit(s)	4 br: 1, \$790 to \$205	1: 0-15%	7	43
2815 E. 76th St.			Company of the control of the contro			South Shore
Luce, John (American NB&TCO OF	\$ 22236	6 unit(s)	Studios: 5, \$465 to \$297-\$155	5: 0-15%	7	46
7901-05 S. Kingston			1, \$650 to \$0			South Chicago
McKey & Poague RES Inc	\$ 6420	1 unit(s)	7 br: 1, \$675 to \$140	1: 0-15%	7	46
(Derosena, Lucien)						South Chicago
3033-41 E / YIN						
Monroe, Antoinette	\$ 9240	1 unit(s)	2 br: 1, \$960 to \$190	1: 0-15%	7	43
/33/ S. Shore Dr.						South Shore
MPM Property Mgt	\$ 66720	10 unit(s)	Studios: 2, \$670 to \$130-265	5: 0-15%	7	46
(Mack Parham)			1 br: 8, \$700 to \$140-285	5: 16-30%		South Chicago
7951-55 S. Muskegon /						)
2818-36 E 78th &						
7750-56 S. Muskegon						
Nwanah, Patrick	\$ 7164	1 unit(s)	2 br: 1, \$775 to \$178	1: 0-15%	7	43
7827 S. Colfax			**************************************			South Shore
Ocie & Stephanie Windham	\$ 25680	3 unit(s)	2 br: 3, \$850-900 to \$170-340	3: 0-15%		43
2531-41 E. 73rd St.	***************************************		Probability (Addition of the Control			South Shore
Oldshore LLC	\$ 6120	1 unit(s)	2 br: 1, \$850 to \$340	1: 0-15%	7	43
7210 S. Yates		100000000000000000000000000000000000000				South Shore
Perteit, Joseph	\$ 5520	1 unit(s)	1 br: 1, \$600 to \$140	1: 0-15%	7	46
8150 S. Shore Dr						South Chicago
Pro Invest Realty LLC	\$ 105120	17 unit(s)	1 br: 8, \$650 to \$140	15: 0-15%	7	43
(Cuyak, Susan & Zdenko)			2 br: 7, \$750 to \$170 and 2, \$750 to \$340	2: 16-30%		South Shore
/ 000-20 3. Collax			TERMOS TATAL HAVE A SECURE TO THE SECURE TO	***************************************		, , , , , , , , , , , , , , , , , , ,

	( ) ) ) ) i i i i i	>				
Organization Address of Project	Amount of Annual Subsidy	Total Nu	Total Number of Units Receiving Assistance and Breakdown of Subsidized Rents	Income Level Served	Ward	Community Area
Saez, Angela 7838 S. Colfax	\$ 29100	5 unit(s)	3 br: 5, \$650-\$850 to \$165-\$345	1: 0-15%	7	43 South Shore
Shapiro, Donald (as Receiver) 7733 S. South Shore Dr	\$ 11642	2 unit(s)	1 br: 2, \$625 to \$140	Į.	2	43 South Shore
South University LLC c/o Anchor Realty 7131-45 S. Yates	\$ 71760	8 unit(s)	2 br: 6, \$900 to \$170-340 3 br: 2, \$1000 to \$200-390	8: 0-15%	7	43 South Shore
VCP7546 Saginaw LLC 7546-48 S. Saginaw	\$ 6430	1 unit(s)	1 br: 1, \$675 to \$140	1: 0-15%	7	43 South Shore
Windham, Ocie & Stephanie 7200-10 S. Shore Dr	\$ 20280	3 unit(s)	Studios: 1, \$600 to \$130 1 br: 2, \$750 to \$140-285	3: 0-15%	7	43 South Shore
Windy City Real Estate (Michael Perkovic) 7849-53 S. Coles	\$ 42000	7 unit(s)	Studios: 7, \$500 to \$0	7: 0-15%	7	43 South Shore
WJ Management (Essex-King Apts. LLC) 5300-10 S King Dr / 363-69 E. 53rd / 5248 S. King / 370 E. 53rd	\$ 43320	8 unit(s)	2 br: 1, \$750 to \$180 and 2, \$750 to \$450-\$415 3 br: 2, \$950 to \$425-\$345 and 2, \$950 to \$550-\$525 4 br: 1, \$1,100 to \$650	1: 0-15% 7: 16-30%	7	43 South Shore
WJ Management (Kingston Apartments LLC) 7436-46 S. Kingston / 2475 E. 74th Pl	\$ 59700	8 unit(s)	2 br: 2, \$780 to \$170-\$340 3 br: 2, \$950-\$975 to \$390-\$350 and 4, \$980 to \$200 to \$390	1: 0-15% 7: 16-30%	7	43 South Shore
Yurban Group LLC 8041-45 S. Manistee	\$ 38880	3 unit(s)	4 br: 3, \$1300 to \$220	3: 0-15%	7	46 South Chicago
<b>7800-04 S Euclid LLC</b> 7800-04 S Euclid / 1917 E 78th	\$ 26280	3 unit(s)	2 br: 3, \$900 to \$170	3: 0-15%	ω	43 South Shore
<b>7816 Cornell LLC</b> <b>7816-28 S. Cornell</b>	\$ 11280	2 unit(s)	2 br: 2, \$725 to \$170-340	1: 0-15% 1: 16-30%	8	43 South Shore

CHICAGO LOW-INCOME HOUSING TRUST FUND RENTAL SUBSIDY PROGRAM AS OF SEPTEMBER 30, 2010

Amount	Amount						
Organization Address of Project	of Annual Subsidy	Total N	imber of Ur Breakdown	Total Number of Units Receiving Assistance and Breakdown of Subsidized Rents	Income Level Served	Ward	Community Area
BN Realty Enterprises LLC 7807-09 S. Cornell	\$ 20160	2 unit(s)	2 br: 2, \$	2, \$1,200 to \$395-\$325	2. 16-30%	00	43 620.45 Chock
Dimensions Management (Community Investment Corp) 8049 S. Maryland	\$ 78540	10 unit(s)	1 br. 3, \$7 2 br. 7, \$8	3, \$735 to \$140 7, \$850 to \$170		ω	Chatham
East Lake Mgt, as receiver (Constance Chicago LLC) 7851 S. Constance	\$ 16080	4 unit(s)	Studios: 4,	4, \$495 to \$130-265	4: 0-15%	∞	43 South Chicago
Hinton, Jesse 7541 S. Ellis	\$ 6720	1 unit(s)	1 br: 1, \$7	1, \$700 to \$140	1: 0-15%	∞	69 Greater Grand
Hinton, Jesse 1157 E 82nd	\$ 9360	1 unit(s)	2 br. 1, \$9	1, \$950 to \$170	1: 0-15%	8	57 Avalon Park
Hutchinson, Joel 8029 S. Dobson	\$ 21744	3 unit(s)	1 br: 3, \$7	3, \$744 to \$140-285	3: 0-15%	8	Chatham
Love, Ronald 8112 S. Bennett Ave.	\$ 8640	1 unit(s)	4 br: 1, \$1	1, \$1,200 to \$480	1. 16-30%	∞	46 South Chicaso
MLC Properties (Ingleside Investment Group) 8101-25 S. Ingleside	\$ 117120	22 unit(s)	Studios: 4, 1 br: 18, \$	: 4, \$500 to \$130 18, \$600 to \$140	22: 0-15%	ω	Chatham
Peel, Armel 851 E. 87th Place	\$ 8760	1 unit(s)	2 br: 1, \$9	1, \$900 to \$170	1: 0-15%	80	Chatham
Perri, Jackie 9247 S. Stoney Island	\$ 8160	1 unit(s)	2 br: 1, \$8	1, \$850 to \$170	1: 0-15%	œ	Callimet Heights
Alliant Southside LLC c/o Kass Management 8222-32 S. Ingleside	\$ 48960	8 unit(s)	1 br: 8, \$6	8, \$650 to \$140	8: 0-15%	ω	44 Chatham
Barnes Real Estate 10657 S. Champlain	\$ 10320	1 unit(s)	2 br. 1, \$1	1, \$1000 to \$170	1: 0-15%	6	50 Pullman

CHICAGO LOW-INCOME HOUSING TRUST FUND RENTAL SUBSIDY PROGRAM AS OF SEPTEMBER 30, 2010

Organization         of Subsign         Total Number of Unities         Total Number of Unities         Total Number of Unities         Total Number of Unities         Address of Project           Barnes Real Estate         \$ 8040         1 unities         2 br: 1, \$1,650 to \$330           Brown, Allen         \$ 11460         1 unities         2 br: 1, \$1,650 to \$330           Brown, Allen         \$ 11160         2 unities         1 br: 2, \$750 to \$330           Dunkle, Raymond Barry         \$ 8280         1 unities         2 br: 1, \$825 to \$135           List S. Front         Contill, Jerone         \$ 8760         1 unities         2 br: 1, \$825 to \$135           Hicks, Charles         \$ 13788         2 unities         2 br: 2, \$782 to \$170-245           Hicks, Charles         \$ 13788         2 unities         1 br: 2, \$782 to \$170-245           Hicks, Charles         \$ 11300         1 br: 1, \$650 to \$140           1 1358 S. Forest         \$ 10800         1 unities         2 br: 2, \$782 to \$170-245           Hinton, Jesse         \$ 11409-11 S. \$1. Lowrence         \$ 10800         1 unities         3 br: 1, \$1,00 to \$200           Hinton, Jesse         \$ 11409-11 S. \$1. Lowrence         \$ 21960         1 unities         3 br: 1, \$1450 to \$240           Hussain, Mubeen         \$ 14520         1 unities </th <th>Amount</th> <th>int</th> <th></th> <th></th> <th></th> <th></th> <th></th> <th></th> <th></th>	Amount	int							
Subsidy         \$ 8040         1 unit(s)           a         \$ 14640         1 unit(s)           Barry         \$ 11160         2 unit(s)           Barry         \$ 8280         1 unit(s)           blain         \$ 8760         1 unit(s)           \$ 13788         2 unit(s)           \$ 13780         1 unit(s)           sh         \$ 21960         3 unit(s)           sh         \$ 14520         1 unit(s)           str/         \$ 10200         1 unit(s)           sy         \$ 8880         1 unit(s)           trate         \$ 8880         1 unit(s)			Total Nur	mber of	Units Receiving Assistance and	Income Level		Ward	Community
\$ 8040   1 unit(s)   2 br:  \$ 14640   1 unit(s)   2 br:  Barry \$ 8280   1 unit(s)   2 br:  \$ 13788   2 unit(s)   2 br:  \$ 13788   2 unit(s)   2 br:  \$ 13788   2 unit(s)   2 br:  \$ 10800   1 unit(s)   3 br:  Lawrence \$ 21960   3 unit(s)   1 br:  sh \$ 14520   1 unit(s)   2 br:  sh \$ 14520   1 unit(s)   2 br:  and \$ 12960   1 unit(s)   4 br:  by tate \$ 8880   1 unit(s)   4 br:  hilled		- <del> </del>		reakdo	wn of Subsidized Kents	Served			Ared
\$ 14640   1 unit(s)   6 br.  Barry \$ 8280   1 unit(s)   2 br.  \$ 13788   2 unit(s)   2 br.  \$ 13788   2 unit(s)   2 br.  \$ 13788   2 unit(s)   2 br.  \$ 10800   1 unit(s)   3 br.  \$ 10800   1 unit(s)   3 br.  \$ 12960   1 unit(s)   2 br.  \$ 12960   1 unit(s)   3 br.  \$ 12960   1 unit(s)   4 br.		040	unit(s)	1	\$1000 to \$330	1: 0-15%	2%	6	90
\$ 14640   1 unit(s)   6 br.  Barry \$ \$11160   2 unit(s)   1 br.  Barry \$ \$8280   1 unit(s)   2 br.  \$ \$13788   2 unit(s)   2 br.  \$ \$13788   2 unit(s)   2 br.  \$ \$13788   2 unit(s)   2 br.  \$ \$10800   1 unit(s)   3 br.  Ish \$ \$5220   1 unit(s)   2 br.  Ish \$ \$5220   1 unit(s)   2 br.  Ish \$ \$12960   1 unit(s)   2 br.  And \$ \$12960   1 unit(s)   3 br.  ey \$ \$10200   1 unit(s)   3 br.  ey \$ \$18880   1 unit(s)   4 br.  state	. Corliss				es photographic and the confidence of the confid				Pullman
Barry \$ 11160 2 unit(s) 1 br:  Barry \$ 8280 1 unit(s) 2 br:  \$ 13788 2 unit(s) 2 br:  \$ 13788 2 unit(s) 2 br:  \$ 13788 2 unit(s) 1 br:  pplain \$ 10800 1 unit(s) 3 br:  and \$ 5220 1 unit(s) 2 br:  \$ 14520 1 unit(s) 2 br:  and \$ 12960 1 unit(s) 2 br:  \$ 14520 1 unit(s) 3 br:  ey \$ 10200 1 unit(s) 3 br:  ey \$ state \$ \$ 8880 1 unit(s) 4 br:  state		640 1	unit(s)			]: 16-3	16-30%	6	53
Barry         \$ 11160         2 unit(s)         1 br.           Barry         \$ 8280         1 unit(s)         2 br.           t         \$ 8760         1 unit(s)         2 br.           t         \$ 13788         2 unit(s)         2 br.           t         \$ 13788         2 unit(s)         2 br.           s 10800         1 unit(s)         3 br.           sh         \$ 14520         1 unit(s)         5 br.           ey         \$ 10200         1 unit(s)         3 br.           ey         \$ 8880         1 unit(s)         4 br.           state         \$ 8880         1 unit(s)         4 br.	8# <sub>*</sub>								West Pullman
Barry         \$ 8280         1 unit(s)         2 br:           t         \$ 8760         1 unit(s)         2 br:           t         \$ 13788         2 unit(s)         2 br:           plain         \$ 10800         1 unit(s)         1 br:           net         \$ 21960         3 unit(s)         1 br:           sh         \$ 14520         1 unit(s)         5 br:           ard         \$ 12960         1 unit(s)         4 br:           ey         \$ 10200         1 unit(s)         4 br:           ey         \$ 8880         1 unit(s)         4 br:			unit(s)		\$750 to \$285			6	49
Barry         \$ 8280         1 unit(s)         2 br:           t         \$ 13788         2 unit(s)         2 br:           t         \$ 13788         2 unit(s)         2 br:           t         \$ 10800         1 unit(s)         3 br:           net         \$ 21960         3 unit(s)         1 br:           tsh         \$ 14520         1 unit(s)         5 br:           ard         \$ 12960         1 unit(s)         4 br:           ey         \$ 10200         1 unit(s)         4 br:           ey         state         \$ 8880         1 unit(s)         4 br:	. Indiana			:		2: 16-3	16-30%		Roseland
\$ 8760   1 unit(s)   2 br.  \$ 13788   2 unit(s)   2 br.    \$ 10800   1 unit(s)   1 br.    \$ 10800   1 unit(s)   1 br.    \$ 10800   1 unit(s)   1 br.    \$ 10800   1 unit(s)   2 br.    \$ 1080   1 unit(s)   2 br.    \$ 10800   1 unit(s)   3 br.    \$ 10800   1 unit(s)   4 br.					\$825 to \$135	1: 0-15%	2%	6	53
\$ 8760   1 unit(s)   2 br: t	. Front								West Pullman
\$ 13788 2 unit(s) 2 br: 2, \$782 to plain  \$ 10800 1 unit(s) 3 br: 1, \$1,100 to plain  Lawrence \$ 21960 3 unit(s) 1 br: 3, \$750 to net  \$ 14520 1 unit(s) 2 br: 1, \$1450 to plain  \$ 12960 1 unit(s) 5 br: 1, \$1450 to plain  \$ 10200 1 unit(s) 3 br: 1, \$1,300 to plain  \$ 10200 1 unit(s) 3 br: 1, \$1,300 to plain  \$ 10200 1 unit(s) 3 br: 1, \$1,300 to plain  \$ 10200 1 unit(s) 4 br: 1, \$1,173 to plain  \$ 5 8880 1 unit(s) 4 br: 1, \$					\$900 to \$170-340	1: 0-15%	2%	6	49
\$ 13788 2 unit(s) 2 br: 2, \$782 to plain \$ 10800 1 unit(s) 3 br: 1, \$1,100 to plain \$ 10800 1 unit(s) 3 br: 1, \$1,100 to plain  \$ 21960 3 unit(s) 1 br: 3, \$750 to possible  \$ 14520 1 unit(s) 2 br: 1, \$1,500 to possible  \$ 12960 1 unit(s) 5 br: 1, \$1,300 to possible  \$ 10200 1 unit(s) 3 br: 1, \$1,500 to possible  \$ 18880 1 unit(s) 4 br: 1, \$1,173 to possible  \$ 4 br: 1,	E 95th								Roseland
\$ 6120   1 unit(s)   1 br. plain \$ 10800   1 unit(s)   3 br. Lawrence \$ 21960   3 unit(s)   1 br.  sh  ard \$ 14520   1 unit(s)   2 br.  sh  b \$ 12960   1 unit(s)   4 br.  ey  state \$ 8880   1 unit(s)   4 br.  ey  state \$ \$8880   1 unit(s)   4 br.  ey  state					\$782 to	2: 0-15%	2%	6	49
stolation       \$ 6120       1 unit(s)       1 br:         Lawrence       \$ 21960       3 unit(s)       3 br:         net       \$ 21960       3 unit(s)       1 br:         1sh       \$ 5220       1 unit(s)       2 br:         1sh       \$ 14520       1 unit(s)       2 br:         ard       \$ 12960       1 unit(s)       4 br:         ey       \$ 10200       1 unit(s)       3 br:         ey       \$ 8880       1 unit(s)       4 br:	. Forest					×			Roseland
telain \$ 10800   1 unit(s)   3 br.  Lawrence \$ 21960   3 unit(s)   1 br.  net \$ 5220   1 unit(s)   2 br.  sh \$ 14520   1 unit(s)   5 br.  h \$t / \$ 112960   1 unit(s)   4 br.  ey \$ 10200   1 unit(s)   3 br.  ey \$ state \$ \$880   1 unit(s)   4 br.  state					\$650 to	1: 0-15%	2%	6	50
Lawrence       \$ 10800       1 unit(s)       3 br:         net       \$ 21960       3 unit(s)       1 br:         ssh       \$ 5220       1 unit(s)       2 br:         ard       \$ 14520       1 unit(s)       5 br:         h St /       \$ 12960       1 unit(s)       4 br:         ey       \$ 10200       1 unit(s)       3 br:         ey       \$ 8880       1 unit(s)       4 br:	. Champlain	*****							Pullman
Lawrence       \$ 21960       3 unit(s)       1 br.         net       \$ 5220       1 unit(s)       2 br.         Ish       \$ 14520       1 unit(s)       5 br.         ard       \$ 12960       1 unit(s)       4 br.         ey       \$ 10200       1 unit(s)       3 br.         ey       \$ 8880       1 unit(s)       4 br.					\$1,100 to \$200	1: 0-15%	2%	6	50
strate       \$ 21960       3 unit(s)       1 br:         ssh       \$ 5220       1 unit(s)       2 br:         srd       \$ 14520       1 unit(s)       5 br:         h St /       \$ 12960       1 unit(s)       4 br:         ey       \$ 10200       1 unit(s)       3 br:         ey       \$ 8880       1 unit(s)       4 br:	1 S. St. Lawrence								Pullman
net       \$ 5220       1 unit(s)       2 br:         ssh       \$ 14520       1 unit(s)       5 br:         ard       \$ 12960       1 unit(s)       4 br:         h St /       4 br:         diana       \$ 10200       1 unit(s)       3 br:         ey       \$ 8880       1 unit(s)       4 br:			unit(s)			3: 0-15%	2%	6	49
ssh       \$ 5220       1 unit(s)       2 br:         ard       \$ 14520       1 unit(s)       5 br:         h St /       \$ 12960       1 unit(s)       4 br:         ey       \$ 10200       1 unit(s)       3 br:         ey       \$ 8880       1 unit(s)       4 br:	. Calumet								Roseland
bash \$ 14520   1 unit(s) 5 br:  ward \$ 12960   1 unit(s) 4 br: Indiana \$ 10200   1 unit(s) 3 br: Indiana \$ 8880   1 unit(s) 4 br: Indiana   \$ 10200   1 unit(s)   3 br: Indiana   \$ 10200   1 unit(s)   3 br: Indiana   \$ 10200   1 unit(s)   4 br: Indiana   \$ 1020	11			br:	\$575 to	1: 0-15%	2%	6	49
ward       \$ 14520       1 unit(s)       5 br:         3th St /       \$ 12960       1 unit(s)       4 br:         Indiana       \$ 10200       1 unit(s)       3 br:         Igley       \$ 8880       1 unit(s)       4 br:         restyille       \$ 8880       1 unit(s)       4 br:	. Wabash								Roseland
\$ 12960 1 unit(s) 4 br: \$ 10200 1 unit(s) 3 br: \$ 8880 1 unit(s) 4 br:				br:		1: 0-15%	2%	6	34
\$ 12960 1 unit(s) 4 br. \$ 10200 1 unit(s) 3 br. \$ 8880 1 unit(s) 4 br.	3¢th								Riverdale
\$ 10200 1 unit(s) 3 br: \$ 8880 1 unit(s) 4 br:					\$1,300 to \$220	1: 0-15%	5%	6	49
\$ 10200 1 unit(s) 3 br: \$ 8880 1 unit(s) 4 br:	E. 113th St /		•			**********			Roseland
\$ 10200 1 unit(s) 3 br: \$ 8880 1 unit(s) 4 br:	6 S. Indiana				to a particular description of the second se				
\$ 8880 1 unit(s) 4 br:		1200	unit(s)		\$1050 to \$200	1: 0-15%	2%	6	50
\$ 8880 1 unit(s) 4 br:	. Langley			***************************************	түй каналаган жана така араш тара түйүнүй өз кезерелектелдектеринектеринектеринектеринектеринектеринектеринекте				Pullman
13150 S. Forrastville		3880 1	unit(s)		. \$1,173 to \$433	1: 16-	16-30%	6	54
	. Forrestville	***************************************							Riverdale

CHICAGO LOW-INCOME HOUSING TRUST FUND RENTAL SUBSIDY PROGRAM AS OF SEPTEMBER 30, 2010

Organization of Amount of Address of Project Annual Subsidy		Total Ne	Total Number of Units Receiving Assistance and Breakdown of Subsidized Rents	Income Level Served	Ward	Community Area
Washington, Major 10949-51 S. Vernon	\$ 4800	1 unit(s)	1 br: 1, \$600 to \$200	1: 16-30%	6	49 Roseland
Williams, Lorraine 414 W. 100th Place	\$ 6360	1 unit(s)	2 br: 1, \$700 to \$170	1: 0-15%	6	Washington
Windy City Real Estate (LSK Stewart II LLC) 347 E. 107th Street	\$ 6000	1 unif(s)	Studios: 1, \$500 to \$0	1: 0-15%	6	Roseland
Boardman, William & Christine 8707 S. Escanaba	\$ 9360	3 unit(s)	2 br: 2, \$545 to \$285 3 br: 1, \$700 to \$440	3: 16-30%	10	46 South Chicago
Casa Kirk, Inc. c/o Claretian Association 3248 E. 92nd St.	\$ 30240	7 unit(s)	3 br: 7, \$850 to \$490	ŀ	01	46 South Chicago
East Lake Management / South East Little Village Ltd. Part. U.N.O. 2837 E 90th / 2849 E 90th / 3006 E. 92nd / 9001 S. Muskegon	\$ 18360	6 unit(s)	2 br: 4, \$410 to \$165-185 3 br: 2, \$450 to \$190	6: 0-15%	10	46 South Chicago
Ojeda, Lisa 8718 S. Commercial	\$ 11760	1 onit(s)	4 br: 1, \$1200 to \$220	1: 0-15%	10	South Chicago
Perkins, Kathy 8346 S. Muskegon	\$ 7140	1 unit(s)	2 br: 1, \$800 to \$205	1: 0-15%	10	46 South Chicago
Rehab South Chicago c/o Claretians Associates 3251 E. 91st St.	\$ 6158	2 unit(s)	3 br: 1, \$541 to \$446 4 br: 1, \$675 to \$256	2: 16-30%	01	46 South Chicago
Southeast Chicago Dev. Comm. (9001 Commercial Building) 9001 S. Commercial	\$ 17640	3 unit(s)	2 br: 1, \$695 to \$175 and 2, \$725-735 to \$185-325	2: 0-15% 1: 16-30%	10	46 South Chicago

RELATING CORSIDE FOODWANDS OF SETTIMBEN SO,	- 8	0107					
Organization Address of Project	Amount of Annual Subsidy	Total Nu	imber of Bretikdo	Total Number of Units Receiving Assistance and Breakdown of Subsidized Remts	Income Level Served	Word	Community Area
Southeast Chicago Dev Comm (8954-56 Commercial Ave Bldg LP) 8954-56 S. Commercial	\$ 18540	4 unit(s)	3 br: 1, 4 br: 3,	1, \$685 to \$335 3, \$750-\$745 to \$420-\$295	4: 0-15%	10	46 South Chicago
illa Guadalupe Senior Services, Inc. c/o Claretian Associates 3201 E. 91st St.	\$ 146460	37 unif(s)	1 br: 3, 2 br: 3,	34, \$660-\$490 to \$545-144 3, \$832 to \$461-280	6: 0-15% 31: 16- 30%	0	46 South Chicago
Barnes Real Estate 2310 S. Sacramento	\$ 6120	1 unit(s)	1 br: 1	1, \$685 to \$175	1: 0-15%	12	30 South Lawndale
Goss, Edward 2505 W. 69th St.	\$ 5880	1 unit(s)	3 br. 1	1, \$850 to \$360	1: 16-30%	13	65 West Lawn
<b>2423 W. Marquette LLC</b> 2423-25 W. Marquette / 6701-09 S. Artesian	\$ 29160	4 unit(s)	1 br. 2 2 br. 2	2, \$725 to \$140-285 2, \$800 to \$170-340	4: 0-15%	15	66 Chicago Lawn
2837 W. 64th LLC 2837-34 W. 64th St.	\$ 21960	3 unit(s)	1 br: 3	3, \$750 to \$140-285	3: 0-15%	15	66 Chicago Lawn
Barnes Real Estate 1715 W. 58th	\$ 7320	1 unit(s)	2 br: 1	1, \$800 to \$190	1: 0-15%	15	67 West Englewood
Brooks III, Samuel 6421 S. Artesian	\$ 8760	1 unit(s)	2 br: 1	1, \$900 to \$340	1: 0.15%	15	66 Chicago Lawn
Chicago Metro Hsg. Dev Corp 6315-19 S. California	\$ 20940	4 unit(s)	Studios: 1 br: 1 2 br: 1	2, \$650 to \$265 , \$750 to \$285 , \$850 to \$340	4: 16-30%	15	68 Chicago Lawn
Churchview Manor Apartments c/o Greater Southwest Dev. Corp. 2626 W. 63rd St.	\$ 60852	20 unit(s)	1 br: 1 2 br: 1	19, \$582 to \$322 1, \$721 to \$388	20: 16-30%	15	66 Chicago Lawn
<b>Earle, Penny</b> 6824 S. Wood / 6759 S Wood	\$ 13020	3 unit(s)	3 br: 2 4 br: 1	2, \$770 to \$325-\$580 1, \$850 to \$400	1: 0-15% 2: 16-30%	15	67 West Englewood

CHICAGO LOW-INCOME HOUSING TRUST FUND RENTAL SUBSIDY PROGRAM AS OF SEPTEMBER 30, 2010

Organization Address of Project	Amount of Annual	Total Nu	umber o Breakd	Total Number of Units Receiving Assistance and Breakdown of Subsidized Rents	Income Level Served	Ward	Community
	kolegne						
Interfaith Hsg Development Corp /	\$ 68160	8 unit(s)	3 br: 8	8, \$980 to \$200-480	5: 0-15%	15	19
West Englewood Ltd Partnership (Clara's Village)			***************************************		3: 16-30%		West Englewood
6355 S. Wood / 1637 W 59th / 1901 W 59th / 1941 W 59th						***************************************	
Jackson, Keith & Tanya	\$ 8280	1 unit(s)	4 br:	1, \$1,050 to \$360	1. 16-30%	15	99
5841 S. Calumet		•				?	Chicago Lawn
Josephs, Edward	\$ 11400	1 unit(s)	3 br:	1, \$1150 to \$200	1: 0-15%	15	99
6735 S. Claremont					······		Chicago Lawn
Kirsche, Dan	\$ 9600	1 unif(s)	3 br. 1	1, \$1,230 to \$830		15	29
5925 S. Marshfield					1: 16-30%		West Englewood
Pehar, Antoinette	\$ 61200	10 unit(s)	1 br: 1	10, \$650 to \$140	10: 0-15%	15	99
c/o ZAP Management, Inc							Chicago Lawn
6346-54 S. Fairfield						· • • • • • • • • • • • • • • • • • • •	
Ratliff, Stanley	\$ 10056	1 unif(s)	3 br:	1, \$1038 to \$200	1: 0-15%	15	99
6228 S. Rockwell							Chicago Lawn
Scott III, Milton M.	\$ 11400	1 unit(s)	3 br: 1	1, \$1,150 to \$200	1: 0-15%	15	99
6435 S. Artesian							Chicago Lawn
Allen, Gloria	\$ 8520	1 unit(s)	4 br: ]	1, \$1100 to \$390		16	99
6333 S. Carpenter					1: 16-30%		Englewood
Arlandiz, Elizabeth & Sergio	\$ 5400	1 unit(s)	2 br. ]	1, \$750 to \$300		16	63
5550 S. Mozart					1: 16-30%		Gage Park
Barnes Real Estate	\$ 8220	1 unit(s)	3 br:	1, \$850 to \$165	1: 0-15%	16	67
5529 S. Ada					· · · ·		West Englewood
Barnes Real Estate	\$ 7020	1 unit(s)	2 br: 1	1, \$725 to \$140	1: 0-15%	16	19
5226 S. May							New City
Barnes Real Estate	\$ 6480	1 unit(s)	2 br: 1	1, \$800 to \$260	1: 0-15%	16	63
2214 W. 51st		periodici delebrati un descri					Gage Park

CHICAGO LOW-INCOME HOUSING TRUST FUND RENTAL SUBSIDY PROGRAM AS OF SEPTEMBER 30, 2010

Separation of Annual Subsidized Rents         Total Number of Units Breakdown of Subsidized Rents         1: 1, 51, 100 to \$3560         1: 5800 to \$190         1: 5720         1	NEIGHT COUNTY AND	2333	0107					
## \$ 8880   1 unit(s)   5 br. 1, \$1,100 to \$360   1:  ## \$ 7320   1 unit(s)   2 br. 1, \$800 to \$190   1:  ## ## ## ## ## ## ## ## ## ## ## ## ##	Organization Address of Project	of Annual Subsidy	Total M	ımber o Breakd	f Units Receiving Assistance and own of Subsidized Rents	Level Served	Ward	Community Area
\$7320   1 unit(s)   2 br: 1, \$800 to \$190   1:	arnes Real Estate 5735 S Flizabeth	\$ 8880	1 unit(s)	br:	1, \$1,100 to \$360	1: 0-15%	16	67 Wast Fridayood
\$17400   2 unit(s)   1 br: 1, \$800 to \$130   2.5	Barnes Real Estate	\$ 7320		1	1, \$800 to \$190	1: 0-15%	16	68 68
Sisceodies \$ 8520   1 unit(s)   3 br: 1, \$1125 to \$200   1:  Sisceodies \$ 89520   1 unit(s)   3 br: 1, \$1100 to \$390   1:  Sisceodies \$ 9720   1 unit(s)   3 br: 1, \$1200 to \$390   1:  A Blvd. \$ 11220   2 unit(s)   1 br: 1, \$550 to \$125   2:  Therefore \$ 5880   1 unit(s)   4 br: 1, \$1000 to \$375   1:  S 6300   1 unit(s)   3 br: 1, \$850 to \$350   1:  S 8424   1 unit(s)   3 br: 1, \$750 to \$325   1:  S 5100   1 unit(s)   3 br: 1, \$750 to \$325   1:  S 5300   1 unit(s)   3 br: 1, \$1025 to \$200   1:  S 5100   1 unit(s)   3 br: 1, \$1025 to \$200   1:  S 5320   1 unit(s)   3 br: 1, \$1025 to \$300   1:  S 5320   1 unit(s)   3 br: 1, \$1025 to \$330   1:  S 5320   1 unit(s)   3 br: 1, \$1000 to \$330   1:	Barnes Real Estate	\$ 17400	2 unit(s)	1 br.	1, \$800 to \$130	2: 0-15%	16	68 68 68
\$ 9720   1 unit(s)   3 br: 1,\$1100 to \$390   1:  \$ 11220   2 unit(s)   3 br: 1,\$1200 to \$390   1:  \$ 11220   2 unit(s)   1 br: 1,\$550 to \$125   2:  2 br: 1,\$650 to \$140   1:  \$ 7500   1 unit(s)   4 br: 1,\$1000 to \$375   1:  \$ 5880   1 unit(s)   3 br: 1,\$850 to \$360   1:  \$ \$ 6300   1 unit(s)   3 br: 1,\$887 to \$185   1:  \$ \$ 5100   1 unit(s)   3 br: 1,\$750 to \$325   1:  \$ \$ 5100   1 unit(s)   3 br: 1,\$1025 to \$200   1:  \$ \$ 7320   1 unit(s)   3 br: 1,\$1000 to \$390   1:	Barnes Real Estate 5346 S. Carpenter	\$ 11100	1		1, \$1125 to \$200	1: 0-15%	16	61 New City
\$ 9720    1 unit(s)   3 br.   1, \$1200 to \$390   1:   \$ 11220    2 unit(s)   1 br.   1, \$550 to \$125   2:   \$ 7500    1 unit(s)   4 br.   1, \$1000 to \$375   1:   \$ 5880    1 unit(s)   3 br.   1, \$850 to \$360   1:   \$ \$ 6300    1 unit(s)   3 br.   1, \$887 to \$185   1:   \$ \$ \$ \$ \$ \$ \$ \$ \$ \$ \$ \$ \$ \$ \$ \$ \$ \$ \$	Carter, Charles & Sisceodies 5430 S. Loomis	\$ 8520	1 unit(s)		1, \$1100 to \$390	1: 16-30%	16	61 New City
seld Blvd. \$ 11220 2 unit(s) 1 br: 1,\$550 to \$125	Carter, Charles & Sisceodies 6201 S. Justine	\$ 9720	1 unit(s)	ì	1, \$1200 to \$390	1	16	61 New City
anter       \$ 7500       1 unit(s)       4 br:       1, \$1000 to \$375       1:         vell       \$ 5880       1 unit(s)       3 br:       1, \$850 to \$360       1:         amon       \$ 6300       1 unit(s)       3 br:       1, \$900 to \$375       1:         a       \$ 8424       1 unit(s)       4 br:       1, \$887 to \$185       1:         p       \$ 5100       1 unit(s)       3 br:       1, \$750 to \$325       1:         p       \$ 9900       1 unit(s)       3 br:       1, \$1025 to \$200       1:         Gm       \$ 7320       1 unit(s)       3 br:       1, \$1000 to \$390       1:	Davis, Dianna 1107 W. Garfield Blvd.	\$ 11220		1 br: 2 br:	1, \$550 to \$125 1, \$650 to \$140	2: 0-15%	16	68 New City
vell       \$ 5880       1 unit(s)       3 br:       1,\$850 to \$360       1:         amon       \$ 6300       1 unit(s)       3 br:       1,\$900 to \$375       1:         a       \$ 8424       1 unit(s)       4 br:       1,\$887 to \$185       1:         p       \$ 5100       1 unit(s)       3 br:       1,\$750 to \$325       1:         p       \$ 9900       1 unit(s)       3 br:       1,\$1025 to \$200       1:         Kfm       \$ 7320       1 unit(s)       3 br:       1,\$1000 to \$390       1:	Elzy, Curtis 5337 S. Carpenter	\$ 7500	1 unit(s)	4 br:	1, \$1000 to \$375	1: 16-30%	16	61 New City
standon       \$ 6300       1 unit(s)       3 br:       1, \$900 to \$375       1:         s       \$ 8424       1 unit(s)       4 br:       1, \$887 to \$185       1:         p       \$ 5100       1 unit(s)       3 br:       1, \$750 to \$325       1:         pp       \$ 9900       1 unit(s)       3 br:       1, \$1025 to \$200       1:         Kim       \$ 7320       1 unit(s)       3 br:       1, \$1000 to \$390       1:	Goss, Edward 5925 S. Rockwell	\$ 5880	1 unit(s)		1, \$850 to \$360	1: 16-30%	16	66 Chicago Lawn
\$ 8424   1 unit(s)   4 br. 1, \$887 to \$185   1: b \$ 5100   1 unit(s)   3 br. 1, \$750 to \$325   1: p \$ 9900   1 unit(s)   3 br. 1, \$1025 to \$200   1: Kim \$ 7320   1 unit(s)   3 br. 1, \$1000 to \$390   1: \$ 1.5   1.5	Miller, Jeanette 5539 S. Sangamon	\$ 6300		3 br:	1, \$900 to \$375	1: 16-30%	16	68 Englewood
\$ 5100 1 unit(s) 3 br: 1, \$750 to \$325 1: 1; \$ 5100 1 unit(s) 3 br: 1, \$1025 to \$200 1:	Oates, Beutonna 1411 W. 55th	\$ 8424	1 unit(s)	4 br:	\$887 to	1: 0-15%	16	67 West Englewood
9p	Oates, Beutonna 5658 S. Bishop	\$ 5100	1 unit(s)	3 br:	1, \$750 to \$325	1: 16-30%	16	67 West Englewood
\$ 7320 1 unit(s) 3 br: 1, \$1000 to \$390 1:	Sardin, Darlene 6241 S. Throop	\$ 9900	i	3 br:	1, \$1025 to \$200	1: 0-15%	16	67 West Englewood
1414 W. Carriela	Smith-Waldrip, Kim 1414 W. Garfield	\$ 7320	1 unit(s)	3 br:	1, \$1000 to \$390	1: 16-30%	16	61 New City

CHICAGO LOW-INCOME HOUSING TRUST FUND RENTAL SUBSIDY PROGRAM AS OF SEPTEMBER 30, 2010

AMOUNT CORRESPONDED OF THE PROPERTY OF THE PRO	Amount J.	0				
Organization Address of Project	of Annual Subsidy	Total N	otal Number of Units Receiving Assistance and Breakdown of Subsidized Rents	Income Level Served	Ward	Community Area
mer Ting	\$ 12000	1 . mitter	2 2 1 \$1200 - \$200			
4132 C Bisham	0004	(5) (11)	0.07, 4.1200.10 4.200	%CI-O :I	<u>•</u>	/9
o 133 3. Distrop						West Englewood
Ulmer, Tina	\$ 10320	1 unit(s)	4 br: 1, \$1,300 to \$440	<del></del>	16	61
5400 S. Loomis				1: 16-30%		New City
Barnes Real Estate	\$ 8520	1 unit(s)	3 br: 1, \$875 to \$165	1: 0-15%	17	89
6733 S. Morgan						Englewood
Barnes Real Estate	\$ 14256	1 unit(s)	6 br: 1, \$1398 to \$210	1: 0-15%	17	69
7230 S. Yale						Greater Grand
The second secon		***************************************	The second secon			Crossing
Barnes Real Estate	\$ 11760	1 unit(s)	4 br: 1, \$1,200 to \$220	1: 0-15%	17	79
6239 S. Ashland						West Englewood
Catholic Charities Hsg Dev Corp.	\$ 67560	10 unit(s)	Studios: 10, \$693 to \$130	10: 0-15%	17	71
(St. Leo's Residence LP)						Auburn Gresham
7750 S. Emerald				**************************************		
Cooper, Crystal	\$ 10800	1 unit(s)	3 br: 1, \$1,100 to \$200	1: 0-15%	17	71
7620 S. Peoria						Auburn Gresham
Eggleston Prop, LLC	\$ 21000	5 unit(s)	3 br. 4, \$850 to \$500-\$490 and		17	69
443 W. 75th /			1, \$865 to \$515	5: 16-30%		Greater Grand
7502-06 S Eggleston						Crossing
Galloway, Michael	0986\$	1 unit(s)	2 br: 1, \$950 to \$170	1: 0-15%	17	89
7013 S. Morgan						Englewood
Gibson, Diana	\$ 10800	1 unit(s)	3 br: 1, \$1100 to \$200	1: 0-15%	17	71
7728 S. Bishop						Auburn
Harris, Brian	\$ 15480	2 unit(s)	3 br: 2, \$950 to \$250-\$360	1: 0-15%	17	71
7830 S. Sangamon				1: 16-30%		Auburn Gresham
Jackson, Cynthia	\$ 5220	1 unit(s)	3 br: 1, \$835 to \$400		17	44
7929 S. Harvard				1: 16-30%		Chatham

	Amount	Amount		Income		
Organization Address of Project	Annual Subsidy	Total	otal Number of Units Receiving Assistance and Breakdown of Subsidized Rents	Level Served	Ward	Community Area
Kass Management (Kass Management Services Inc / 2300 W St Paul LLC / CMRD Properties LLC) 1370-82 W. 79th / 7847-59 S. Loomis	\$ 23640	6 unit(s)	Studios: 3, \$525 to \$130-265 1 br: 3, \$610-625 to \$140-265	3: 0-15% 3: 16-30%		71 Auburn Gresham
Kennebrew, Darlene & James 1564 W Marquette / 6648-50 S. Justine	\$ 15720	2 unit(s)	2 br: 2, \$825 to \$170 - \$340	1: 0-15%	17	67 Englewood
Ogunfemi, Adewale 7237 S. Yales	\$ 6120	1 unit(s)	2 br: 1, \$900 to \$390	1: 16-30%	17	69 Greater Grand Crossina
Silas, Michelle 7800 S. Ada	\$ 11940	1 unit(s)	4 br: 1, \$1,625 to \$630	1: 16-30%	17	71 Auburn Gresham
Wilhite, Ylanda 6504 S. Bishop	\$ 7320	1 unit(s)	3 br: 1, \$1000 to \$390	1: 16-30%	17	67 West Englewood
Jackson, Willie 7718 S. Winchester	\$ 13560	1 unit(s)	4 br: 1, \$1350 to \$220	1: 0-15%	<u>&amp;</u>	71 Auburn Gresham
Page, Bobbie 8434 S. Paulina	\$ 5400	1 unit(s)	1 br: 1, \$575 to \$125	1: 0-15%	8	71 Auburn Gresham
Turner, Susie & Robert 8501 S. Kedzie	\$ 7320	1 unit(s)	1 br: 1, \$750 to \$140	1: 0-15%	<u>&amp;</u>	70 Ashburn
1622 California Venture LLC c/o Audit Management Inc. 1622 N. California	\$ 28440	6 unit(s)	SROs: 6, \$525 to \$130	6: 0-15%	20	68 Englewood
6109-19 S. Indiana LP c/o Gilead Property Management 6109-19 S. Indiana	\$ 15240	3 unit(s)	2 br: 2, \$650 to \$405-\$110 3 br: 1, \$750 to \$265	3: 0-15%	20	40 Washington Park

CHICAGO LOW-INCOME HOUSING TRUST FUND RENTAL SUBSIDY PROGRAM AS OF SEPTEMBER 30, 2010

TELLING COORDINATION OF CELL LINDEN CO.	- 50	0107					
Organization Address of Project	Amount of Annual Subsidy	Total N	rotal Number of Units Receiving Assistance and Breakdown of Subsidized Reats	sistance and ents	Income Level Served	Ward	Community Area
6140 S. Drexel LLC c/o Metroplex	\$ 11760	1 unit(s)	1 br: 1, \$980 to \$0		1: 0-15%	20	42 Woodlawn
6401 S. Drexel Barnes Real Estate	\$ 8880	1 unit(s)	2 br: 1, \$875 to \$135	and the second s	1. 0.15%	06	70
5161 S. Michigan							Washington Park
Barnes Real Estate 5612 S. Rhodes	\$ 10800	I unit(s)	3 br: 1, \$1,100 to \$200		1: 0-15%	20	40 Washington Park
Barnes Real Estate 6041 S. Indiana	\$ 8520	1 unit(s)	3 br: 1, \$1,100 to \$390		/000 7 1 . 1	20	40
Barnes Real Estate 929 W. 54th Place	\$ 8580	1 unit(s)	3 br: 1, \$980 to \$265	THE THE PARTY AND ADDRESS OF THE	1	20	vasnington Fark 61
Barnes Real Estate 5717-19 S. Prairie	\$ 39600	4 unit(s)		and	4: 0-15%	20	Washington Park
			4 br: 1, \$1250 to \$180				
Barnes Real Estate	\$ 85500	8 unit(s)	2 br: 4, \$800-875 to \$0		8: 0-15%	20	40
6062 S. Lafayette / 5161 S. Michigan / 4463 S. Shields / 5717 S. Prairie / 2310 S. Sacramento / 6340 S. Sangamon / 7248 S. Yale/223 N. Sacramento			3 br: 4, \$900-1050 to \$0				Washington Park
Dubiel, Morgan 817 W. 54th Street	\$ 10800	1 unit(s)	3 br: 1, \$1100 to \$200	And the state of t	1: 0-15%	20	61 New City
Eden Development Corp 5627-29 S. Indiana / 5532-34 S. Indiana	\$ 12240	3 unif(s)	2 br: 1, \$600 to \$325 3 br: 1, \$600 to \$325 4 br: 1, \$700 to \$375		3: 16-30%	50	40 Washington Park
Grant, Jerome (Alpha Holdings Mega Inc) 5832 S. Michigan	\$ 22800	2 unit(s)	3 br: 2, \$1150 to \$200-390		2: 16-30%	02 50	40 Washington Park

CHICAGO LOW-INCOME HOUSING TRUST FUND RENTAL SUBSIDY PROGRAM AS OF SEPTEMBER 30, 2010

Organization Address of Project	Amount of Amount	Total Nu	mber o	Total Number of Units Receiving Assistance and Breakdown of Subsidized Pants	Income Level	Ward	Community
	Subsidy				Served		
Interfaith Hsg Development Corp / Washington Park 55th Place Ltd Partnership (Coppin House) 333 E. 55th Place & 338 E 56th St.	\$ 25260	5 unit(s)	1 br.	5, \$706 to \$285	5: 16-30%	50	40 Washington Park
Metroplex Inc. (6140 South Drexel LLC) 6140 S. Drexel	\$ 43180	6 unit(s)	2 br: 3 br:	2, \$825-865 to \$305-\$410 and 1, \$980 to \$170 3, \$1010-1020 to \$410-\$420	1: 0-15% 5: 16-30%	20	42 Woodlawn
Metroplex Inc. (South Park Apts) 5950 S. King Dr. / 5951 S. Calumet	\$ 41544	7 unit(s)	2 br: 3 br:	4, \$782-\$811 to \$251-\$407 3, \$884 to \$459	2: 0-15% 5: 16-30%	20	40 Washington Park
Oxford Bank & Trust c/o East Lake Management 6034-52 S. Prairie	\$ 35952	7 unit(s)	1 br. 2 br. 3 br.	1, \$650 to \$400 5, \$740-\$775 to \$220-\$483 1, \$950 to \$325	3: 0-15% 4: 16-30%	20 %	40 Washington Park
Paragon Investments LLC c/o Jason Donajkowski 829 W. 54th Place	\$ 10800	1 unit(s)	3 br:	1, \$1,100 to \$200	1: 0-15%	20	61 New City
Pro Invest (5606 S. Wabash, LLC) 5606 S. Wabash	\$ 25308	4 unit(s)	2 br: 3 br:	2, \$800 to \$170-\$285 2, \$872 to \$390	1: 0-15% 3: 16-30%	20 %	40 Washington Park
St. Edmunds Redevelopment Corp 5947-51 S. Indiana / 6054 S. Michigan / 115 E. 57th	\$ 47400	5 unit(s)	2 br. 3 br.	4, \$750 to \$0 2, \$825-850 to \$0	6: 0-15%	20	40 Washington Park
The Yale Building 6565 S. Yale	\$ 54228	13 unit(s)	1 br:	13, \$470-\$625 to \$140-\$285	10: 0-15% 3: 16-30%	6 20	68 Englewood
Tookes, Oliver 6116-34 S. King Drive	\$ 73020	11 unit(s)	1 br. 2 br. 3 br.	8, \$650 to \$140 1, \$825 to \$170 2, \$875 to \$200	11: 0-15%	6 20	40 Washington Park
WECAN 6146 S. Kenwood	\$ 33240	7 unit(s)	1 br: 3 br:	1, \$570 to \$245 and 3, \$570 to \$140 3, \$785 to \$215-\$575	4: 0-15% 3: 16-30%	20 %	42 Woodlawn

CHICAGO LOW-INCOME HOUSING TRUST FUND RENTAL SUBSIDY PROGRAM AS OF SEPTEMBER 30, 2010

	(00)					
Organization Addrase of Draine	Amount	Total N	total Number of Units Receiving Assistance and	Income	Ward	Community
	Subsidy		predikatown of Subsidized Rents	Served		Ared
WECAN 1411-15 E 65th	\$ 25560	2 unit(s)	3 br: 2, \$1265 to \$200		20	42
WECAN	\$ 16020	3 unit(s)	Studios: 3, \$575 to \$130	3: 0-15%	20	Woodlawn 47
6230 S. Dorchester		*			2	Woodlawn
Wolcott Group (TWG Woodlawn IV)	\$ 38760	9 unit(s)	:50	7: 0-15%	20	77
6126 S. Woodlawn			1 br: 2, \$675 to \$140-285	2: 16-30%	<del></del>	Edgewater
Wolcoff Group (TWG Dorchester LLC)	\$ 64560	8 unit(s)		4: 0-15%	20	42
6800 S. Dorchester				4: 16-30%		Woodlawn
			3 br: 5, \$900 to \$410			•
Woodlawn Development Associates	\$ 12852	3 unit(s)	1 br: 2, \$577-627 to \$212-355		20	42
6224-26 S. Kimbark			3 br: 1, \$810 to \$376	3: 16-30%		Woodlawn
1335 W. 81st LLC c/o Sylvia Kosir	\$ 4920	1 unit(s)	2 br: 1, \$750 to \$340	1: 0-15%	21	7.1
1335-41 W. 81st						Auburn Gresham
8052 S. Laffin LLC c/o Sylvia Kosir	\$ 20700	2 unit(s)	_`	2: 0-15%	21	71
1504-10 W. 81st		45.00	2 br: 1, \$750 to \$320			Auburn Gresham
Bradley, Latricia	\$ 5400	1 unit(s)	2 br: 1, \$900 to \$450	1: 16-30%	21	73
7443 S. Justine						Washington Heiahts
Brim, Donzella	\$ 17520	2 unit(s)	2 br: 2, \$900 to \$170	2: 0-15%	21	7.1
/33-41 W OUTH ST.						Auburn Gresham
Building #1 Realty Services (Marauette Bank as Trustee)	\$ 39300	5 unit(s)	2 br: 5, \$825 to \$170-340	5: 0-15%	21	7.1
1314-24 W. 82nd						Auburn Gresham
Chicago Metro Hsg Dev Corp	\$ 12240	2 unit(s)	2 br: 2, \$850 to \$340	2: 16-30%	21	73
9101-09 S. Beverly						Washington
Chicago Metro Hsg Dev. Corp	\$ 19560	3 unit(s)	2 br: 1, \$850 to \$340	3: 16-30%	21	71
(CMHDC Properties LLC) 7955-59 S. Paulina /			3 br: 2, \$950 to \$390		I	Auburn Gresham
1648 W. 80th St						

Page 21 of 43

CHICAGO LOW-INCOME HOUSING TRUST FUND RENTAL SUBSIDY PROGRAM AS OF SEPTEMBER 30, 2010

Amount	Amount						
Organization Address of Project	of Annual Subsidy	Total Nu	fotal Number of Units Receiving Assistance and Breakdown of Subsidized Rents	income Level Served		Ward	Community Area
Chicago Metro Hsg Dev. Corp (CMHDC Properties LLC) 1401-11 W. 80th St.	\$ 18360	3 unit(s)	2 br: 3, \$850 to \$340	3: 16	16-30%	21	71 Auburn Gresham
First Insite Realty (79th & Ashland LLC) 7959 S. Ashland	\$ 17820	3 unif(s)	Studios: 1, \$525 to \$130 1 br: 1, \$650 to \$140 2 br: 1, \$750 to \$170	3; 0-1	0.15%	21	71 Auburn Gresham
First Insite Realty (80th & Ashland LLC) 1607 W. 80th	\$ 23700	5 unit(s)	SC	5: 0-1	0.15%	21	71 Auburn Gresham
Laury, Barry 8821 S. Loomis	\$ 8760	1 unit(s)	2 br: 1, \$900 to \$170	1: 0-1	0-15%	21	71 Auburn Gresham
Nautilus Investments LLC Marshfield (Sandeep & Carolyn Sood) 8101 S Marshfield / 1615-17 W. 81st	\$ 41160	4 unit(s)	2 br: 1, \$900 to \$170 3 br: 3, \$1100 to \$200	4: 0-1	0-15%	21	71 Auburn Gresham
Nitsua LLC 3635-45 W. Cermak / 2210-14 S. Millard	\$ 80400	10 unit(s)	1 br: 3, \$725 to \$140 2 br: 5, \$875 to \$170-340 3 br: 1, \$975 to \$200 4 br: 1, \$1,075 to \$220	10:	0-15%	22	30 South Lawndale
Barnes Real Estate 2349 S. Drake	\$ 9120	1 unit(s)	3 br: 1, \$975 to \$215	1:1	16-30%	22	30 South Lawndale
Casa Sor Juana c/o The Resurrection Project 2700 S. Drake	\$ 7032	2 unit(s)	2 br: 1, \$590 to \$340 3 br: 1, \$776 to \$440	2: 16	16-30%	22	30 South Lawndale
Dancea, George & Marius 4126 W. 24th Place	\$ 41340	9 unit(s)	1 br: 8, \$550 to \$140-\$285 2 br: 1, \$650 to \$340	7: 0-1 2: 16	0-15%	22	30 South Lawndale
Patterson, Donald 4100 W. Ogden	\$ 29280	4 unit(s)	2 br: 4, \$750 to \$140	4: 0-1	0-15%	22	29 North Lawndale

Amount	Amount							
Organization Address of Project	of Annual Subsidy	Total N.	Total Number of Units Receiving Assistance and Breakdown of Subsidized Rents	sistance and tents	E - %	Income Level Served	Ward	Community Area
The Resurrection Project 3515-17 W. 23rd Street	\$ 9480	2 unit(s)	3 br: 2, \$785 to \$390		2.	14 20%	22	30
3346 W Texington Family LP	¥ 000 ¥	1 unit(c)	3 hr. 1 \$1105 to \$200		1	3,50%	***	Soull Lawindale
3346 W. Lexington	* / / / *					%61-0	47	2/ East Garfield Park
AIDSCare, Inc.	\$ 14400	6 unit(s)	1 br: 5, \$437-324 to \$131-\$237	\$237	5: (	0-15%	24	29
1235 S. Saywer			2 br: 1, \$308 to \$108			16-30%		North Lawndale
Atwater, Winston	\$ 12360	1 unit(s)	4 br: 1, \$1,250 to \$220			0-15%	24	29
2102 S. Pulaski								North Lawndale
Atwater, Winston	\$ 10200	1 unit(s)	3 br: 1, \$1,050 to \$200		-:-	0-15%	24	29
1453 S. Komensky					v			North Lawndale
Barnes Real Estate	\$ 13440	2 unit(s)	2 br: 1, \$650 to \$140		2: (	0-15%	24	29
1525 S. Hamlin			3 br: 1, \$775 to \$165					North Lawndale
Barnes Real Estate	\$ 8520	1 unit(s)	3 br: 1, \$1,100 to \$390				24	29
1436 S. Kostner						16-30%		North Lawndale
arnes Real Estate	\$ 9120	1 unit(s)	4 br: 1, \$1,200 to \$440				24	26
3909 W. Gladys					<u></u>	16-30%		West Garfield Park
Gomez, Vittorio M.	\$ 10920	1 unit(s)	4 br: 1, \$1350 to \$440				24	29
1921 S. Homan					<u>;</u>	16-30%		North Lawndale
Grant, Wanda	\$ 22464	4 unit(s)	3 br: 3, \$839-1008 to \$450-\$600	009\$-	4	16-30%	24	29
1246 S Lawndale / 1338 S. Albany			4 br: 1, \$1350 to \$700					North Lawndale
Grant, Wanda & Martin	\$ 3480	1 unit(s)	3 br: 1, \$800 to \$510		-:	16-30%	24	29
3710 W. Douglas								North Lawndale
Grant, Wanda & Martin	\$ 17220	3 unit(s)	3 br: 1, \$911 to \$456 and		3	16-30%	24	29
3745 W. Douglas			1, \$1,045 to \$601					North Lawndale
A STATE OF THE PROPERTY OF THE			4 br: 1, \$1,061 to \$525					
Hernandez, Monserrate	\$ 13992	3 unit(s)	3 br: 3, \$806-900 to \$458-466	466	8	16-30%	24	25
519-27 S. Lavergne				ANADALIA DE PERENTE DE LA CANTA DEL CANTA DE LA CANTA DEL CANTA DE LA CANTA DE				Austin
James, Edward	\$ 12300	1 unit(s)	4 br: 1, \$1465 to \$440		<u></u>	16-30%	24	29
3521 W Douglas								North Lawndale

Amount	Amount				Jacobs		
Organization Address of Project	of Annual Subsidy	Toral No	imber of Breakd	Total Number of Units Receiving Assistance and Breakdown of Subsidized Rents	Level	Ward	Community Area
Johnson, Margaret 1511 S. Lawndale	\$ 19320	2 unit(s)	2 br: 2	2, \$975 to \$170	2: 0-15% 0: 16-30%	24	29 North Lawndale
Keeler Apartments Ltd. Partnership 1251-55 S. Keeler	\$ 65700	10 unit(s)	3 br: 8	8, \$770-\$840 to \$230-\$300 2, \$930-\$940 to \$315-\$400	10: 0-15%	24	29 North Lawndale
Khan, Julia and Qamar 4905 W. Van Buren	\$ 11724	1 unit(s)		1, \$1,177 to \$200	1: 0-15%	24	25 Austin
KMA Holdings III, LLC 4031-37 W. Gladys	\$ 35520	6 unit(s)	2 br: 2	2, \$800 to \$340 4, \$900 to \$390	6: 16-30%	24	26 West Garfield Park
KMA Holdings LLC 3857 W. Polk / 807-11 S. Springfield	\$ 45000	5 unit(s)	3 br. 5	5, \$950 to \$200	5: 0-15%	24	26 West Garfield Park
Landon, Susie 1906-08 S. Troy	\$ 17160	2 unit(s)	2 br: 3	1, \$850 to \$170 1, \$950 to \$200	2: 16-30%	24	29 Lawndale
Liberty Square LP c/o Bonheur Realty	\$ 66024	10 unit(s)	1 br:	1, \$682 to \$140	-	24	27
Services Corp. 711 S. Independence Blvd.			2 br. ] 3 br. ] 4 br. ]	1, \$777 to \$170 and 5, \$791 to \$170-340 2, \$994 to \$280-500 1, \$1094 to \$550	5: 16-30%		East Garfield Park
McKinley, Luebertha & Dortch, Charles 1444 S. Ridgeway	\$ 7680	1 unit(s)	3 br.	1, \$1,000 to \$360	1: 16-30%	24	29 North Lawndale
Metro 312 Property Consultants, Inc. 2215 S. Albany	\$ 13920	2 unit(s)	2 br. 2	2, \$750 to \$170	2: 0-15%	24	30 South Lawndale
North Lawndale Ltd Partnership (Sankofa House) 4041 W. Roosevelt Rd.	\$ 55572	11 unit(s)	1 br:	11, \$706 to \$285	11: 16-30%	24	29 North Lawndale
Novara, Marisa & Christians, Ted 1852 S. Troy	\$ 6360	1 unit(s)	3 br:	1, \$950 to \$420	1: 16-30%	24	29 North Lawndale

CHICAGO LOW-INCOME HOUSING TRUST FUND RENTAL SUBSIDY PROGRAM AS OF SEPTEMBER 30, 2010

Organization Address of Project	Amount of Annual	Total Ne	umber o Breake	Total Number of Units Receiving Assistance and Breakdown of Subsidized Rents	Income Level	Ward	Community
	Subsidy				Served		
Pierce, Audrey	\$ 9360	1 unit(s)	2 br:	1, \$950 to \$170	1: 0-15%	24	29
1530 S. Christiana							North Lawndale
Safeway-Kolin, Inc	\$ 37380	7 unit(s)	2 br.	4, \$668 to \$223 and	5: 0-15%	24	29
1203-11 S. Kolin /				3, \$745-\$760 to \$300-\$315	2: 16-30%		North Lawndale
4321-29 W. Roosevelt							
Scott, Natalie A.	\$ 9600	1 unit(s)	3 br.	1, \$1,000 to \$200	1: 0-15%	24	29
1825 S. Lawndale							North Lawndale
Scott, Natalie A.	\$ 9360	1 unit(s)	2 br:	1, \$950 to \$170	1: 0-15%	24	29
1432-34 S. Homan		A THE PERSON NAMED IN COLUMN N					North Lawndale
Tenard, Terrance	\$ 9420	1 unit(s)	3 br:	1, \$1,000 to \$215	1: 0-15%	24	26
3946 W. Polk							West Garfield Park
Brandon, Sean & Araceli	\$ 5448	1 unit(s)	3 br:	1, \$800 to \$346	1: 16-30%	25	31
1921 W. 17th St.							Lower West Side
Gonzalez, Gilbert	\$ 5400	1 unit(s)	3 br:	1, \$900 to \$450	1: 16-30%	25	31
1841 S. Laflin				A periodo manago de populações (esta esta esta esta esta esta esta esta			Lower West Side
Gonzalez, Gilbert	\$ 5100	1 unit(s)	2 br:	1, \$875 to \$450	1: 16-30%	25	31
2104 S. May							Lower West Side
Herron Enterprises	\$ 49464	5 unit(s)	2 br:	2, \$816-850 to \$0	2: 0-15%	25	29
16-20 S. Central / 139 S. Central				***************************************			Austin
Ibarra, Juan & Elizabeth	\$ 4320	1 unit(s)	2 br:	1, \$500 to \$140	1: 0-15%	25	31
1714 W. 17th St.							Lower West Side
The Resurrection Project	\$ 2760	2 unit(s)	2 br:	1, \$525 to \$410	2: 16-30%	25	31
1712 W. 17th St.			3 br:	1, \$473 to \$358			Lower West Side
The Resurrection Project	\$ 1380	1 unit(s)	7 br:	1, \$466 to \$351	1: 16-30%	25	31
1313 W. 19th St.							Lower West Side
The Resurrection Project	\$ 2100	1 unit(s)	2 br:	1, \$545 to \$370	1: 16-30%	25	31
1714 W. 19th St.							Lower West Side
The Resurrection Project	\$ 1080	1 unit(s)	2 br:	1, \$475 to \$385	1: 16-30%	25	31
967 W. 19th St.							Lower West Side

CHICAGO LOW-INCOME HOUSING TRUST FUND RENTAL SUBSIDY PROGRAM AS OF SEPTEMBER 30, 2010

NEIVINE CODSID   INCOMMEND OF CENTER CO	. 33	0107				
Organization	Amouni	Total Nu	Total Number of Units Receiving Assistance and	Income	Mercural	Community
Address of Project	Annual Subsidy		Breakdown of Subsidized Rents	Served	Ward	Area
The Resurrection Project	\$ 15972	5 unit(s)	Studios: 1, \$467 to \$180 and	1: 0-15%	25	31
(Cullerton Limited Partnership)				4: 16-30%		Lower West Side
963 W. Cullerton			7			
Arlandiz, Elizabeth & Sergio	\$ 27300	6 unit(s)	2 br: 2, \$850 to \$425-\$450 and	***************************************	26	23
1300 N. Homan			2	6: 16-30%		Humboldt Park
			3 br: 1, \$940 to \$430 and 1, \$940 to \$550	0		
Avelar, Manuel	\$ 39600	6 unit(s)	3 br: 6, \$750 to \$200	6: 0-15%	26	23
3306-08 W. Division						Humboldt Park
Bickerdike Redevelopment Corp	\$ 30996	12 unit(s)	1 br: 2, \$482 to \$260	3: 0-15%	26	23
(Boulevard Apts LP)			2 br: 8, \$601 to \$370	9: 16-30%		Humboldt Park
929 N. Sacramento /			3 br: 1, \$723 to \$486			
2214 N Sacramento /			4 br: 1, \$804 to \$460			
1930 N. Humboldt						
Bickerdike Redevelopment Corp	\$ 16692	7 unit(s)	2 br: 6, \$651 to \$446	1: 0-15%	26	22
(La Paz Apartments)			3 br: 1, \$508 to \$283	6: 16-30%		Logan Square
3600-06 W. Shakespeare						<u>Мевалийн аваан да жана да жана</u>
Bickerdike Redevelopment Corp	\$ 51288	21 unit(s)	1 br: 4, \$490 to \$347	4: 0-15%	26	23
(Nuestro Pueblo Apts)			2 br: 7, \$577 to \$414	17: 16-30%		Humboldt Park
901-03 & 909-15 N. Sacramento			3 br: 6, \$695 to \$491			
			4 br: 4, \$771 to \$558			
Cruz, Orlando	\$ 8760	1 unit(s)	2 br: 1, \$900 to \$170	1: 0-15%	26	23
1536-38 N. St. Louis						Humboldt Park
Cubas, Carlos	\$ 9720	1 unit(s)	3 br: 1, \$1,200 to \$390	1: 16-30%	26	22
1932 N. Monticello				A A A A A A A A A A A A A A A A A A A		Logan Square
Hernandez, Monserrate	\$ 11640	2 unit(s)	3 br: 2, \$860 to \$350-\$400	2: 0-15%	26	24
2500 W. Thomas						West Town
Hispanic Housing Dev Corp	\$ 41220	10 unit(s)	2 br: 3, \$690 to \$235-426 and	1: 0-15%	26	22
(Augusta Assoc. Ltd.)			6, \$834 to \$445-574	9: 16-30%		Logan Square
3301 W. Palmer		and the second s	3 br: 1, \$1030 to \$671			

NEINIAL JOBSICI I NOGRAM AS OF SETTEMBER SO,	- 12	0107				
Organization Address of Project	Amount of Annual Subsidy	Total No	fotal Number of Units Receiving Assistance and Breakdown of Subsidized Rents	Income Level Served	Kard	Community Area
Hispanic Housing Dev Corp (Humboldt Park Ltd.) 3038-40 W. North Ave.	\$ 27936	12 unit(s)	Studios: 8, \$463 to \$250-305 1 br: 4, \$535 to \$322	8: 0-15% 4: 16-30%	26	23 Humboldt Park
Humboldt Ridge II L.P. c/o Related Management 1810-16 N. St. Louis	\$ 29136	6 unit(s)	1 br: 1, \$602 to \$140 3 br: 2, \$750-\$726 to \$390 and 3. \$820-\$800 to \$390	1: 0-15% 5: 16-30%	26	22 Logan Square
L.U.C.H.A. (1414 N. Washtenaw LP) 1414-18 N. Washtenaw	\$ 13152	4 unit(s)		1: 0-15% 3: 16-30%	26	24 West Town
L.U.C.H.A. (Boriquen Apartments LP) 1318 N. Rockwell	\$ 13200	4 unit(s)	2 br: 2, \$670 to \$491-209 3 br: 2, \$765 to \$612-458	1: 0-15% 3: 16-30%	26	24 West Town
L.U.C.H.A. (Boriquen Apartments LP) 1456 N. Rockwell	\$8124	3 unit(s)	2 br: 3, \$670 to \$359-457	3: 16-30%	26	24 West Town
L.U.C.H.A. (Humboldt Park Residence) 3339 W. Division /	\$ 38688	22 unit(s)	Studios: 22, \$335 to \$320-\$95	1	26	23 Humboldt Park
La Casa Norte 3507 W North	\$ 29040	11 unit(s)	Studios: 11, \$350 to \$130	11: 0-15%	26	23 Himbold Park
Martinez, Marcelino 1226 N. Artesían	\$ 4320	1 unit(s)	1 br: 1, \$750 to \$390	1: 16-30%	26	24 West Town
Mercado, Doris 3345 W. Beach	\$ 8820	1 unit(s)	3 br: 1, \$1,050 to \$315	1: 0-15%	26	23 Humboldt Park
Miranda, Nancy 868 N. Sacramento	\$ 12000	1 unit(s)	3 br: 1, \$1,200 to \$200	1: 0-15%	26	23 Humboldt Park
Olson, Matt 3416 W. Potomac	\$ 11520	2 unit(s)	2 br: 2, \$980 to \$500	2: 16-30%	26	23 Humboldt Park
Rivera, Marilyn 1622 N. Albany	\$ 5520	1 unit(s)	2 br: 1, \$800 to \$340	1: 16-30%	26	23 Humboldt Park

Amount	Amount						
Organization Address of Project	of Annual	Total Nu	mber o Breakd	Total Number of Units Receiving Assistance and Breakdown of Subsidized Rents	Income	Ward	Community Area
	Subsidy						
Rodriguez, Margarita	\$ 7056	1 unit(s)	2 br:	1, \$1,000 to \$412	1: 16-30%	6 26	24
1019 N. Francisco							West Town
Singleton, Arrie	\$ 6360	2 unit(s)	2 br:	2, \$425-\$385 to \$140	2: 0-15%	26	22
2105-07 N. Lawndale							Logan Square
Spaulding Partners LP	\$ 41520	5 unit(s)	2 br:	1, \$982 to \$170 and 1, \$982 to \$340	2: 0-15%	26	23
1750 N. Spaulding			3 br:	1, \$995 to \$200 and 2, \$995 to \$390	3: 16-30%	, o	Humboldt Park
Villanueva, Abel	\$ 4080	1 unit(s)	3 br:	1, \$750 to \$410	1: 16-30%	, 26	22
3508-10 W. Dickens							Logan Square
Barnes Real Estate	\$ 3780	1 unit(s)	2 br:	1, \$675 to \$360	1: 16-30%	6 27	23
634 N. Avers							Humboldt Park
Ferguson, Jacqueline	\$ 4239	1 unit(s)	2 br:	1, \$743 to \$390	1: 16-30%	6 27	23
1039 N. Hamlin						· · · · · · · · · · · · · · · · · · ·	Humboldt Park
Gates, Sylvester	\$ 7200	1 unit(s)	3 hr.	1 \$1 000 to \$400	1. 16.30%	76 3	73
507 N. Avers						•	Humboldt Park
omez, Armando	\$ 13560	1 unit(s)	4 br:	1, \$1350 to \$220	1: 0-15%	27	23
653 N. Christiana							Humboldt Park
Graham, Leo & Gloria	\$ 14640	2 unit(s)	1 br:	2, \$750-\$140	2: 0-15%	27	23
739-41 N. Ridgeway							Humboldt Park
Martinez, Charles	\$ 7272	1 unit(s)	2 br:	1, \$1,000 to \$394		27	23
1205 N. Hamlin					1: 16-30%	9	Humboldt Park
McDermott Foundation	\$ 417360	86 unit(s)	Beds:	66, \$600 to \$30-\$330 and	43: 0-15%	6 27	28
932 W. Washington /				20, \$600 to \$140-\$330	43: 16-30%	<u>~</u>	Near West Side
124 N. Sangamon /							
108 N. Sangamon							
Morales, Juvenal 3449 W. Ohio	\$ 10800	1 unit(s)	3 br:	1, \$1100 to \$200	1: 0-15%	27	23 Humboldt Back
		,,,,,,,,,,,,,,,,,,,,,,,,,,,,,,,,,,,,,,,					I IUIIIDOIGI FAIR

CHICAGO LOW-INCOME HOUSING TRUST FUND RENTAL SUBSIDY PROGRAM AS OF SEPTEMBER 30, 2010

Organization Address of Project	Amount of Annual Subsidy	Total Nu	Total Number of Units Receiving Assistance and Breakdown of Subsidized Rents	Income Level Served	Ward	Community Area
Pierce, Audrey 1115 N. Springfield	\$ 9360	1 unit(s)	2 br: 1, \$950 to \$170	1: 0-15%	27	23 Humboldt Park
Rodriguez, Nancy 3861 W. Grand	\$ 6600	1 unit(s)	1 br. 1, \$715 to \$165	1: 0-15%	27	23 Humboldt Park
Senior Suites West Humboldt Park 3656 W. Huron / 701-19 N. Lawndale / 700-08 N. Monticello	\$ 70236	19 unit(s)	Studios: 4, \$656 to \$337-\$384 and 13, \$540 to \$207-266 1 br. 2, \$656 to \$266-398	14: 0-15% 5: 16-30%	27	23 Humboldt Park
Barksdale, Robert 3328 W. Congress Pkwy	\$ 10200	1 unit(s)	3 br: 1, \$1,050 to \$200	1: 0-15%	28	27 East Garfield Park
Barnes Real Estate 3107 W. Monroe	0969 \$	1 unit(s)	3 br: 1, \$900 to \$320	1: 16-30%	28	27 East Garfield Park
Congress Commons LLC 5203 W. Congress / 5647 W. Washington / 418 S. Lavergne / 3 N. Lavergne / 4863 W. Monroe	\$ 131142	110	3, 7, 7, 3,	1	28	25 Austin
Congress Commons LLC 4815-25 W. Monroe	\$ 31212	5 unit(s)	1 br: 2, \$600 to \$248-\$333 2 br: 2, \$750 to \$303-\$295 4 br: 1, \$1300 to \$220	3: 0-15% 2: 16-30%	28	25 Austin
Dickson Estate Apartments / Dickson, Jerome 1131-33 S. Sacramento	\$ 6300	1 unit(s)	2 br: 1, \$725 to \$200	1: 0-15%	28	29 North Lawndale
Gugly Inc. c/o Pioneer Property Advisors 5447-51 W. West End / 164 N. Lotus	\$ 33840	5 unit(s)	2 br: 4, \$700-\$750 to \$170 3 br: 1, \$850 to \$200	5: 0-15%	28	25 Austin

NEIN AL SUBSIDI I ROGRAM AS OF SETTEMBER SO, 2010	LIMBER 30, 2	2				
Organization Address of Project	Amount of Annual Subsidy	Total No	Total Number of Units Receiving Assistance and Breakdown of Subsidized Rents	Income Level Served	Ward	Community Area
Herron Enterprises (New Horizon Apts LLC) 4455 W. Westend Street	\$ 7800	1 unit(s)	2 br: 1, \$950 to \$300	1: 0-15%	28	26 West Garfield Park
Holsten Management (Midwest Ltd) 6 N. Hamlin	\$ 55860	15 unit(s)	Studios: 1, \$440 to \$265 and 14, \$450 to \$130	15: 0-15%	28	26 West Garfield
Homan Apartment Rental 355-57 S. Homan	\$ 9360	1 unit(s)	2 br: 1, \$950 to \$170	0: 0-15%	28	27 East Garfield Park
Jamgar LLC (Austin Square)	\$ 42840	8 unit(s)	35:	2: 0-15%	28	25
4701-09 W Maypole / 4653-59 W. Jackson / 3001-03 S. Kilpatrick / 504 N. Pine / 327 N. Pine			2 br: 3, \$775 to \$350-\$405 and 2, \$850 to \$250-\$450 3 br: 2, \$950 to \$450-\$500	6: 16-30%		Ausfin
Kilgore, Helen 2416-18 W. Roosevelt	\$ 7680	1 unit(s)		1: 0-15%	28	28 Near West Side
MLC Properties (7-13 North Pine LLC) 7-13 N. Pine	\$ 34620	6 unit(s)	2 br: 6, \$675 to \$170-340	6: 0.15%	28	25 Austin
Pine Cor, LLC	\$ 73444	15 unit(s)	1 br: 4, \$650 to \$332-\$450	1: 0-15%	28	25
5509 W. Corcoran /330 N Pine			2 br: 1, \$750 to \$450 3 br: 4, \$850 to \$450 and 4, \$850 to \$550-\$500 4 br: 2, \$1,000 to \$575 - 440	14: 16-30%		Austin
Sandoval, Abraham & Rosario 5410 W Fulton	\$ 13260	1 unit(s)		1: 0-15%	28	25 Austin
Silas, Latrice 5014 W. Fulton	\$ 8760	1 unit(s)	2 br: 1, \$900 to \$170	1: 0-15%	28	25 Austin
WJ Management (234 Pine LLC) 224-34 N. Pine	\$ 18048	2 unit(s)	2 br: 1, \$944 to \$340 3 br: 1, 1100 to \$200	1: 0-15% 1: 16-30%	28	25 Austin
WJ Management (4200 Washington LLC) 4200 W. Washington	\$ 30168	4 unit(s)	2 br: 1, \$780 to \$200 3 br: 1, \$980 to \$276 and 2, \$980 to \$365	2: 0-15% 5 2: 16-30%	28	26 West Garfield Park

NEIGHT COBSIDITING INCOMMINATION OF SCHIEFFER SO, 2010	LIMBER OC,	0107						
Organization Address of Project	Amount of Amnual Subsidy	Total Nt	imber of Units   Breakdown of	Total Number of Units Receiving Assistance and Breakdown of Subsidized Rents	Income Level Served	_	Ward	Community Area
WJ Management (4400 Washington LLC) 4400-02 W. Washington	\$ 27432	5 unit(s)	2 br: 2, \$750 · 3, \$750	2, \$750 to \$259-\$206 and 3, \$750 to \$387-\$300	2: 0-15% 3: 16-30%	9	28	26 West Garfield Park
WJ Management (4900 Jackson Apartments LLC) 4900-10 W. Jackson	\$ 43632	4 unit(s)	2 br: 3, \$780 1, \$780	3, \$780 to \$250-270 and 1, \$780 to \$425	3: 0-15% 1: 16-30%		28	25 Austin
Congress Commons LLC 5556-64, 5566 W. Jackson	\$ 42396	6 unit(s)	2 br: 2, \$800- 3 br: 3, \$950 + 4 br: 1, \$1200	2, \$800-750 to \$120-277 3, \$950 to \$230-520 1, \$1200 to \$322	4: 0-15% 2: 16-30%		29	25 Austin
Ehresman Management 301-09 S. Central / 5561-73 W. Jackson	\$ 45552	7 unit(s)	2 br: 5, \$750 3 br: 2, \$675-	5, \$750 to \$170-265 2, \$675-800 to \$254-325	7: 0-15% 0: 16-30%	.0	29	25 Austin
Fast Track Properties LLC 5645 W Washington	\$ 92112	11 unit(s)	2 br: 1, \$750 to \$373 c 3 br: 2, \$950 to \$204-3 6, \$950 to \$200 4 br: 1, \$1185 to \$220	\$750 to \$373 and 1, \$775 to \$170 \$950 to \$204-\$467 and \$950 to \$200 \$1185 to \$220	9: 0-15% 2: 16-30%	9	29	25 Austin
Hernandez, Monserrate 5714-24 W. Thomas Herron Enterprises	\$ 15096	3 unit(s) 5 unit(s)	, a,	\$650 to \$196-300 \$850 to \$163-438	3: 0-15% 2: 0-15%		29	25 Austín 25
16-20 S. Central Herron Enterprises 133-145 S. Central	\$ 15252	3 unit(s)	2 br: 2, \$850 1 3 br: 1, \$950	2, \$850 to \$426-441 1, \$950 to \$512		.00	29	Austin 25 Austin
Jamgar LLC (5700 W. Washington Assoc) 5700-10 W. Washington	\$ 21528	4 unit(s)	1	4, \$775 to \$268-\$394	3: 0-15% 1: 16-30%	.0	29	25 Austin
Madison Mayfield LLC (5840 Madison LLC) 5836-40 W. Madison / 13 N. Mayfield	\$ 25800	5 unit(s)	Studios: 4, \$55 1, \$60	4, \$550 to \$130 and 1, \$600 to \$130	5: 0-15%		29	25 Austin

NEW IAL JOBSIE I LACONOMI AS OF SET IEMBER SO, 201	LWBLN 50,					
Organization Address of Project	Amoons of Annual Subsidy	Total Nu	otal Number of Units Receiving Assistance and Breakdown of Subsidized Rents	Income Level Served	Ward	Community Area
Madison Renaissance Apts. 5645-47 W. Madison	\$ 5376	2 unit(s)	2 br: 1, \$479 to \$170 and 1, \$479 to \$340	1: 0-15%	29	25 Austin
Madison-Mayfield LLC (5001 W. Adams Series LLC) 5001-03 W. Adams / 204-10 S. Layerane	\$ 32700	5 unit(s)	Studios: 3, \$650 to \$130 - 285 · 1 br: 2, \$725 to \$140	5: 0-15%	29	25 Austin
Madison-Mayfield LLC (Austin Neighborhood Investors LLC) 11-13 S. Austin	\$ 10560	2 unit(s)	Studios: 1, \$550 to \$130 1 br: 1, \$600 to \$140	2: 0-15%	29	25 Austin
Sims, Austin 5551-3 W. Congress	\$ 17100	2 unit(s)	2 br: 1, \$900 to \$200 3 br: 1, \$1025 to \$300	2; 0-15%	29	25 Austin
Spartan Real Estate 5806-08 W. Fulton / 302-6 N Menard	\$ 22020	4 unit(s)	1 br: 2, \$600 to \$140-285 2 br: 2, \$700 to \$170	3: 0-15% 1: 16-30%	29	25 Austin
Suggs, Bobbie 5076 W. Van Buren	\$ 8520	1 unit(s)	3 br: 1, \$1100 to \$390	1: 16-30%	29	25 Austin
WJ Management (5644 Washington LLC) 5644-52 W. Washington / 110-14 N. Parkside	\$ 15720	2 unit(s)	3 br: 2, \$980 to \$200-450	1: 0-15% 1: 16-30%	29	25 Austin
WJ Management (Congress 2007 Apts LLC) 5501-03 W. Congress / 506-08 S Lotus	\$ 4200	1 unif(s)	1 br: 1, \$680 to \$330	1: 16-30%	29	25 Austin
Arlandiz, Elizabeth & Sergio 3935-45 W. Cortland	\$ 22800	4 unit(s)	1 br: 2, \$725 to \$275 2 br: 2, \$875 to \$375	4: 0-15%	30	20 Hermosa
Avelar, Manuel 4034 N. Cortland / 1904 N. Keystone	\$ 17820	3 unit(s)	1 br: 3, \$650 to \$150-\$165	3: 0-15%	30	20 Hermosa

CHICAGO LOW-INCOME HOUSING TRUST FUND RENTAL SUBSIDY PROGRAM AS OF SEPTEMBER 30, 2010

Secondary   Total Number of Junits   Secondary   Sec	NEW IAL SUBSIDIT FROOKAM AS OF SEPTEMBER SU, ZU	Amount	5			Precent		
\$ 12600 2 unit(s)	Organization Address of Project	of Annual Subsidy	Total Ne	mber of Units Recei Breakdown of Subsi	ving Assistance and dized Rents	Level	Ward	Community Area
sod         \$ 12600         2 unit(s)         1 br. 1, \$725 to \$250         2. 16.30%         30           1         \$ 8100         1 unit(s)         2 br. 1, \$975 to \$350         1: 0.15%         30           1         \$ 9720         1 unit(s)         2 br. 1, \$975 to \$300         1: 16.30%         30           1         \$ 6900         1 unit(s)         3 br: 1, \$1200 to \$325         1: 16.30%         31           1         \$ 7080         1 unit(s)         2 br: 1, \$800 to \$160         1: 16.30%         31           1         \$ 7080         1 unit(s)         2 br: 1, \$800 to \$160         1: 0.15%         31           1         \$ 7080         1 unit(s)         1 br: 1, \$535 to \$125 and 1, \$550 to \$125         5: 0.15%         31           1         \$ 32640         6 unit(s)         1 br: 1, \$605 to \$125         1: 16.30%         32           1         \$ 3480         1 unit(s)         1 br: 1, \$673 to \$125         1: 0.15%         32           1         \$ 5088         1 unit(s)         2 br: 1, \$673 to \$275         1: 0.15%         32           1         \$ 5508         10 unit(s)         2 br: 1, \$673 to \$275         1: 0.15%         32           1         \$ 7500         1 unit(s)         1 br: 1,	Beltran, Justina	\$ 8520	1 unit(s)		390	L	30	20
sod       \$ 12600       2 unit(s)       1 hr. 1, \$725 to \$250       2. 16.30%       30         sod       \$ 8100       1 unit(s)       2 hr. 1, \$975 to \$300       1: 0-15%       30         n       \$ 9720       1 unit(s)       3 hr. 1, \$1200 to \$390       1: 16-30%       31         n       \$ 7080       1 unit(s)       3 hr. 1, \$900 to \$325       1: 16-30%       31         n       \$ 7080       1 unit(s)       2 hr. 1, \$800 to \$100       1: 16-30%       31         n       \$ 7080       1 unit(s)       2 hr. 1, \$800 to \$160       1: 16-30%       31         n       \$ 7080       1 unit(s)       2 hr. 1, \$800 to \$160       1: 16-30%       31         n       \$ 32640       6 unit(s)       2 hr. 1, \$605 to \$125       1: 16-30%       32         n       \$ 32640       6 unit(s)       1 hr. 1, \$335 to \$165.\$165.\$140       1: 16-30%       32         ke LP       \$ 50880       1 unit(s)       2 hr. 1, \$603 to \$165.\$165.\$140       1: 16-30%       32         str       \$ 50880       10 unit(s)       \$ 10	4122 W. Dickens							Hermosa
ood     2 br. 1, \$925 to \$350     2: 16-30%       i.     \$ 8100     1 unit(s)     2 br. 1, \$975 to \$300     1: 0-15%     30       i.     \$ 9720     1 unit(s)     3 br. 1, \$1200 to \$390     1: 16-30%     30       in     \$ 6900     1 unit(s)     3 br. 1, \$900 to \$325     1: 16-30%     31       in     \$ 7080     1 unit(s)     2 br. 1, \$800 to \$210     1: 0-15%     31       in     \$ 7680     1 unit(s)     2 br. 1, \$800 to \$160     1: 0-15%     31       in     \$ 32640     6 unit(s)     1 br. 1, \$535 to \$125 and 1, \$550 to \$125     1: 0-15%     31       in     \$ 3480     1 unit(s)     1 br. 1, \$605 to \$165.16     1: 16-30%     32       in     \$ 50880     1 unit(s)     1 br. 1, \$673 to \$165.16     1: 16-30%     32       in     \$ 50880     1 unit(s)     3 br. 1, \$673 to \$165.43     1: 16-30%     32       in     \$ 50880     1 unit(s)     3 br. 1, \$673 to \$165.43     5: 16-30%     32       in     \$ 50880     1 unit(s)     3 br. 1, \$608 to \$168.30     5: 16-30%     32       in     \$ 50880     1 unit(s)     3 br. 1, \$608 to \$168.30     1: 0-15%     33       in     \$ 5088     1 unit(s)     3 br. 1, \$800 to \$105     1: 0-15%     33	Fregoso, Lilia	\$ 12600			09		30	22
\$ 9720       1 unit(s)       2 br: 1, \$975 to \$300       1: 0-15%       30         In       \$ 9720       1 unit(s)       3 br: 1, \$1200 to \$325       1: 16-30%       30         In       \$ 7080       1 unit(s)       3 br: 1, \$900 to \$325       1: 16-30%       31         In       \$ 7080       1 unit(s)       2 br: 1, \$800 to \$100       1: 16-30%       31         In       \$ 7680       1 unit(s)       2 br: 1, \$800 to \$100       1: 16-30%       31         In       \$ 32640       6 unit(s)       1 br: 1, \$635 to \$125 and 1, \$550 to \$125       1: 16-30%       31         In       \$ 32640       6 unit(s)       1 br: 1, \$635 to \$125       1: 16-30%       32         In       \$ 5080       1 unit(s)       1 br: 1, \$635 to \$165.810       1: 16-30%       32         In       \$ 5080       1 unit(s)       2 br: 1, \$673 to \$275       1: 16-30%       32         In       \$ 5080       1 unit(s)       3 bridios: 2, \$608 to \$165.810.40       1: 16-30%       32         In       \$ 5508       1 unit(s)       1 br: 1, \$800 to \$175       1: 16-30%       33         In       \$ 5508       1 unit(s)       3 br: 1, \$1,100 to \$601       1: 16-30%       33	3859 W. Wrightwood			۱	50			Logan Square
s       \$ 9720       1 unit(s)       3 br: 1, \$1200 to \$390       1: 16-30%       30         In       \$ 6900       1 unit(s)       3 br: 1, \$800 to \$10       1: 16-30%       31         In       \$ 7080       1 unit(s)       2 br: 1, \$800 to \$10       1: 16-30%       31         \$ 7080       1 unit(s)       2 br: 1, \$800 to \$160       1: 16-30%       31         \$ 32640       6 unit(s)       1 br: 1, \$535 to \$165.\$140       1: 16-30%       32         In       \$ 3480       1 unit(s)       1 br: 1, \$605 to \$165.\$140       1: 16-30%       32         KeLP       \$ 50880       1 unit(s)       2 br: 1, \$608 to \$168.308 and       1: 16-30%       32         In       \$ 50880       1 unit(s)       2 br: 1, \$673 to \$275       1: 16-30%       32         In       \$ 50880       1 unit(s)       3 br: 1, \$600 to \$168.308 and       5: 0-15%       32         In       \$ 55080       1 unit(s)       3 br: 1, \$800 to \$175       1: 0-15%       33         In       \$ 5608       1 unit(s)       3 br: 1, \$1100 to \$601       1: 16-30%       33	Hayda, Christine	\$ 8100	1 unit(s)		0(	1: 0-15%	30	22
s 9720       1 unit(s)       3 br: 1, \$1200 to \$390       1: 16-30%       30         In       \$ 6900       1 unit(s)       3 br: 1, \$900 to \$325       1: 16-30%       31         In       \$ 7080       1 unit(s)       2 br: 1, \$800 to \$160       1: 16-30%       31         \$ 7800       1 unit(s)       2 br: 1, \$800 to \$160       1: 0-15%       31         \$ 32640       6 unit(s)       1 br: 1, \$535 to \$125 and 1, \$550 to \$125       1: 16-30%       31         \$ 3480       1 unit(s)       1 br: 1, \$605 to \$275 and 3, \$705-615 to \$165-\$140       1: 16-30%       32         ke LP       \$ 50880       1 unit(s)       2 br: 1, \$673 to \$165-\$140       1: 16-30%       32         in       \$ 50880       1 unit(s)       2 br: 1, \$673 to \$165-\$135       1: 16-30%       32         in       \$ 50880       1 unit(s)       2 br: 1, \$673 to \$165-\$132       5: 16-30%       32         in       \$ 50880       1 unit(s)       3 br: 1, \$800 to \$165-432       5: 16-30%       33         in       \$ 50880       1 unit(s)       3 br: 1, \$800 to \$175       1: 10-15%       33         in       1 unit(s)       3 br: 1, \$1100 to \$601       1: 16-30%       33	2311 N. Harding							Logan Square
\$ 6900   unit(s)   3br: 1,\$900 to \$325   1: 16-30%   31    \$ 7080   1 unit(s)   2 br: 1,\$800 to \$100   1: 16-30%   31    \$ 7680   1 unit(s)   2 br: 1,\$800 to \$125 and 1,\$550 to \$125   5: 0-15%   31    \$ 32640   6 unit(s)   1 br: 1,\$535 to \$125 and 1,\$550 to \$125   5: 0-15%   31    \$ 3480   1 unit(s)   1 br: 1,\$605 to \$125   1: 16-30%   32    ke LP   \$ 50880   10 unit(s)   2 br: 1,\$673 to \$275   1: 16-30%   32    \$ \$ 7500   1 unit(s)   3 br: 1,\$800 to \$175   1: 0-15%   33    \$ 500   \$ 5988   1 unit(s)   3 br: 1,\$1,100 to \$601   1: 16-30%   33    \$ 500   \$ 5988   1 unit(s)   3 br: 1,\$1,100 to \$601   1: 16-30%   33    \$ 500   \$ 5988   1 unit(s)   3 br: 1,\$1,100 to \$601   1: 16-30%   33    \$ 500   \$ 5988   1 unit(s)   3 br: 1,\$1,100 to \$601   1: 16-30%   33    \$ 500   \$ 5988   1 unit(s)   3 br: 1,\$1,100 to \$601   1: 16-30%   33    \$ 500   \$ 5988   1 unit(s)   3 br: 1,\$1,100 to \$601   1: 16-30%   33    \$ 500   \$ 5988   1 unit(s)   3 br: 1,\$1,100 to \$601   1: 16-30%   33    \$ 500   \$ 5988   1 unit(s)   3 br: 1,\$1,100 to \$601   1: 16-30%   33    \$ 500   \$ 5988   1 unit(s)   3 br: 1,\$1,100 to \$601   1: 16-30%   33    \$ 500   \$ 5988   1 unit(s)   3 br: 1,\$1,100 to \$601   1: 16-30%   33    \$ 500   \$ 5988   1 unit(s)   3 br: 1,\$1,100 to \$601   1: 16-30%   33    \$ 500   \$ 5988   1 unit(s)   3 br: 1,\$1,100 to \$601   1: 16-30%   33    \$ 500   \$ 5988   1 unit(s)   3 br: 1,\$1,100 to \$601   1: 16-30%   33    \$ 500   \$ 5988   1 unit(s)   3 br: 1,\$1,100 to \$601   1: 16-30%   33    \$ 500   \$ 5988   1 unit(s)   3 br: 1,\$1,100 to \$601   1: 16-30%   33    \$ 500   \$ 5988   1 unit(s)   3 br: 1,\$1,100 to \$601   1: 16-30%   33    \$ 500   \$ 5988   1 unit(s)   3 br: 1,\$1,100 to \$601   1: 16-30%   33    \$ 500   \$ 5988   1 unit(s)   3 br: 1,\$1,100 to \$601   1: 16-30%   33    \$ 500   \$ 500   1 unit(s)   1 u	Mondragon, Joaquin	\$ 9720	1 unit(s)	br:	390	i	30	19
s 6900       1 unit(s)       3 br: 1, \$900 to \$325       1: 16-30%       31         n       \$ 7080       1 unit(s)       2 br: 1, \$800 to \$10       1: 16-30%       31         \$ 7680       1 unit(s)       2 br: 1, \$800 to \$125 and 1, \$550 to \$125       1: 0-15%       31         yn       \$ 32640       6 unit(s)       1 br: 1, \$605 to \$125 and 1, \$550 to \$125       5: 0-15%       31         yn       \$ 3480       1 unit(s)       1 br: 1, \$605 to \$125       1: 1 to -15%       32         ke LP       \$ 50880       1 unit(s)       2 br: 1, \$673 to \$275       1: 10-15%       32         int       \$ 7500       1 unit(s)       3tudios: 2, \$608 to \$168 308 and \$5: 0-15%       5: 0-15%       32         int       \$ 50880       10 unit(s)       3tudios: 2, \$608 to \$168 308 and \$6: 0-15%       5: 0-15%       32         int       \$ 7500       1 unit(s)       3br: 1, \$800 to \$175       1: 0-15%       33         int       \$ 5988       1 unit(s)       3br: 1, \$1,100 to \$601       1: 16-30%       33	2622 N. Mason							Belmont Cragin
In       \$ 7080       1 unit(s)       2 br: 1,\$800 to \$210       1: 16-30%       31         \$ 7680       1 unit(s)       2 br: 1,\$800 to \$160       1: 0-15%       31         \$ 32640       6 unit(s)       1 br: 1,\$535 to \$125 and 1,\$550 to \$125       5: 0-15%       31         \$ 3480       1 unit(s)       1 br: 1,\$395 to \$125       1: 16-30%       32         ke LP       \$ 50880       10 unit(s)       3tudios: 2,\$608 to \$168-308 and 8,\$775       1: 16-30%       32         \$ 50880       10 unit(s)       3tudios: 2,\$608 to \$168-308 and 8,\$732-740 to \$245-432       5: 0-15%       33         \$ 5088       1 unit(s)       1 br: 1,\$800 to \$175       1: 0-15%       33         \$ 509       \$ 5988       1 unit(s)       3 br: 1,\$1,100 to \$601       1: 16-30%       33	Lerma, Jose	\$ 6900			25		31	19
In the street         \$ 7080         1 unit(s)         2 br: 1,\$800 to \$160         1: 16-30%         31           \$ 7680         1 unit(s)         2 br: 1,\$800 to \$160         1: 0-15%         31           \$ 32640         6 unit(s)         1 br: 1,\$535 to \$125 and 1,\$550 to \$125         1: 16-30%         31           yn         \$ 32640         6 unit(s)         1 br: 1,\$605 to \$125 and 3.575 and 3.5705 and 3.57	4641 W. Parker							Belmont Cragin
\$ 7680       1 unit(s)       2 br: 1,\$800 to \$160       1: 0-15%       31         \$ 32640       6 unit(s)       1 br: 1,\$535 to \$125 and 1,\$550 to \$125       5: 0-15%       31         yn       \$ 3480       1 unit(s)       1 br: 1,\$673 to \$125       1: 16-30%       32         ke LP       \$ 50880       10 unit(s)       2 br: 1,\$673 to \$275       1: 16-30%       32         sint       \$ 7500       1 unit(s)       1 br: 1,\$800 to \$175       1: 16-30%       32         sint       3 5788       1 unit(s)       3 br: 1,\$1,100 to \$601       1: 16-30%       33	Lewandowski, Bogdan	\$ 7080	1 unit(s)		0		31	20
\$ 7680       1 unit(s)       2 br: 1,\$800 to \$160       1: 0-15%       31         \$ 32640       6 unit(s)       1 br: 1,\$535 to \$125 and 1,\$550 to \$125       5: 0-15%       31         yn       \$ 3480       1 unit(s)       1 br: 1,\$395 to \$125       1: 16-30%       32         ke LP       \$ 4776       1 unit(s)       2 br: 1,\$673 to \$275       1: 16-30%       32         sint       \$ 7500       1 unit(s)       2 br: 1,\$800 to \$175       1: 16-30%       32         sint       4       3 br: 1,\$1,100 to \$601       1: 16-30%       33	2429 N. Tripp							Hermosa
\$ 32640 6 unit(s) 1 br: 1, \$535 to \$125 and 1, \$550 to \$125 5: 0-15% 31  2 br: 1, \$605 to \$275 and 3, \$705-615 to \$165-\$140  yn \$ 3480 1 unit(s) 1 br: 1, \$395 to \$125  \$ \$ 4776 1 unit(s) 2 br: 1, \$673 to \$275	Perez, Pascual	\$ 7680	1 unit(s)		00		31	19
\$ 32640       6 unit(s)       1 br: 1, \$535 to \$125 and 1, \$550 to \$125       5: 0.15%       31         yn       \$ 3480       1 unit(s)       1 br: 1, \$605 to \$125       \$165-\$140       1: 16-30%       32         ke LP       \$ 3480       1 unit(s)       1 br: 1, \$673 to \$275       1: 0.15%       32         ke LP       \$ 50880       10 unit(s)       2 br: 1, \$673 to \$168-308 and \$5: 0.15%       2: 16-30%       32         in       \$ 7500       1 unit(s)       1 br: 1, \$800 to \$175       1: 0.15%       32         in       \$ 5988       1 unit(s)       3 br: 1, \$100 to \$601       1: 16-30%       33	2701 N. Laramie							Belmont Cragin
vn       \$ 3480       1 unit(s)       1 br: 1, \$605 to \$125 and 3.       1: 16-30%         ke LP       \$ 4776       1 unit(s)       2 br: 1, \$673 to \$275       1: 16-30%       32         ke LP       \$ 50880       10 unit(s)       3 tudios: 2, \$608 to \$168-308 and 8, \$732-740 to \$245-432       5: 16-30%       32         int       4       \$ 5988       1 unit(s)       1 br: 1, \$800 to \$175       1: 0-15%       33         500       \$ 5988       1 unit(s)       3 br: 1, \$1,100 to \$601       1: 16-30%       33	Salgado, Baldemar	\$ 32640			25 and 1, \$550 to \$125	l	31	20
yn       \$3,\$705-615 to \$165-\$140       1: 0-15%       32         ke       \$4776       1 unit(s)       \$2 br: 1,\$673 to \$275       1: 16-30%       32         ke LP       \$50880       10 unit(s)       \$7500       1 unit(s)       \$7500 to \$175       \$1 init(s)       \$1 br: 1,\$800 to \$175       1: 0-15%       33         500       \$5988       1 unit(s)       3 br: 1,\$1,100 to \$601       1: 16-30%       33	4300 W. Fullerton				75 and	1: 16-30%		Hermosa
rn         \$ 3480         1 unit(s)         1 br: 1, \$395 to \$125         1: 0-15%         32           ke LP         \$ 4776         1 unit(s)         2 br: 1, \$673 to \$275         1: 16-30%         32           ke LP         \$ 50880         10 unit(s)         3tudios: 2, \$608 to \$168-308 and 8, \$732-740 to \$245-432         5: 0-15%         32           3mt         1         3 br: 1, \$800 to \$175         1: 0-15%         33           500         \$ 5988         1 unit(s)         3 br: 1, \$1,100 to \$601         1: 16-30%         33				3, \$705-615 +	0 \$165-\$140			
ke LP       \$ 4776       1 unit(s)       2 br: 1, \$673 to \$275       1: 16-30%       32         ke LP       \$ 50880       10 unit(s)       3tudios: 2, \$608 to \$168-308 and 8, \$732-740 to \$245-432       5: 0-15%       32         th       \$ 7500       1 unit(s)       1 br: 1, \$800 to \$175       1: 0-15%       33         500       \$ 5988       1 unit(s)       3 br: 1, \$1,100 to \$601       1: 16-30%       33	Kotz-Fedorenko, Karyn	\$ 3480	1 unit(s)		25	l	32	5
ke LP       \$ 50880       10 unit(s)       2 br: 1, \$673 to \$275       1: 16-30%       32         ke LP       \$ 50880       10 unit(s)       3tudios: 2, \$608 to \$168-308 and 8, \$732-740 to \$245-432       5: 16-30%       32         sint       4       1 br: 1, \$800 to \$175       1: 0-15%       33         500       \$ 5988       1 unit(s)       3 br: 1, \$1,100 to \$601       1: 16-30%       33	1938 W. School St.		10 m					North Center
LP       \$ 50880       10 unit(s)       Studios: 2, \$608 to \$168-308 and 8, \$732-740 to \$245-432       5: 0-15% 32         \$ 7500       1 unit(s)       1 br: 1, \$800 to \$175       1: 0-15% 33         \$ 5988       1 unit(s)       3 br: 1, \$1,100 to \$601       1: 16-30% 33	Meza, Carlos & Judy	\$ 4776	1 unit(s)		75		32	22
LP       \$ 50880       10 unit(s)       Studios: 2, \$608 to \$168-308 and 8, \$732-740 to \$245-432       5: 0-15%       32         \$ 7500       1 unit(s)       1 br: 1, \$800 to \$175       1: 0-15%       33         3       \$ 5988       1 unit(s)       3 br: 1, \$1,100 to \$601       1: 16-30%       33	2328 W. McLean			***************************************				Logan Square
\$ 7500   unit(s)   1 br: 1, \$800 to \$175   1: 0-15%   33   3   3   3   3   3   3   3   3	Renaissance Saint Luke LP	\$ 50880	10 unit(s)		\$168-308 and		32	9
\$ 7500   1 unit(s)   1 br: 1, \$800 to \$175   1: 0-15%   33   33   33   34   35   35   35   35	1501 W. Belmont			8, \$732-74	0 to \$245-432			Lake View
3 \$ 5988   1 unit(s)   3 br: 1, \$1,100 to \$601   1: 16-30%   33	4043 N. Mozart, LLC	\$ 7500	1 unit(s)		75		33	91
\$ 5988 1 unit(s) 3 br: 1, \$1,100 to \$601 1: 16-30% 33	c/o ASAP Management							Irving Park
\$ 5988 1 unit(s) 3 br: 1, \$1,100 to \$601 1: 16-30% 33	4043-47 N. Mozart				The state of the s			
	Bass Realty 3, LLC-4500	\$ 5988	1 unit(s)		601		33	14
	4500-02 N. Sawyer				P II 111 - B WANNESTHING AND THE SECOND AND THE SECOND MALE SECOND AND THE SECOND			Albany Park

CHICAGO LOW-INCOME HOUSING TRUST FUND RENTAL SUBSIDY PROGRAM AS OF SEPTEMBER 30, 2010

	וביינס ס', צ	2					
Organization Address of Project	Amount of Annual	Total Nu	ımber ol Breakde	Number of Units Receiving Assistance and Breakdown of Subsidized Rents	Income	Ward	Community
•	Subsidy				Served		
Rodriguez, Victor & Evangelina	\$ 7200	1 unit(s)	3 br. 1	1, \$850 to \$250	1: 0-15%	33	16
3905 N. Whipple							Irving Park
Rose, Rachel	\$ 4200	1 unit(s)	2 br: 1	1, \$850 to \$500	1: 16-30%	33	16
3518 W. Cullom / 4301 N. Drake							Irving Park
Touzios, Theodoros & Jim	\$ 20880	3 unit(s)	1 br: 1	1, \$800 to \$200	1: 0-15%	33	16
2944-50 W. Cullom			2 br: 2	2, \$850 to \$200-\$360	2: 16-30%	%	Irving Park
Wald Management (Daniel Kattner)	\$ 6900	1 unit(s)	1 br: 1	1, \$750 to \$175	1: 0-15%	33	91
2516 W. Foster							Irving Park
Harper, Louise	\$ 12000	1 unit(s)	3 br: 1	1, \$1200 to \$200	1: 0-15%	34	75
1148 W. 111th Place							Morgan Park
Johnson, James	\$ 11760	1 unit(s)	4 br. ]	1, \$1,200 to \$220	1: 0-15%	34	49
10834 S. Wentworth							Roseland
Mercy Housing Lakefront	\$ 25776	10 unit(s)	SROs:	6, \$400 to \$189-\$60 and	6: 0-15%	34	49
11045 S. Wentworth				4, \$400 to \$281-\$189	4: 16-30%	%	Roseland
Castro, Maria	\$ 6120	1 unit(s)	2 br: 1	1, \$700 to \$190	1: 0-15%	35	21
2913 N. Kedzie							Avondale
Cortland Street, LLC	\$ 9360	1 unit(s)	2 br: 1	1, \$950 to \$170	1: 0-15%	35	22
c/o Checkmate Realty & Dev. , Inc.					***************************************		Logan Square
1908-14 N. Kimball /							
3400-08 W. Corfland							
Fregoso, Lilia	\$ 7548	2 unit(s)	1 br:	1, \$725 to \$396	2: 16-30%	35	22
3402-08 W. Lyndale			2 br: 1	1, \$850 to \$550			Logan Square
Humboldt Park United	\$ 22500	4 unit(s)	1 br:	3, \$550 to \$150	4: 0-15%	35	22
Methodist Church			3 br.	1, \$900 to \$225			Logan Square
2120-22 N. Mozart							
Ibarra, Lourdes	\$ 6168	1 unit(s)	2 br:	1, \$725 to \$211	1: 0-15%	35	21
2901 N. Dawson							Avondale
Janusz, Timothy W.	\$ 6060	1 unit(s)	1 br:	1, \$670 to \$165	1: 0-15%	35	22
2621 N. Fairfield		***************************************					Logan Square

CHICAGO LOW-INCOME HOUSING TRUST FUND RENTAL SUBSIDY PROGRAM AS OF SEPTEMBER 30, 2010

RENIAL SUBSIDY PROGRAM AS OF SEPTEMBER 30, 2010	JEMBER 3U,	0107					
Organization	Amount	Total No	ımber of I	Total Number of Units Receiving Assistance and	Income		Community
Address of Project	Annual Subsidy		Breakdov	Breakdown of Subsidized Rents	Level	Ward	Area
Macias, Roberto	\$ 7020	1 unit(s)	4 br: 1,	1, \$850 to \$265	1: 0-15%	35	22
3268 W. Fullerton							Logan Square
Nunez, Sandra & Francisco	\$ 12252	2 unit(s)	2 br: 2,	2, \$875-825 to \$353-326	2: 16-30%	32	21
2921 N. Dawson							Avondale
Perez, Idida	\$ 7175	1 unit(s)	3 br: 1,	1, \$795 to \$200	1: 0-15%	35	22
3707 W. Wrightwood							Logan Square
Zayas, Carlos	\$ 5196	1 unit(s)	2 br: 1,	1, \$675 to \$242	1: 0-15%	35	22
2749 N. Mozart							Logan Square
Hladka, Katerina	\$ 9360	1 unit(s)	2 br: 1,	1, \$950 to \$170	1: 0-15%	36	18
6952 W Diversey							Montclare
Barnes Real Estate	\$ 11820	1 unit(s)	4 br: 1,	1, \$1475 to \$490	1: 0-15%	37	25
5442 W. Augusta							Austin
City Investors LLC	09699\$	9 unit(s)	Studios:	3, \$650 to \$130	9: 0-15%	37	25
4846-56 W. North			1 br: 3,	3, \$775 to \$140			Austin
			2 br: 3,	\$875 to \$170			
Martinez, Charles	\$ 13560	1 unit(s)	4 br: 1,	1, \$1,350 to \$220	1: 0-15%	37	23
1413 N. Karlov		The state of the s					Humboldt Park
Martinez, Charles	\$ 12816	1 unit(s)	3 br: 1,	1, \$1,268 to \$200	1: 0-15%	37	23
4247 W. Hirsch		and the second s					Humboldt Park
MLC Properties	\$ 25320	4 unit(s)	1 br: 3,	\$650 to \$140	4: 0-15%	28	23
(4248-60 W Hirsch LLC)			2 br: 1,	\$750 to \$170			Humboldt Park
4248-60 W. Hirsch							
Pine Central L.P.	\$ 4212	1 unit(s)	1 br: 1,	1, \$626 to \$285	1: 16-30%	37	25
745 N. Central							Austin
Quiles, Jose J.	\$ 10800	1 unit(s)	3 br: 1,	1, \$1100 to \$200	1: 0-15%	37	23
4246 W. Kamerling							Humboldt Park
River Oaks Mgt (723 Central LLC)	\$ 25440	8 unit(s)	1 br: 8,	8, \$500-\$550 to \$270-285	8: 16-30%	37	25
723-25 N. Central							Austin

Organization Address of Project	of Annval	Total No	mber of Units Receiving Assista Breakdown of Subsidized Rents	Number of Units Receiving Assistance and Breakdown of Subsidized Rents	Level	Ward	Community
•	Subsidy				served		
Strickland, Mary	\$ 7020	1 unit(s)	1 br: 1, \$695 to \$110	110	1: 0-15%	37	25
5440 W. Huron							Austin
Ten Fold Partners	\$ 26160	4 unit(s)	1 br: 4, \$685 to \$140	140	4: 0-15%	37	25
5422-24 W. North /						··	Ausfin
1603-11 N. Lotus		***************************************					
Veal-Watts, Arkita	\$ 18720	2 unit(s)	2 br: 2, \$950 to \$170	170	2: 0-15%	37	23
4211-13 W. Cortez							Humboldt Park
Westside Development Corp LLC	\$ 18720	2 unit(s)	2 br: 2, \$950 to \$170	170	2: 0.15%	37	25
4957 W. Huron							Austin
YMCA of Metro Chicago	\$ 157643	59 unit(s)	SROs: 32, \$332 to	32, \$332 to \$220-\$145 and	59: 0-15%	37	25
501 N. Central			27, \$332 to \$50	\$50			Austin
Martinez, Nancy	\$ 9360	1 unit(s)	2 br: 1, \$950 to \$170	170		38	16
2126 S. California					1: 16-30%	%	Irving Park
Matos, Jose	\$ 14160	1 unit(s)	4 br: 1, \$1400 to \$220	\$220	1: 0-15%	38	18
7033 W. Wolfram							Montclare
Nelson, Betty	\$ 4500	1 unit(s)	2 br: 1, \$775 to \$400	400		38	15
4740 W. Grace					1: 16-30%	%	Portage Park
YMCA of Metro Chicago	\$ 115320	31 unit(s)	SROs: 8, \$465 to \$130 and	\$130 and	31: 0-15%	38	16
4251 W. Irving Park			23, \$465 to	23, \$465 to \$130-\$370			Irving Park
Barnes Real Estate	\$ 85500	8 unit(s)	2 br: 4, \$800-875 to \$0	to \$0	8: 0-15%	20	40
6062 S. Lafayette / 5161 S.			3 br: 4, \$900-1050 to \$0	0 to \$0			Washington Park
Michigan / 4463 S. Shields / 5717							
5. Frairle / 2310 5. Sacramento / 4340 S. Sandamon / 7248 S. Yale							
/ 223 N. Sacramento							
Danshir Property Mgt Inc	\$ 25608	4 unit(s)	1 br: 1, \$750 to \$-	1, \$750 to \$446 and 3, 750 to \$140	3: 0-15%	40	_
(Danshir LLC)					1: 16-30%	%	Rogers Park
1737 W. Devon		***************************************					
Garay, Lourdes	\$ 5160	1 unit(s)	1 br: 1, \$570 to \$140	140	1: 0-15%	40	2
1 1 1 1 1 1 1 1 1 1 1 1 1 1 1 1 1 1 1							14/0ct Did 20

Amount	3983	2010				
Organization Address of Project	of Annval Subsidy	Total No	total Number of Units Receiving Assistance and Breakdown of Subsidized Rents	Level Served	Ward	Community Area
H.O.M.E. 1537 W. Rosemont	\$ 10200	3 unit(s)	Studios: 3, \$1011 to \$610-\$830	3: 16-30%	40	77 Edgewater
Wang, Lan Xiang 1542 W. Thome	\$ 8652	1 unit(s)	3 br: 1, \$1100 to \$379	1: 0-15%	40	40
Wells Street Mgt (Loyola Avenue Investors LLC / Stephen Muller) 1331 W. Loyola	\$ 27900	5 unit(s)	Studios: 5, \$595 to \$130	5: 0-15%	40	1 Rogers Park
YMCA of Metro Chicago 30 W. Chicago	\$ 464428	110 unit(s)	SROs: 74, \$385-559 to \$160-288 and 36, \$465 to \$0-130	110: 0-15%	42	8 Near North Side
YMCA of Metro Chicago 3333 N. Marshfield	\$ 250220	83 unit(s)	SROs: 83, \$465-\$306 to \$268-\$0	83: 0-15%	44	6 Lake View
Mc Lenighan, Michael 5484 W. Higgins	0069 \$	1 unit(s)	Studios: 1, \$675 to \$100	1: 0-15%	45	11 Jefferson Park
4541 Sheridan Venture Ltd. (Derrig Mgt) 4541 N. Sheridan Rd.	\$ 89424	36 unit(s)	Studios: 33, \$550-650 to \$341-506 1 br: 3, \$685-795 to \$441-551	10: 0-15% 26: 16-30%	46	3 Uptown
Bomberg Property Management (NC1132 Wilson LLC)	\$ 49800	18 unit(s)	Studios: 18, \$460 to \$240	18: 0-15%	46	3 Uptown
Bomberg Properly Management (Wilson Windsor Partners LLC) 915-17 W. Wilson	\$ 173523	62 unit(s)	Studios: 31, \$515-570 to \$240-\$390 and 31, \$570-\$610 to \$275-\$395	31: 0-15% 31: 16-30%	46	3 Uptown
Circle Management Group, LLC (The Norman) 1325 W. Wilson	\$ 80004	31 unit(s)	SROs: 10, \$450-\$340 to \$191-\$224 Studios: 15, \$510-560 to \$185-428 and 1, \$560 to \$0-265 1 br: 5, \$715-720 to \$365-644	26: 0-15% 5: 16-30%	46	3 Uptown
Circle Mgt Group, LLC (The Hazelton, LLC) 851 W. Montrose	0096\$	2 unit(s)	SROs: 2, \$400 to \$0-265	2: 0-15%	46	3 Uptown

	Amount					
Organization Address of Project	Annyal	Total No	Total Number of Units Receiving Assistance and Breakdown of Subsidized Rents		Ward	Commonity
-	Subsidy			Served		The state of the s
Community Housing Partners XI LP	\$ 77292	14 unit(s)	Studios: 1, \$567 to \$306	5: 0-15%	6 46	3
927 W. Wilson			1 br: 4, \$704 to \$202-\$395	9: 16-30%	%(	Uptown
- LAMES			2 br: 6, \$800 to \$202-621			
			3 br: 2, \$864 to \$186-202 and			
			1, \$864 to \$544			
Community Housing Partners XI LP	\$ 31080	6 unit(s)	2 br: 4, \$800 to \$344-293 and	1: 0-15%	46	င
900 W. Windsor			2, \$800 to \$475-417	5: 16-30%	%(	Uptown
Community Housing Partners XI LP	\$ 21540	4 unit(s)	3 br. 2, \$864 to \$351-333 and	<del>~ 11</del>	46	3
4431 N. Clifton			2, \$864 to \$577-400	4: 16-30%	%(	Uptown
Cornerstone Community Outreach	\$ 93168	18 unit(s)	2 br. 7, \$600-730 to \$126-485	5: 0-15%	6 46	3
1311-15 W. Leland /			3 br: 11, \$730 to \$134-485	13: 16-30%	<b> </b> %0	Uptown
4654 N. Malden						
Friendly Towers c/o Jesus People USA	\$ 138180	51 unit(s)	SROs: 51, \$430 to \$309-\$120	51: 0-15%	5% 46	3
920 W. Wilson						Uptown
Mercy Housing Lakefront	\$ 56880	9 unit(s)	SROs: 7, \$500 to \$230-\$60	9: 0-15%	46	က
(The Malden)		•	1 br: 2, \$650 to \$238-\$189			Uptown
4727 N. Malden						
Ruth Shriman House	\$ 56666	15 unit(s)	1 br: 5, \$649 to \$230-\$340 and	15: 0-15%	5% 46	3
4040 N. Sheridan Rd.		The state of the s	10, \$605 to \$230-\$255	0: 16-30%	%(	Uptown
Shea, Tom	\$ 7020	1 unit(s)	2 br: 1, \$870 to \$285	1: 0-15%	46	က
831-33 W. Windsor		***************************************				Uptown
Sunnyside Kenmore Apartments	\$ 15692	3 unit(s)	1 br: 1, \$650 to \$233	1: 0-15%	46	က
(Community Hsg Partners XII, LP /			2 br: 2, \$799 to \$419-\$479	2: 16-30%	<b>)</b> %	Uptown
647 W. Susseids /						
4130 N. Kenmore						
The Lorali Building	\$ 174870	36 unit(s)	SROs: 8, \$620-495 to \$0-186 and	36: 0-15%	5% 46	3
1039 W. Lawrence			30, \$510 to \$130-265			Uptown

CHICAGO LOW-INCOME HOUSING TRUST FUND RENTAL SUBSIDY PROGRAM AS OF SEPTEMBER 30, 2010

NEWTON COUNTY AND A LEADER OC, 201	A MINISTER SO,	2					
Organization Address of Project	of Annual Subsidy	Total No	Total Number of Units Receiving Assistance and Breakdown of Subsidized Rents	PU	Income Level Served	Word	Community Area
Voice of the People 4431 N. Racine	\$ 18300	2 unit(s)	3 br: 2, \$1,050-1100 to \$200		2: 0-15%	46	3 Uptown
Voice of the People 4431 N. Racine	\$ 10200	1 unit(s)	3 br: 1, \$1,050 to \$200		1: 0-15%	46	3 Uptown
Voice of the People 4927 N. Kenmore	\$ 15120	1 unit(s)	5 br: 1, \$1500 to \$240		1: 0-15%	46	3 Uptown
Wolcott Real Property LLC	\$ 58740	15 unit(s)	1 br: 4, \$560-570 to \$100-350 and		5: 0-15%	46	3
(TWG Maryland LLC &			1, \$750 to \$170		10: 16-30%		Uptown
TWG Greenview LLC)			2 br: 5, \$550-655 to \$130-\$365 and				
825-45 W. Sunnyside /			3, \$712-815 to \$240-515				
820 W. Agatite			3 br: 2, \$655-890 to \$340-\$630				
Jones, Mark & Mary Ellen	\$ 9720	1 unit(s)	3 br: 1, \$1,200 to \$390			47	4
2433 W. Eastwood					1: 16-30%		Lincoln Square
5450 N Winthrop LLC (Art Moore)	\$ 6360	1 unit(s)	1 br: 1, \$745 to \$215		1: 0-15%	48	77
5450 N. Winthrop							Edgewater
Blanchard, Brian & Timothy	\$ 5496	1 unit(s)	Studios: 1, \$650 to \$192		1: 0-15%	48	
5/01 N. Sheridan Rd.							Edgewater
Bomberg Property Mgt	\$ 99168	20 unit(s)	SROs: 8, \$500 to \$217 and 12, \$500 to \$0	0\$0	20: 0-15%	48	7.7
(5240 N. Winthrop LLC) 5240 N. Winthrop							Edgewater
Cubic, Balmoral	\$ 4200	1 unit(s)	Studios: 1, \$650 to \$300		1: 16-30%	48	77
1016 W. Balmoral							Edgewater
Heartland Housing	\$ 146681	49 unit(s)	Studios: 37, \$491-550 to \$160-405		49: 16-30%	48	77
(Hollywood House L.P.) 5700 N. Sheridan Rd.			1 br: 12, \$631-811 to \$281-616				Edgewater
Holsten Real Estate Dev Corp	\$ 83220	34 unit(s)	Studios: 34, \$485-\$585 to \$285-\$365		34: 16-30%	48	77
(Kosemont Ltd. Partnership) 1061 W. Rosemont							Edgewater

Amount	Amount					
Organization Address of Project	of Annual Subsidy	Total Nu	Total Number of Units Receiving Assistance and Breakdown of Subsidized Rents	Income Level Served	Ward	Community
Hunter Properties (CAT.MY.TALPA, LLC)	\$ 26580	7 unit(s)	1 br: 6, \$750 to \$316-415 and 1, \$750 to \$523	7: 16-30%	48	77 Edgewater
1055 W. Catalpa Ivanovic, Alil 5750 N. Sharidan	\$ 65160	9 unit(s)	Studios: 5, \$650-680 to \$130-265	9: 0-15%	48	77
Mercy Housing Lakefront (Delmar Ltd Partnership)	\$ 106776	40 unit(s)		25: 0-15% 15: 16-30%	48	3 Uptown
MSS Enterprises 5326 N. Winthrop	\$ 136132	22 unit(s)	Studios: 15, \$715 to \$323-\$214 1 br: 7, \$925 to \$416-\$214	15: 0-15% 7: 16-30%	48	77 Edaewater
Popovic, Tomor & Roza	\$ 55008	11 unit(s)	sc: '		48	77
5730 N. Sheridan / 5949 N. Kenmore / 6128 N. Kenmore			1 br: 6, \$750 to \$191-446 and 1, \$750 to \$598	6: 16-30%		Edgewater
1614 Jonquil Terrace c/o Housing	\$ 31068	6 unit(s)	ļ	_	49	
Opportunities for Women 1614-22 W. Jonquil			2 br: 1, \$750 to \$100 3 br: 2, \$835 to \$335-\$230 and 2, \$835 to \$555-\$769	2: 16-30%	-	Rogers Park
7301 N. Sheridan LLC 7301 N. Sheridan	\$ 29280	4 unit(s)	1 br: 4, \$750 to \$140	4: 0-15%	49	1 Rogers Park
7363-83 N. Winchester LLC c/o John C O'Flaherty 7363-83 N. Winchester	\$ 29280	4 unit(s)	1 br: 4, \$750 to \$140-285	4: 0-15%	49	1 Rogers Park
A.M. Realty Group LLC 6748-50 N. Ashland	\$ 145320	29 unit(s)	Studios: 1, \$520 to \$140 1 br: 14, \$680-\$540 to \$140 and 14, \$680 -\$555 to \$495 -\$215	15: 0-15% 14: 16-30%	49	1 Rogers Park
Barker Development LLC c/o Barker, William 6912 N. Ashland	\$ 23760	4 unit(s)	Studios: 4, \$625 to \$130	4: 0-15%	49	1 Rogers Park

	(0)	0-01				
Organization	Amount	Total Mi	Total Number of Ilvite Bondisses Assessed	Income		
Address of Project	Annual		Breakdown of Subsidized Rents	Level	Ward	Area
	Subsidy			Served		
Barker Development LLC	\$ 6240	1 unit(s)	Studios: 1, \$650 to \$130	1: 0-15%	49	
c/o Barker, William 6822 N. Ashland				***************************************		Rogers Park
Broadmoor Apts, LP	\$ 84036	23 unit(s)	Studios: 9, \$482-545 to \$150-400	10: 0-15%	49	
7600 N. Bosworth			1 br: 9, \$508-725 to \$100-500	13: 16-30%		Rogers Park
			4,			)
			3 br: 1, \$733 to \$225	and the control of th		
Cagan Management (Lang, Reinhold)	\$ 24396	5 unit(s)	Studios: 2, \$550 to \$212-\$240 and	5: 0-15%	49	-
6815 N. Sheridan	•					Rogers Park
			1 br: 2, \$740-750 to \$140-\$242			
Cagan Realty	₩	2 unit(s)	2 br: 2, \$980 to \$170-252	1: 0-15%	49	
(1740-54 W North Shore LLC)				1: 16-30%		Rogers Park
1740-50 W. Northshore						5
CDCV 1456 Birchwood LLC	\$ 8736	1 unit(s)	2 br: 1, \$980 to \$252	1: 0-15%	49	
c/o CAF Management						Rogers Park
1456 W. Birchwood						5
Chicago Metro Hsg. Dev Corp	\$ 72480	7 unit(s)	1 br: 1, \$725 to \$245	3: 0-15%	49	
1700-08 W. Juneway Terrace			2 br: 1, \$900 to \$150	4: 16-30%		Rogers Park
			2,			
(a) (b) (c) (c) (c) (c) (c) (c) (c) (c) (c) (c			4 br: 3, \$1350 to \$220-\$440			
Chicago Metro. Hsg. Dev Corp	\$ 7200	1 unit(s)	3 br: 1, \$976 to \$376	1: 16-30%	46	
c/o Kass Management						Rogers Park
1714-24 W. Jonquil				·····		•
Council for Jewish Elderly	\$ 73200	20 unit(s)	1 br: 20, \$640 to \$335	10: 0-15%	49	
1221 W. Sherwin				10: 16-30%		Rogers Park
H.O.M.E.	\$ 73944	15 unit(s)	Studios: 1, \$490 to \$180	7: 0-15%	49	
7320 N. Sheridan Rd.			1 br: 9, \$543 to \$197-\$365	8: 16-30%		Rogers Park
			2 br: 5, \$922 to \$196-\$391			

Amount	- 33							
Organization	Of	Total No	mber of Un Bradedown	Total Number of Units Receiving Assistance and Breakflown of Subsidized Pents	Level		Ward	Community
500	Subsidy				Served			
KWA Holdings LLC	\$ 45960	5 unit(s)	1 br. 1,	1, \$850 to \$140	5: 0-15%	%2	49	
7417-27 N. Clark			2 br: 4,	, \$950 to \$170				Rogers Park
Ko, Mi Suk	\$ 37320	6 unit(s)	Studios: 3,	3, \$650 to \$130	6: 0-15%	2%	49	<b></b>
7725-29 N. Sheridan			1 br: 3,	\$750 to \$140-285				Rogers Park
Kopley Group XIV LLC	\$ 4500	1 unit(s)	Studios: 1,	1, \$690 to \$315	1: 16-	16-30%	49	<del></del>
6807 N. Sheridan								Rogers Park
MLC Properties	\$ 12000	1 unit(s)	3 br: 1, \$1	1, \$1200 to \$200	1: 0-15%	2%	49	Parent.
(Paulina Investment Group LLC)								Rogers Park
7009-15 N. Paulina /								
1652 W. Lunt								
Pedraza, Edgar	\$ 11940	2 unit(s)	2 br: 1, \$8	\$850 to \$340			49	
c/o Kass Management			3 br: 1, \$9	\$950 to \$505	2: 16-	16-30%		Rogers Park
7369-79 N. Damen								
Realty & Mortgage Co.	\$ 49380	10 unit(s)	Studios: 5,	, \$615 to \$185 to \$208	5: 0-15%	2%	49	49
(Vranas Family Partnership LLC)			1 br: 5,	5, \$745 to \$191-\$426	5: 16-	16-30%		Rogers Park
6758 N. Sheridan								
Reba Place Fellowship	\$ 19080	3 unit(s)	Studios: 1,	1, \$550 to \$130	3: 0-15%	2%	49	<del></del>
c/o Reunion Property Mgf			1 br: 2,	, \$725 to \$140				Rogers Park
1528 W. Pratt								***************************************
RESolutions LLC (1063 & 1101	\$ 110220	18 unit(s)	Studios: 1	11, \$600 to \$130-265 and	18: 0-	0-15%	49	_
Columbia Apts LLC)				6, \$600 to \$0-265				Rogers Park
1063 & 1101 W Columbia			1 br: 1	1, \$700 to \$285				
Stolyarov, Dennis	\$ 4320	1 unit(s)	Studios: 1	1, \$640 to \$280	1: 16-	16-30%	49	
(Land Trust # 3336)								Rogers Park
1421 W. Farwell		AND						
Tiriteu, Catita	\$ 29280	4 unit(s)	1 br: 4	4, \$750 to \$140-285	4: 0-15%	2%	49	
7600 N. Sheridan								Rogers Park
W. W. Limited Partnership	\$ 107376	39 unit(s)	:50	33, \$490 to \$170-\$420		0.15%	46	
6928 N. Wayne			1 br: 6	6, \$590 to \$236-450	18: 16	16-30%		Rogers Park

CHICAGO LOW-INCOME HOUSING TRUST FUND RENTAL SUBSIDY PROGRAM AS OF SEPTEMBER 30, 2010

Organization Address of Project	Amount of Annual Subsidy	Total No	mber of Uni Breakdown	otal Number of Units Receiving Assistance and Breakdown of Subsidized Rents	<u> </u>	Hoome Level Served	Ward	Community
Wells Street Mgt (Stephen Muller) 1546 W. Jonquil Terrace	\$ 48600	9 unit(s)	Studios: 6, 1 br: 3, 3	Studios: 6, \$550 to \$130	9: 0	9: 0-15%	49	1 Rogers Park
Guliani, Rajinder K. 6500-06 N. Leavitt / 2204 W. Arthur	\$ 7320	1 unit(s)	1 br: 1, \$7;	1 br: 1, \$750 to \$140-285	 0	0-15%	50	2 West Ridge
Marsh, Walter 2014-24 W. Arthur & 7333 N Ridge	\$ 10560	2 unit(s)	1 br: 2, \$7	2, \$770-\$600 to \$330-\$160	2: 0	0-15%	50	2 West Ridge
Ravenswood Partnership of Illinois LP 1818 W. Peterson	\$ 203820	34 unif(s)	1 br. 28, \$. 4, \$6 2 br. 2, \$9	28, \$785 to \$285 and 4, \$695 to \$191-\$343 2, \$975 to \$340	16:	16: 0-15% 18: 16-30%	50	2 West Ridge
Weisberger, William 6307-09 N. Mozart	\$ 13032	2 unit(s)	2 br: 2, \$9:	2, \$950 to \$407	2: 1	16-30%	50	2 West Ridae
West Ridge Senior Partners, LP 6142 N. California	\$ 90408	15 unit(s)	1 br: 7, \$7, 6, \$7 2 br: 2, \$9	7, \$740 to \$168 and 6, \$713-723 to \$313 2, \$923 to \$368	7: 0	0-15% 16-30%	50	2 West Ridge
Wilmette Real Estate & Management 6234-36 N. Hoyne	\$ 10980	2 unit(s)	1 br: 1, \$6 2 br: 1, \$8	1, \$677 to \$274 1, \$860 to \$348	2: 1	16-30%	50	2 West Ridge
Wilmette Real Estate & Mgt (Cameel Halim) 6200 N. Hoyne	\$ 81000	7 unit(s)	1 br: 3, \$7; 2 br: 4, \$9	3, \$735 to \$140-285 4, \$925 to \$170-340	6: 0	0-15% 16-30%	50	2 West Ridge

# Department of Community Development TROUBLED BUILDINGS INITIATIVE I (Multifamily) January 1 - September 30, 2010

Ougraph First	4		Number of			Units	Units by Income Level	ne Level		
Counted	TBI Status	Primary Address	Residential Units	Ward	0-15% 16-30%	31-50%	21-60%	61-80%	81-100%	101+%
2010,1	Recovered	6238-44 S. Western	24	15		24				
1,0102	Recovered	2659-71 E. 78th St.	13	7		13				
2010,1	Under Receivership	3351-57 W. Ohio	15	27		15				
2010,1	Under Receivership	7314-22 N. Winchester	20	49		20				
2010,1	Under Receivership	5027-29 N. Harding	13	39		13				
2010,1	Under Receivership	920 W. Collum	9	46		9				
1,0102	Under Receivership	2207-2213 E. 75th St.	24			24				
2010,1	Under Receivership	6555 S. St. Lawrence/600-12 E. Marquette	15	20		15				
2010,1	Under Receivership	4047 W. Jackson	13	28		13				÷
20102	Recovered	7749-53 S. Kingston Ave.	8	7		8				
2010,2	Rehab in Process	3731-35 N. Kimball/3727-33 N. Elston	20	32		20				
20102	Under Receivership	6016-18 S. Prairie Ave	8	20		8				
20102	Rehab in Process	820-26 W. Cuyler	37	46		37				
2010,2	Recovered	6972-78 N. Sheridan	09	46		99				
2010,2	Under Receivership	5721-23 S. Prairie	8	20		8				
20102	Under Receivership	2852-54 N. Kedzie	18	32		18				
20102	Under Receivership	5720-22 S. Michigan	9	20		9				
2010,2	Under Receivership	1355-57 N. Homan/3357-59 W. Hirsch	16	26		16				
2010,3	Recovered	7600 S. Prairie Ave./221-23 E. 76th St.	6	9		6				
2010,3	Rehab in Process	5613-15 S. Prairie	47	3		47				
2010,3	Recovered	6920-24 S. Crandon Ave.	65	5		65				
2010,3	Under Receivership	6201-03 S. King/ 409-11 E. 62nd	12	20		12				
2010,3	Under Receivership	4343-45 S. Michigan	9	3		9				
2010,3	Under Receivership	3832-36 N. Sheffield	105	44		105				
2010,3	Under Receivership	2103-2123 W. Berwyn	20	40		20				
2010,3	Under Receivership	9-11 N. Waller	6	29		9				
		TOTAL	L 594		-	594	-	-	-	•

# Department of Community Development TROUBLED CONDOMINIUMS INITIATIVE

January 1 - September 30, 2010

Driman, Address	Ward	Number of
rilliary Address	y ard	Residential Units
4914 N. Spaulding	39	7
3550 W. Franklin	28	17
6236 S. King Drive	20	36
4750-58 S. Calumet	3	21
7515 N. Seeley	46	
7956-58 S. St. Lawrence	9	12
6157-59 S. Washtenaw	15	15
1448 E. 67th Place	5	9
6016 S. Prairie	20	æ
4412 S. Prairie	3	9
6857-59 S. King/400 E. 69th St	20	6
3714-16 W. Wrightwood	35	12
	TOTAL	160

### NEW HOMES FOR CHICAGO AND CITY LOTS FOR CITY LIVING Department of Community Development

Developments Approved January 1 - September 30, 2010

		_		
	101+	%	,	'
	81-	100%	15	15
e Level	-19	80% 80%	a a	·
/ Incom	51-	%09	,	,
Units by Income Level	31-	20%	1	-
	0-   16-   31-   51-   61-   81-   101+	15% 30% 50%	,	,
	Ö	15%	,	ļ
	Totai	Units	15	15
	Value of Land	Write Down	6666681\$	139 999 15
	A	Primary Project Address W	.:. 6341, 6200, 6041, 6001, Ave.: 6033 . Ave.: 1655	TOTAL
		Developer	Chicago Area Developers, Inc.	
	Development	Name	Englewood Estates	
	Quarter	rogram Approved	2nd	
		Program	New Homes for Chicago	

# Department of Community Development TIF NIP SINGLE-FAMILY PROGRAM ACTIVITY

January 1 - June 30, 2010

1	Amount of TIE Europe	Number			Units	Units by Income Level	Level		
	Simon of the collection	of Units	0-15%	16-30%	31-50%	21-60%	%08-19	81-100%	101+%
Austin Commercial	\$ 239,211	22	3	_	6	0	5	2	2
Division-Homan	\$ 228,209	30	0	0	<del></del>	_	0	_	0
Englewood	\$ 1,338,452	120	2	14	33	9	27	13	0
South Chicago	-	_	0	0	0	0	0	0	0
Chicago/Central Prk	\$ 11,500	_	0	0	0	0	1	0	0
Central West	\$ 58,731	7	0	5	0	0	2	0	0
Lawrence-Kedzie	\$ 100,241	12	7	0	0	0	2	3	0
Roosevelt-Homan		_	0	0	0	0	0	0	0
119th/l-57		•	0	0	0	0	0	0	0
119th-Halsted		-	0	0	0	0	0	0	0
Midwest	\$ 64,778	7	2	0	2	1	0	2	0
Woodlawn	\$ 57,500	4	1	1	2	0	0	0	0
47th/Halsted	\$ 11,500	1	0	0	0	0	1	0	0
Harrison-Central	\$ 364,435	31	1	3	11	4	8	4	0
TOTAL \$	\$ 2,474,557	235	13	23	46	12	41	23	1



### HISTORIC CHICAGO BUNGALOW INITIATIVE

### Benefits Received October 1, 2000 to September 30, 2010 Program inception date: October 1, 2000

INDICATOR	NUMBER	DOLLARS EXPENDED	INCOME LEVELS SERVED (4.15%, 16.30%, 31-50%, 51-60%, 61-80%, 81-120%,
Certifications/Marketing Bungalows-2010 (3rd Qtr.)			
Requests for information/general information pieces mailed*	52		
Certification of existing owners ((3rd Qtr,)	41		
Certification for new bungatow buyers (3rd Qtr.)	0		
# of new Members Approved for Vouchers (3rd Qtr,)	0		
# of new Members Approved for DOE Grant (G1) ((3rd Qtr.)	2		
# of new Members Approved for ICECF Grant (G2) (3rd Qtr,)	3		
# of new members approved for IHDA Grant (3rd Qtr,)	0		
# of new members approved for ICECF Model Blk Grant (3rd Qtr.)	5		
# of new members approved for CHES Pilot Program (3rd Qtr,)	0		
u $f$ : $u$	0 home equity	\$0 home equity	
# 01 nousenoids wito access park toats for fendo work. (Sita Qui,)	0 refinance	\$0 refinance	
Subtotal:	0	0\$	
Benefit Activity Oct. 01, 2000 to Sept. 30, 2010***			
Requests for informational pekgs sent by mail from Oct. 1, 2000 to Sept. 30, 2010*	25742.		
Bungalow Members			
# of households who utilized their own resources for rehab	3100	\$14,242,912	
# of households received appliance vouchers	2103	\$3,186,800	
# of households received People Energy (G1) grant dollars	1881	\$2,662,025	
# of households received ICECF (G2) grant dollars	1001	\$1,829,279	
# of households received ICECF Model Block dollars	63	\$728,751	
# of households received DCEO grant (2009 New Funds)	51	\$343,104	
# of households received CHES Pilot Grants (2009 new funds)	63	\$150,000	
# of households received IHDA grant matching dollars	641	\$2,327,007	
Bungalow Purchase-Oct. 01, 2000 to September 30 2010			
# of bungalows purchased with a City Mortgage Ln/Tax Smart	171	\$22,358,432	2
# of bungalows purchased with a non-City Mortgage/Tax Smart-participating bungalow lender loan	166	\$39,543,455	5
# of loans for bungalow purchase in process	0	<b>6</b>	80
Actual # of households served, taking into account multiple benefits***	5677		

<sup>\*</sup> In order to avoid double counting, this represents original requests as opposed to second or third calls.

\*\* Data from Chicago Architecture Foundation.

\*\*\* Due to processing time, this dollar amount is less than the households receiving benefits.

\*\*\*info provided as of 1ST qtr 2005

### Department of Community Development Neighborhood Lending Program January 1 - September 30, 2010

Quarter Counted	Primary Address	Lo	an Amount	# of Units	Ward
2010,1	4938 S Seeley	\$	162,000	2	16
2010,1	8213 S. Wood	\$	13,384	. 1	18
2010,1	6835 South Cornell Ave Unit 1N	\$	209,900	1	5
2010,1	7013 S. Prairie	\$	52,000	1	6
2010,1	6002 S. Sangamon	\$	97,200	3	16
2010,1 2010,1	5123 S. Richmond 3036 North Gresham Ave	<u>\$</u> \$	20,060 268,391	2 2	14 35
2010,1	1404 N. Harding	\$	20,740	2	30
2010,1	17 W 35th Street BC2-301	\$	20,275	1	3
2010,1	222 N. Leamington Ave.	\$	58,319	2	28
2010,1	7309 S Talman	\$	142,300	1	18
2010,1	6028 S. Campbell	\$	20,740	1	15
2010,1	3826 W. 84th St.	\$	104,586		18
2010,1	639 East 101st Place	\$	154,922	1	9 29
2010,1 2010,1	1618 North Central   8152 South Kingston	\$ \$	66,000 44,381	1	7
2010,1	6214 South Troy	\$	18,700	2	15
2010,1	7355 S Fairfield Ave	<u> </u>	241,682	<del></del>	18
2010,1	7200 S Richmond	\$	22,933	. 1	18
2010,1	5716 W Grace	\$	229,372	1	38
2010,1	4843 S Prairie Ave Unit GN	\$	160,300	1	3
2010,1	516 E 41st Street	. \$	272,679	2	4 9
2010,1 2010,1	10743 South Wabash Ave 12605 South State Street	\$ \$	114,400	2 1	9
2010,1	13109 S Muskegon	\$	32,565 23,200	1	10
2010,1	4938 S Seeley	\$	162,000	i	16
2010,1	5649 S Artesian St	\$	205,206	1	16
2010,1	6622 S. Oakley	\$	105,300	1	15
2010,1	4628 S Harding	\$	35,700	2	14
2010,1	6005 S Kostner	\$	25,840	1	13
2010,1 2010,1	3604 W 69th Place 10029 S. May St	\$	11,900	1 1	13 34
2010,1	1152 N Cleveland #12-105	\$	29,700	1	27
2010,1	7948 South LaSalle Street	\$	156,270	1	17
2010,1	11536 South Ada Street	\$	25,030	i	34
2010,1	7132 S. Hermitage Ave.	\$	89,000	1	17
2010,1	7300 S. Eberhart Ave	\$	50,000	1	6
2010,1	58 W. 73rd st.	\$	22,168	2	6
2010,1 2010,1	3227 W Flournoy 7613 South Champlain Ave	\$ \$	31,200	1	24 6
2010,1	1452 South Pulaski	\$	139,000 26,043	2	24
2010,1	4212 W Roscoe	\$	40,800	2	30
2010,1	6400 North Ridge, # 406	\$	149,115	1	50
2010,1	7300 S. Eberhart Ave	\$	14,852	1	6
2010,1	11403 S Ada	\$	9,800	1	34
2010,1	6148 S. University	\$	518,000	3	20
2010,1	11721 South LaSalle	\$	177,400		34
2010,1 2010,1	6357 South Albany Avenue 1265 W. 73rd St.	\$	136,900 121,513	1	15 17
2010,1	7418 S. Sangamon	\$	46,267	1	17
2010,1	4433 W. Van Buren	\$	77,487	2	24
2010,1	10547 S Avenue M	\$	24,552	7	10
2010,1	4431 S. Maplewood	\$	19,500	1	12
2010,1	7544 S. May	\$	162,196	1	17
2010,2	5112 S. Lamon Ave.	\$	26,350	1	23
2010,2	6218 S. Kilpatrick 1748 W Granville Ave Unit 3B	\$	17,250	1	13 40
2010,2 2010,2	7444 S. Normal	\$	20,830 51,724	1	17
2010,2	7300 S. Eberhart Ave	\$	234,906	1	6
2010,2	5515 W Cullom	\$	14,755	i	38
2010,2	10927 Avenue N	\$	26,180	1	10
2010,2	8304 South Baltimore	\$	141,700	2	10
2010,2	8245 S. Elizabeth	\$	97,900	1	21
2010,2	1720 N. Kedzie	\$	28,000		26
	3840 W. 56th Street	\$	25,500	1	13
2010,2			20 500	2 1	6
2010,2 2010,2 2010,2	101 W. 74th Street 8054 South Saginaw	\$	20,500 25,578	2	6

### Department of Community Development Neighborhood Lending Program January 1 - September 30, 2010

Quarter Counted	Primary Address	Loan Amount	# of Units	Ward
2010,2	4346 N Spaulding #1S	\$ 9,500	1	33
2010,2	13235 S Avenue M	\$ 22,140	1 1	10
2010,2	4732 S. Langley	\$ 239,000	1 1	4
2010,2	4732 N. Langley	\$ 40,000	1 1	4
2010,2	825 EAST 47TH Place	\$ 184,073	1 1	<u>4</u> 6
2010,2	7342 S Rhodes	\$ 32,900 \$ 26,350	2	18
2010,2 2010,2	7637 S Seeley 3217 West Walnut Street	\$ 27,256	2	28
2010,2	3217 West Walnut Street	\$ 22,080	2	28
2010,2	13229 S Brandon	\$ 11,900	1 1	10
2010,2	3753 W Marquette Road	\$ 23,460	<del>                                     </del>	13
2010,2	7442 N Hermitage #1K	\$ 20,047	1 1	49
2010,2	4820 W. Roscoe St.	\$ 36,890	2	38
2010,2	116 N California	\$ 16,440	2	2
2010,2	4825 S Justine	\$ 211,490	2	20
2010,2	11536 South Ada Street	\$ 53,369	1	34
2010,2	6121 S Woodlawn #1	\$ 14,000	1	20
2010,2	8229 S. Rhodes	\$ 142,000	1	6
2010,2	8229 S. Rhodes	\$ 34,500	1	6
2010,2	6831 S. Tripp Ave.	\$ 26,520	1	13
2010,2	10516 S Rhodes Avenue	\$ 140,336	1	9
2010,2	3817 W 60th Street	\$ 25,500	1	13
2010,2	2955 N Lowell	\$ 34,000	1	31
2010,2	2945 East 97th Street	\$ 100,112	1 1	10
2010,2	5526 S Karlov	\$ 28,645	1	13
2010,2	6400 N Ridge #206	\$ 25,925	1	50
2010,2	5536 W Parker	\$ 153,600	1 1	30
2010,2	4532 W. Deming Place	\$ 22,100	2	31 37
2010,2	2130 N Lockwood	\$ 23,400	2	2
2010,2	2401 West Lexington, unit 2	\$ 167,000	1 1	22
2010,2	2735 S. Kildare	\$ 9,000 \$ 225,700	+ +	. 22
2010,2	6659 South Ellis Ave	\$ 225,700 \$ 31,000	<u> </u>	4
2010,2	4120 S Drexel #3A 7706 S Winchester	\$ 27,710	<del>                                     </del>	18
2010,2 2010,2	10705 South Green Street	\$ 130,800	1	34
2010,2	5421 S. Christiana	\$ 17,550	<del>                                     </del>	14
2010,2	3735 S. Lake Park Ave Apt 15	\$ 48,450		4
2010,2	9342 S Cregier Ave.	\$ 160,100	<del>  i  </del>	8
2010,2	7453 N Sheridan #1C	\$ 11,500	<del>                                     </del>	49
2010,2	562 N. Aldine	\$ 156,200	1 1	44
2010,2	4724 S. Lavergne	\$ 26,235	i	23
2010,2	1637 W Granville #3	\$ 36,550	7	40
2010,2	327 N Mason Avenue	\$ 43,659	3	29
2010,2	10124 S. Sangamon	\$ 24,000	1	34
2010,2	1527 N Lawler	\$ 14,500	1	37
2010,2	3229 S. Kedvale	\$ 19,550	1	22
2010,2	11603 S Throop	\$ 60,401	1	34
2010,2	9611 S. Charles St.	\$ 249,550	1	19
2010,2	8205 S. May St.	\$ 182,470	2	21
2010,2	1061 North Spaulding Avenue	\$ 319,800	1	26
2010,2	5429 West lowa	\$ 221,706	2	37
2010,2	4859 S LeClaire	\$ 32,200	1	23
010,2	2658 W Rascher #201	\$ 18,683	1	40_
2010,2	3628 N Olcott	\$ 21,000	1 1	36
010,2	9611 South Prairie Ave	\$ 127,000	]	6
010,2	5657 S California	\$ 68,120	1	16
2010,2	10036 South Charles	\$ 196,155	1 1	19
2010,2	10847 S Green Bay Avenue	\$ 20,740	1 1	10
2010,2	3325 W 66th Place	\$ 17,000	1	15
2010,2	2549 N Laramie #1E	\$ 13,000	1	31 29
2010,2	1724 N Moody	\$ 32,640	1	3
2010,2	454 East Bowen	\$ 324,000	3	14
010,2	5808 S. Sacramento	\$ 22,950	2	13
2010,2	4041 W 82nd Place	\$ 26,350	1	37
010,2	2226 N Mason	\$ 27,400 \$ 34,974	1 1	23
010,2 010,2	4753 S Kilpatrick 5355 S Spaulding	\$ 7,000		14

### Department of Community Development Neighborhood Lending Program January 1 - September 30, 2010

Quarter Counted	Primary Address	Lo	an Amount	# of Units	Ward
2010,2	7238 S Lawndale	\$	22,100	1	13
2010,2	6154 S Maplewood	\$	19,335	1	15
2010,2	8909 S May Street	\$	19,000	1	21
2010,3	4351 West Adams Street	\$	69,446	2	28
2010,3	5926 S. Washtenaw	\$	12,750	1	16
2010,3	7706 S. Throop	- \$	43,109	2	17
2010,3	3514 West Arthington	\$	175,000	1	24
2010,3	3850 W. 63rd Place	\$	18,105	1	13
2010,3	6148 S. Whipple	\$	15,750	2	15
2010,3	7119 S. Millard	\$	20,550	1	13
2010,3	13525 S. Buffalo	\$	13,770	1	10
2010,3	44 E 102nd Street	\$	12,300	1	9
2010,3	2116 North Menard	\$	33,911	2	29
2010,3	2131 N. Menard Ave	\$	18,000	2	29
2010,3	3531 N. Osceola Ave	\$	25,840	2	36
2010,3	7611 S. Martin L. King Dr.	\$	23,354	3	6
2010,3	7968 S. Kildare	\$	26,911	1	13
2010,3	3613 W 61st ST	\$	110,245	1	13
2010,3	4440 West Van Buren	\$	31,408	2	24
2010,3	9975 South Winston	\$	116,000	1	21
2010,3	352 E. 46th Street A1/2	\$	128,804	1	
2010,3	3307 W 65th Street	5	19,890	1	15
2010,3	1144 North Latrobe	\$	121,000	1	37
2010,3	3905 W 64th Street	\$	18,500	1	13
2010,3	5200 S Drexel #1W	\$	20,400	1	5
2010,3	9139 South Lowe	\$	30,766	1	21
2010,3	1457 North Hamlin	\$	146,800	1	26
2010,3	4143 S. Wabash Ave	\$	25,500	1	3
2010,3	2730 West Monroe	\$	13,283	2	2
2010,3	308 West 104th Street	\$	25,251	1	34
2010,3	5131 S. Artesian	\$	101,768	1	14
2010,3	10322 South Union Ave	\$	155,293	1	34
2010,3	1031 South Mayfield	\$	168,700	Ť	29
2010,3	8636 South Ada Street	\$	155,000	1	21
2010,3	7610 South Artesian	\$	161,895	1	18

Chicago Neighborhood Stabilization Program Activity January 1 - September 30, 2010

		****				Date	Date	
Adroses	Number	Accession Price	Redevelopment	A Arian	Ward	Acquisition	Transferred	2000
534 NI Avers Avenue		\$44.350	200	Humboldt Book	270	2/20/2010	O Developei	Pevelopei
1540 C Dealer Assessed	7 0	000 000	4005 000	TISHIBOTAL FAIR	/7	3/30/2010	0100,10,0	0
7014 S Kimbark Avenue	7	453,000	_	North Lawragie	47 Y	3/31/2010	9/21/2010	breaking Ground
3551 W Douglas Boulevard	,	\$13.145	\$267 132	North Lawndale	24	3/18/2010	4/30/2010	Breaking Ground
5006 W Concord Place	2	\$49,900	_	Austin	37	3/1/2010	2.2 (2.2 (	
7719 S Ada Street	2	\$24,750		Auburn Gresham	17	3/1/2010		
3339 W LeMoyne Street	2	\$41,906		Humboldt Park	26	2/25/2010		
7140 S Woodlawn Avenue	_	\$20,790		Greater Grand Crossing	5	2/25/2010		
7801 S Aberdeen Street		\$20,000		Auburn Gresham	17	2/19/2010	8/30/2010	New Pisgah
6354 S Rockwell Street	_	\$21,780	\$174,500	Chicago Lawn	15	2/19/2010	7/19/2010	KLY Development
3359 W Wolnut Street	٥	059 1/23	4269 000	Fact Carfield Park	78	2/10/2010	0106/26/7	Community Male
1641 N Lamon Avenue	1 4	\$138,600	$\overline{}$	Austin	37	2/18/2010	0107/17/5	
7914 S Carpenter Street	4	\$75,500		Auburn Gresham	17	2/16/2010		
3252 E 91st Street	3	\$15,000		South Chicago	10	2/11/2010		
7728 S Ridgeland Aveue	2	\$67,218		South Shore	8	2/10/2010		
6323 S Ingleside Avenue	3	\$74,500		Woodlawn	20	2/10/2010		
7631 S Cregier Avenue	_	\$19,800		South Shore	8	2/2/2010		
4066 S Lake Park Avenue	1	\$133,500	\$128,403	Oakland	4	2/2/2010	4/30/2010	Breaking Ground
3818 W Ohio Street	3	\$59,400	and the second s	Humboldt Park	17	2/2/2010		
3430 W Fulton Avenue	3	\$21,299		East Garfield Park	28	1/27/2010		
29 W 108th Street	<b>,</b>	\$14,850		Roseland	34	1/19/2010		
5546 W Quincy Street	2	\$43,000		Austin	29	1/6/2010		
6324 S Campbell Avenue*	_		\$180,527	Chicago Lawn	15	10/23/2009	12/30/2009	KLY Development
7622 S Creiger Avenue*	_		\$191,836	South Shore	8	6/23/2006	12/30/2009	Genesis Hsg. Dev. Corp.
6614 S Campbell Avenue*	_		\$131,769	Chicago Lawn	15	6/21/2006	12/30/2009	KLY Development
6405 S Rockwell Street*			\$199,267	Chicago Lawn	15	9/21/2009	12/30/2009	KLY Development
6351 S Campbell Avenue*	2		\$349,187	Chicago Lawn	15	10/29/2009	12/30/2009	KLY Development
1 1 1 1 1 1 1 1 1 1 1 1 1 1 1 1 1 1 1	c	4	0104		Ċ	01007	0.00,00,7	Community Male
3507 W Hirsch Street	7 -	\$15,300	9310,174	Himboldt Park	96	4/13/2010	0/30/7010	cmpowerment rrolect
6408 S Tolman Avenue		\$73,833		Chicago lawn	15	6/21/2010		
6428 S Ingleside Avenue	· (c;	\$89,100		Woodlawn	2 2	4/29/2010		
7525 S Ridaeland Avenue	2	\$12,179		South Shore	8	6/21/2010		
7734 S Aberdeen Street	_	\$24,750		Auburn Gresham	17	5/21/2010		
7804 S Green Street	2	\$71,230	\$140,000	\$140,000 Auburn Gresham	17	4/12/2010	8/30/2010	New Pisgah
11612 S Elizabeth Avenue		\$54,450		West Pullman	34	5/26/2010		

### Chicago Neighborhood Stabilization Program Activity January 1 - September 30, 2010

	Number		Redevelopment			Date	Date	
Address	of units	Acquisition Price	Cost	Community Area	Ward	Closed	to Developer	Developer
5141 W Concord Place			\$196,835 Austin	Austin	37	12/23/2009	4/14/2010	KLY Development
6433 S Talman Avenue	0		4155 083	\$155 083 Chirago Laura	15	11.7000	0000/21/7	Vesta Property
A501 S Arterior Assessed	2		61777	Cilicago Lawii	2	11/20/2009	6007/01/0	Development
OCCI S ATTESIGN AVENUE	7		\$1/3,438	31/3,438 Chicago Lawn	15	11/17/2009	4/14/2010	KLY Development
6511 S Maplewood Avenue	2		\$258,353	Chicago Lawn	15	11/20/2009	6/16/2010	Vesta Property Development
7217 S Ellis Avenue	2		\$253,000	\$253,000 Greater Grand Crossing	5	9/29/2009	5/12/2010	Revere Properties
6348 S Campbell	2	\$14,850		Chicago Lawn	15	7/15/2010		
1550 S Sawyer	2	\$27,225		North Lawndale	24	7/27/2010		
6214 S Indiana	2	\$24,750		Washington Park	20	9/23/2010		
3328 W 65th Street	1	\$44,551		Chicago Lawn	15	9/29/2010		
1007 N Ridgeway	2	\$15,000		Humboldt Park	15	9/24/2010		
3454 W Marquette Road	2	\$60,230		Chicago Lawn	27	9/30/2010		
3412 W Walnut	2		\$248,000	East Garfield Park	28	9/25/2009	4/27/2010	Community Male Empowerment Project
								Latin United Community
	1		1					Housing Association
341/ W Hirsch	-		\$233,471	\$233,471 Humboldt Park		11/17/2009	8/24/2010	(LUCHA)
								Latin United Community
3518 W Lemoyne			\$245,114	Humboldt Park		10/15/2009	8/24/2010	Housing Association (LUCHA)
220-222 S Lotus	4		\$290,000	Austin		11/6/2009	8/31/2010	Avalon Investments
1014 W 50-d Ct	r		000		į			Sherman Park LLC (New
7835 S Ada	2		\$328,000 New City	\$320,000 New Ciry	12	10,67,000	8/2//2010	West)
1649 S Trumbull	- ~		\$295,000	North Lawadala	//	12/20/2009	8/30/2010	New Pisgah
6966 S Woodlawn				Greater Grand Crossing	7 2	0/22/2007	5/19/2010	Princip Ground
SF Subtotal	102	\$1,547,726	\$5,956,029		)	// / / /	2/ 2/ 2/ /2	versie i lobernes
7543-45 S Phillips	7	\$178,200		South Shore	7	3/30/2010		
5520 S Prairie Avenue	18	\$267,300	the second control of	Washington Park	20	2/19/2010		
6015-31 S Indiana Avenue	46	\$1,100,000	\$4,837,466	\$4,837,466 Washington Park	20	1/29/2010	8/31/2010	Ironwood Court, LLC (Brinshore)
4800-14 S Calumet Avenue	21	\$445,500		Grand Boulevard	3	6/4/2010		
5923-39 S Wabash Avenue	48	\$950,000		Washington Park	20	4/30/2010		
12013-15 \$ Eggleston	12	\$20,000		West Pullman	34	6/30/2010		
9100 S Burley	7	\$80,000		South Chicago	10	8/26/2010		

Chicago Neighborhood Stabilization Program Activity January 1- September 30, 2010

					\$13,997,954	\$4,870,876	283	NSP 10' TOTAL
					\$8,041,925	\$3,323,150	181	MF Subtotal
Preservation of Affordable Housing (POAH)	8/12/2010	11/17/2009	20	\$1,649,467 Washington Park	\$1,649,467		10	5615 S Prairie
Preservation of Attordable Housing (POAH)	7/15/2010	11/6/2009	20	\$1,554,992 Washington Park	\$1,554,992		12	6456 S Maryland
		9/13/2010	29	Austin		\$282,150	22	347-51 S Central Avenue
Developer	to Developer	Closed	Ward	Community Area	Cost	of units   Acquisition Price	of units	Address
	Transferred	Acquisition			Redevelopment		Number	
	Date	Date						

\* The rehab amount for these units was not counted in the fourth quarter of 2009. Instead, these amounts were counted in the first quarter of 2010.

Note: The Acquisition amount is counted in the quarter in which the acquisition closes. The Rehab amount is counted in the quarter in which the property is transferred to the developer. We adjust the rehab line to ensure that units counted in the acquisition line are not double-counted in the rehab line.

### Department of Community Development Density Bonus through 9/30/2010

Property Address	Developer	Plan Commission Approval	Туре	Projected Payment	Cash Received	Affordable
			<del></del>			
126 N. Des Plaines / 659 W. Randolph	Mesirow Stein Development Services	10/6/2006	units	N/A Units	LOC \$726,756.80	24
2 W. Erie, Dana Hotel	Dana Hotel, LLC		payment	\$335,400.00	\$335,400.00	
70 P 10 F	Ten East Delaware, LLC, the Prime Group, Inc.,					
10 East Delaware 60 E. Monroe	It's Manager	Jun-06	payment	\$2,376,420.00	\$2,376,420.00	
	Mesa Development	5/1/2005	payment	\$1,325,303.00	\$1,325,303.00	
111 W. Illinois	The Alter Group	As of Right	payment	\$922,420.00	\$922,420.00	
123 S. Green, The Emerald B	Greek Town Residential Partners LLC, 4104 N. Harlem, 60634	7/21/2006	payment	\$285,600.00	\$285,600.00	
125 S. Green, The Emerald A	Greek Town Residential Partners LLC, 4104 N. Harlem, 60634	7/21/2006	payment	\$224,400.00	\$224,400.00	
151 N. State Street (MOMO)	Smithfield Properties, LLC	7/1/2005	payment	\$299,000.00	\$299,000.00	
160 E. Illinois	Orange Blue RHA	As of Right	payment	\$639,828.00	\$639,828.00	
301-325 W. Ohio (Bowne)	Woodlawn Development LLC (Metropolitan Real Estate)	5/19/2005	payment	\$1,216,860.00	\$1,216,860.00	
550 N. St. Clair Street	Sutherland Pearsall Dev. Corp.	As of Right	payment	\$373,180.00	\$373,180.00	
600 N. Fairbanks Ct	Schatz Development, 610 N. Foirbanks	7/1/2005	payment	\$580,880.00	\$580,880.00	
611 S. Wells	TR Harrison, LLC	As of Right	payment	\$22,734.50	\$22,734,50	
642 S. Clark	Smithfield Properties, LLC	As of Right	payment	\$225,965.00	\$225,965.00	
1001 W. VanBuren	Smithfield Properties, LLC	6/1/2005	payment	\$87,451.81	\$87,451.81	
1255 S. State	13th&State LLC	5/1/2005	pdyment	\$247,254.00	\$247,254.00	
1400-16 S. Michigan	1400 S Michigan LLC	12/1/2005	payment	\$432,316.80	\$432,316.80	
1454-56 S. Michigan	Sedgwick Properties Deve. Corp	5/19/2005	payment	\$322,371,25	\$322,371.25	
1555 S. Wabash Avenue	Nine West Realty, 1300 Paulina St., 3rd FI 60608	As of Right	payment	\$127,144.80	\$127,144.80	
1720 S. Michigon Avenue	1712THC,LLC by CK2 Development LLC	11/1/2005	poyment	\$915,631.20	\$915,631.20	
2131 S. Michigan Ave/2138 S Indiana	Michigan-Indiana LLC by Chieftain Const.,	11/1/2005	payment	\$614,451.60	\$614,451.60	
2100 S. Indiana	Avalon Development Group, LLC	Sep-06	payment	\$285,451.00	\$285,451.00	
205-15 W. Washington	Jupiter Realty Corporation	3/16/2006	payment	\$420,305.60	\$420,305.60	
212-232 E. Erie, 217-35 W. Huron (Flair			1-6	1,121,222		
ower)	Newport Builders, Inc.	12/1/2005	payment	\$2,250,415.00	\$2,250,415.00	
161 W. Kinzie	Lynd Development	Not required	payment	\$1,211,280.00	\$1,211,280.00	
I-5 W. Walton / 2 W. Delware (Scottish Rite	1, , , , , ,					
Walton on the Park)	The Enterprise Companies 210-218 W. Lake LLC, 920 York Rd., #320.	Not required	payment	\$2,698,385.00	\$2,698,385.00	
200-218 W. Lake St/206 N. Wells St.	Hinsdale IL 60521	May-07		\$1,439,416.80	£1 490 414 90	
18 E Erie	NM Project Company, LLC	Not required	payment	\$1,990,686.72	\$1,439,416.80 \$1,990,686.72	
518-630 W. Washington/101-121 N. Des		1101100	payment	#1,770,000.7Z	\$1,770,000.72	
flaines	The Cornerstone Group 70, LLC	12/1/2005	payment	\$540,630.00		
50 N. Jefferson ( Randolph Hotel)	Atira Hotels/JHM Hotels		payment	\$474,621.19		
50 E. Ontario	Monaco Development	5/19/2005	payment	\$3,880,870.40		
71 N. Wabash/73 E. Lake Street	M&R Development, LLC	8/21/2008	payment	\$1,440,384.00		
1-67 E Van Buren/401-419 S Wabash						
Buckingham-Wabash II)	Buckingham/Wabash LLC	6/18/2009	payment	\$2,026,879.20		Cótharana e Mailte e a consumera mai

	DENSITY BONUS:	PROJECTS ON HOLD				
Property Address	Developer	Plan Commission Approval	Туре	Projected Payment	Cash Received	Number of Affordable Units
2346-56 S. Wabash	Dave Dubin	3/17/2005	units	N/A Units		10
400 N. Lake Shore Drive (The Spire)	Shelborne North Water Street LP	4/19/2007	payment	\$5,700,300.00		
1327 S. Wabash (Glashaus)	Wabash Street, LLC, c/o Fiedmont Development, 327 S. Sangamon, 60607	7/5/2006	payment	\$412,351.00		
212-232 W Illinois St., 501-511 N. Franklin S	JDL Acquisitions, LLC, 908 N. Halsted, Chicago	Aug-08	payment	\$2,654,166.00		
535 N. St. Clair	Sutherland Pearsall Dev. Corp.	6/1/2006	payment	\$3,595,112.35		
1-15 E. Superior	1 E. Superior, LLC	2/1/2006	payment	\$940,960.00		
501 N Clark 55-75 W Grand					***** **	
54-74 W Illinois	Boyce II, LLC	11/19/2009	payment	\$2,920,843.80	į	
Total				\$16 700 700 IS		

	DENSITY BONUS	: CANCELED PROJECTS			
Property Address	Developer	Plan Commission Approval	Туре	Projected Payment	date canceled
100-106 S Sangamon, 933-943 W Monroe St	Campus Condominiums, LLC		payment	\$243,617	October-06
301-319 S. Sangamon Street / 925 W.					
Jackson	Heidner Properties	August-06	units	N/A Units	March-10
501-517 W. Huron; 658-678 N. Kingsbury;					**************************************
500-502 W. Erie (Park Kingsbury)	501 Huron Building Corporation	June-06	payment	\$853,320	August-07
8 East Huron	8 E. Huron Associates	November-06	payment	\$153,162	Apr-08
680 N. Rush (F/K/A 65 East Huron) (Canyon					
Ranch)	Huron-Rush, LLC	December-05	payment	\$1,550,239	June-08
2100 S. Prairie Avenue	2100 S. Prairie, LLC	As of Right	payment	\$129,730	August-08
251 E. Ohio / 540 N. Fairbanks	Fairbanks Development Associates, LLC	January-07		\$1,042,945	October-08

# Chicago Department of Community Development Committments to the Chicago Housing Authority Plan for Transformation Historic Report for the Period of January 1, 2000 through September 30, 2010

Year	Close Date	CHA Development	Rental Development	Address	Ward		Rental Unit Type*		
Approved						CHA (Public Hsg.)	Affordable	Market Rate	Total
1999	12/23/1999	Robert Taylor	Langston Offsite I	scattered sites	3	29	53	34	116
2000	12/21/2000	Robert Taylor	Quincy Offsite II	scattered sites	3	27	54	26	107
2000	11/15/2000	Cabrini-Green	North Town Village I	1311 N. Halsted Street	27		39	38	116
2001	11/30/2001	Cabrini-Green	Renaissance North	551 W North Avenue	43		12	29	59
2002	6/4/2003	Washington Park	St. Edmunds Meadows	6217 S. Calumet Ave.	20	<b>7</b> l	31	11	56
2002	12/22/2003	Stateway Gardens	Pershing Court- Phase I Off-site	scattered sites	3		53	0	80
2002	8/27/2003	Rockwell Gardens	Rockwell Gardens I A Off-Site	2425 West Adams Street	2	71	81	10	42
2002	3/21/2001	Cabrini-Green	North Town Village II	1311 N. Halsted Street	27	40	0	0	40
2002	11/6/2002	Hilliard Homes	Hilliard Homes Phase I	2031 S. Clark Street	3		174	0	327
2002	12/24/2002	Henry Horner	West Haven- Phase II A-1	100 N. Hermitage Avenue	27		31	37	155
2003	3/30/2004	Madden Wells	Oakwood Shores Phase 1A	3867 S. Ellis Avenue	4	63	52	48	163
2003	9/10/2004	ABLA	Roosevelt Square   Rental	1222 W. Roosevelt Road	2		26	0	181
2003	4/1/2004	Robert Taylor	Mahalia Place C1 - Off Site	9141-9177 S. Chicago Avenue	3		44	12	110
2003	4/6/2007	Lakefront	Lake Park Crescent - Phase   A	1061 E. 41st Place	4		0	0	13
2004	7/8/2005	Madden Wells	Oakwood Shores I B Rental	3867 S. Ellis Avenue	4		52	47	162
2004	12/29/2005	Rockwell Gardens	Jackson Square West End- Rockwell I B	2433 W. Adams Street	2		35	0	92
2005	8/12/2004	Drexel	Jazz on the Boulevard	4162 S. Drexei Boulevard	4		ó	0	39
2005	12/30/2004	Henry Horner	Midrise Phase IIA - 2	100 N. Hermitage Avenue	27		0	0	34
2005	5/13/2005	Hilliard Homes	Hilliard Homes Phase II	2031 S. Clark Street	3	152	175	0	327
2005	7/14/2006	North Lawndale	Fountain View Apartments	3718 W. Douglas Boulevard	24		26	5	45
2005	4/25/2006	Robert Taylor	Hansberry Square- 1A Rental (on-site)	4016 S. State Street	3		89	30	181
2005	11/30/2005	Stateway Gardens	Park Boulevard Phase B	3506 S. State Street	3		0	0	54
2006	10/13/2006	Cabrini-Green	Parkside Phase 1A Condo	1152-2 N. Cleveland Avenue	27		0	0	72
2006	10/31/2006	Henry Horner	Westhaven - Phase 2B Rental	100 N. Hermitage Avenue	27		27	30	127
2006	7/20/2007	ABLA	Roosevelt Square 2 Rental	1222 W. Roosevelt Road	2		55	2	177
2006	8/15/2007	Cabrini-Green	Parkside Phase 18 Rental	1152-2 N. Cleveland Avenue	27		48	28	111
2007	12/10/2007	Robert Taylor	Coleman Place - Taylor C2 Off-site	scattered sites	3.		43	23	118
2007	12/20/2007	Madden Wells	Oakwood Shores 2A	3867 S. Ellis Avenue	4		61	57	199
2008	7/17/2008	Britton Budd	Britton Budd Senior Apartments	501 W. Surf	44		0		173
2008	12/24/2008		Westhaven Park Phase IIC	100 N. Hermitage Avenue	27	46	32	14	36
2008	7/30/2009	Robert Taylor	Legends South Phase A2 Rental	4016 S. State Street	3		50	28	138
2009	7/16/2009	Madden Wells	Oakwood Shores Phase 2B(ONE)	3867 S. Ellis Avenue	4		26	20	75
2009	12/14/2009	Kenmore Gardens	Kenmore Senior Apartments	5040 N. Kenmore Ave.	48		0	1	100
2010	guibned [	Madden Wells	Oakwood Shores Terrace Medical Center	3753 -3755 South Cottage Grove	4		17	12	48
2010	0/30/2010	Cabrini-Green	Parkside 2A Rental	544 W Oak Street	27		53	20	112
2010	7/30/2010	Edgewater	Pomeroy	5650 N. Kenmore Ave.	48	104	0	1	105
2010	8/26/2010	Rockwell Gardens	West End Phase II Rental	224 South Campbell	2	65	33	14	112
2010	9/8/2010	Lawndale Complex	Park Douglas	2719 W Roosevelt Rd	28	09	49	28	137
2010	9/29/2010	Madden Wells	Oakwood Shores 202 Senior	3750 South Cottage Grove	4	59	10	4	73
					TOTAL		1,486	910	4,468

Figures do not represent the totality of public housing, affordable, or market rate rental units created under the Plan for Transformation, only those rental units in which the City of Chicago has invested. For a complete report on progress on all developments in support of the Chicago Housing Authorities Plan for Transformation please call the Chicago Housing Authority at 312-786-6602 or go to http://www.thecha.org/pages/annual\_plans\_reports\_resident\_policies/40.php.

TABLE FOR INCOME LIMITS (EFFECTIVE APRIL 17, 2010)

Household Size	10% Area Median Income	15% Area Median Income	20% Area Median Income	30% Area Median Income (HUD Extremely Low Income Limit)	50% Area Median Income (HUD Very Low Income Limit)	60% Area Median Income	65% Area Median Income	80% Area Median Income (HUD Low Income Limit)	90% Area Median Income	95% Area Median Income	100% Area Median Income	115% Area Median Income	120% Area Median Income	140% Area Median Income
l person	5,260	7,890	10,520	15,800	26,300	31,560	34.190	42 100	07.340	070.0%	90 / 64	00, 0,		
2 persons	6.010	9015	12.020	19.050	00000	0,0,0		2001	010/11	47,770	32,600	60,490	021,80	/3,640
		2127	77,77	0000	oco'oc	30,000	37,065	48,100	54,090	57,095	60,100	69,115	72,120	84,140
3 persons	6,760	10,140	13,520	20,300	33,800	40,560	43,940	54,100	60,840	64,220	67.600	77.740	81 120	04 640
4 persons	7,510	11,265	15,020	22,550	37,550	45,060	48,815	90,109	67.590	71.345	75 100	84.245	001.00	010,17
5 persons	8,120	12,180	16,240	24,400	40,600	48.720	52.780	64 950	72.080	77 140	01,000	505,00	70,120	103,140
6 persons	8,720	13,080	17,440	26,200	43,600	52.320	56.680	69 950	78.480	62 640	007,10	73,380	97,440	113,680
7 persons	9,320	13,980	18,640	28,000	46,600	55.920	60.580	74 550	00±/0/	07,040	007,70	087,001	104,640	72,080
8 persons	9,920	14,880	19,840	29,800	49,600	59,520	64.480	79.350	80 280	040,040	002,200	107,180	111,840	130,480
9 persons	10,514	15,771	21,028	31,570	52,570	63.084	68.341	84 140	94 494	000 00	07,277	100 011	119,040	138,880
10 persons	11,115	16,672	22,230	33,374	55,574	689'99	72,246	88.948	100 033	105 501	111 148	107 000	127 278	147,196
									20,001	100,001	041,111	079'/7	33,378	/09/551

Income limits are based on the Chicago-Naperville-Joliet, IL HUD Metro FMR Area (HMFA) median family income of \$75,100 as adjusted by HUD Effective until superseded.

April 17, 2010
Income limits for 30%, 50%, 80% as published by HUD.

Income limits for all other income levels extrapolated per HUD methodology (PDR 2008-02), using the very low income limit (50% AMI) as a starting point for calculating other income limits.

Income limits for 9-person household calculcated by multiplying the 4-person limit by 140%. Income limits for 10-person household calculated by multiplying the 4-person limit by 148%.

### Page 1 of 4

# CITY OF CHICAGO MAXIMUM AFFORDABLE MONTHLY RENTS 2010 Maximum Monthly Gross Rents (maximum rents when tenants pay no utilities/landlord pays all utilities):

HUD Fair Market Rent*	\$781	\$894	\$1 004	\$1 227	\$1387	\$1,595
100%	\$1,315	\$1.409	\$1,690	\$1 954	\$2.180	\$2,405
80%	\$1,053	\$1.128	\$1.353	\$1.563	\$1 749	\$1,924
*%59	\$838	\$899	\$1,081	\$1,240	\$1,364	\$1,486
<u>%09</u>	\$789	\$845	\$1,014	\$1,172	\$1,308	\$1,443
20%*	099\$	\$706	\$848	\$980	\$1,093	\$1,206
30%	\$395	\$423	\$508	\$587	\$655	\$723
20%	\$263	\$282	\$338	\$391	\$436	\$481
15%	\$197	\$211	\$254	\$293	\$327	\$361
10%	\$132	\$141	\$169	\$195	\$218	\$241
Number of Bedrooms	0	-	2	3	4	5

Maximum rents when tenants pay for cooking gas and other electric (not heat);

	Fair	2	7	6	74	22	22	2	7	6	74	22	22
	Morket Rent	\$752	\$857	\$959	\$1,174	\$1,322	\$1,522	\$752	\$857	\$959	\$1,174	\$1,322	\$1,522
	100%	\$1,286	\$1,372	\$1,645	\$1,901	\$2,115	\$2,332	\$1,286	\$1,372	\$1,645	\$1,901	\$2,115	\$2,332
	80%	\$1,024	\$1,091	\$1,308	\$1,510	\$1,684	\$1,851	\$1,024	\$1,091	\$1,308	\$1,510	\$1,684	\$1,851
	<del>65%</del>	\$809	\$862	\$1,036	\$1,187	\$1,299	\$1,413	\$809	\$862	\$1,036	\$1,187	\$1,299	\$1,413
	%09	\$760	\$808	696\$	\$1,119	\$1,243	\$1,370	\$760	\$808	\$96\$	\$1,119	\$1,243	\$1,370
iedi).	20%	\$631	\$669	\$803	\$927	\$1,028	\$1,133	\$631	\$669	\$803	\$927	\$1,028	\$1,133
al eleciric (FO)	30%	\$366	\$386	\$463	\$534	\$590	\$650	\$366	\$386	\$463	\$534	\$590	\$650
ino prim ema	<u>20%</u>	\$234	\$245	\$293	\$338	\$371	\$408	\$234	\$245	\$293	\$338	\$371	\$408
יייים וכו להם כ	<u>15%</u>	\$168	\$174	\$209	\$240	\$262	\$288	\$168	\$174	\$209	\$240	\$262	\$288
message and the state of the st	<u>10%</u>	\$103	\$104	\$124	\$142	\$153	\$168	\$103	\$104	\$124	\$142	\$153	\$168
	Number of Bedrooms	0	-	2	က	4	5	0	1	2	3	4	5
_			ηķη	/M	or/h den part	3ar			A/be yek yek		/əsr	юH	es

## CITY OF CHICAGO MAXIMUM AFFORDABLE MONTHLY RENTS 2010

	1	=I	Т	Τ	Τ	Τ	Τ	Τ	T	T	T	Τ	T
	HUD Fair	Murket ner	\$821	\$913	\$1 117	\$1.250	\$1.439	\$799	\$815	\$00\$	\$1.108	\$1.238	\$1,426
	100%	\$1.260	\$1.336	\$1.599	\$1.844	\$2,043	\$2.249	£1.256	\$1330	\$1.591	\$1.835	\$2.031	\$2,236
	<u>80%</u>	\$998	\$1.055	\$1,262	\$1.453	\$1,612	\$1.768	766\$	\$1.049	\$1.254	\$1,444	\$1,600	\$1,755
	65%	\$783	\$826	\$990	\$1,130	\$1,227	\$1,330	\$779	\$820	\$982	\$1,121	\$1,215	\$1,317
	<del>%09</del>	\$734	\$772	\$923	\$1,062	\$1,171	\$1,287	\$730	\$766	\$915	\$1,053	\$1,159	\$1,274
ır ələctric:	20%	\$605	\$633	\$757	\$870	\$956	\$1,050	\$601	\$627	\$749	\$861	\$944	\$1,037
gas, and ome	30%	\$340	\$350	\$417	\$477	\$518	\$567	\$336	\$344	\$409	\$468	\$506	\$554
inc near, cooking gas, and other electric:	20%	\$208	\$209	\$247	\$281	\$299	\$325	\$204	\$203	\$239	\$272	\$287	\$312
s pay for election	15%	\$142	\$138	\$163	\$183	061\$	\$205	\$138	\$132	\$155	\$174	\$178	\$192
Maximoni Johns Wildin Johns Day 101 Black	10%	\$77	\$68	\$78	\$85	\$81	\$85	\$73	\$62	\$70	\$76	\$69	\$72
	Bedrooms	0	-	2	3	4	5	0	-	2	3	4	5
			Ris Ilku Its		иәр	ap C			/xe	edər quQ	/əsr	юН	θS

			<u>.</u>				.,		,	,			
	HUD Fair	\$713	\$810	\$905	\$1.112	\$1.250	\$1 443	\$709	\$808	4,890	\$1.106	\$1.242	A21.72
	100%	\$1.247	\$1325	\$1.591	\$1,839	\$2,043	\$2.253	\$1.243	\$1.321	\$1585	\$1.833	\$2.035	\$2 244
	80%	\$985	\$1.044	\$1,254	\$1,448	\$1,612	\$1.772	\$981	\$1.040	\$1.248	\$1.442	\$1.604	\$1.763
	65%	\$770	\$815	\$982	\$1,125	\$1,227	\$1,334	\$766	\$811	\$976	\$1,119	\$1,219	\$1.325
	<del>%09</del>	\$721	\$761	\$915	\$1,057	\$1,171	\$1,291	\$717	\$757	\$909	\$1,051	\$1,163	\$1,282
ectric:	20%	\$592	\$622	\$749	\$865	\$956	\$1,054	\$588	\$618	\$743	\$859	\$948	\$1,045
is, and other el	30%	\$327	\$339	\$409	\$472	\$518	\$571	\$323	\$335	\$403	\$466	\$510	\$562
ear, cooking go	20%	\$195	\$198	\$239	\$276	\$299	\$329	\$191	\$194	\$233	\$270	\$291	\$320
s pay lot gas n	15%	\$129	\$127	\$155	\$178	\$190	\$209	\$125	\$123	\$149	\$172	\$182	\$200
making in lettis when lettains pay for gas near, cooking gas, and other electric:	<u>%01</u>	\$64	\$57	\$70	\$80	\$81	\$89	\$60	\$53	\$64	\$74	\$73	08\$
ייייייייייייייייייייייייייייייייייייייי	Number of Bedrooms	0	-	2	3	4	5	0		2	3	4	5
			ılko	P/√		ean	- 1		/xə	quQ		noH	
		0	~:₫	۱۰:۱	7/20	yove	15	0	۵/۲	-42i	-+ <del></del> (	]-im	22

### Page 3 of 4

# CITY OF CHICAGO Maximum rents when tenants pay for electric cooking and other electric (not heat):

			- <del></del>		·							
HUD Fair Market Rent	\$749	\$853	\$953	\$1,168	\$1,313	\$1,513	\$749	\$853	\$953	\$1,168	\$1,313	\$1,513
100%	\$1,283	\$1,368	\$1,639	\$1,895	\$2,106	\$2,323	\$1,283	\$1,368	\$1,639	\$1,895	\$2,106	\$2,323
80%	\$1,021	\$1,087	\$1,302	\$1,504	\$1,675	\$1,842	\$1,021	\$1,087	\$1,302	\$1,504	\$1,675	\$1,842
<del>65</del> %	\$806	\$858	\$1,030	\$1,181	\$1,290	\$1,404	\$806	\$858	\$1,030	\$1,181	\$1,290	\$1,404
%09	\$757	\$804	\$963	\$1,113	\$1,234	\$1,361	\$757	\$804	\$963	\$1,113	\$1,234	\$1,361
20%	\$628	\$665	\$797	\$921	\$1,019	\$1,124	\$628	\$665	262\$	\$921	\$1,019	\$1,124
30%	\$363	\$382	\$457	\$528	\$581	\$641	\$363	\$382	\$457	\$528	\$581	\$641
20%	\$231	\$241	\$287	\$332	\$362	\$399	\$231	\$241	\$287	\$332	\$362	\$399
15%	\$165	\$170	\$203	\$234	\$253	\$279	\$165	\$170	\$203	\$234	\$253	\$279
<u>10%</u>	\$100	\$100	\$118	\$136	\$144	\$159	\$100	\$100	\$118	\$136	\$144	\$159
Bedrooms	0		2	က	4	5	0		2	3	4	5
		וןאח	high SWc Tem	uəp	npe			ze vjexv pq\g		/əsr	юН	θÇ

ther electric:	<u>20%</u> 30% 50% 60%	\$237 \$369 \$634 \$763	\$249 \$390 \$673 \$812	\$298 \$468 \$808 \$974 \$1,041	\$345 \$541 \$934 \$1,126 \$1,194	\$379 \$598 \$1,036 \$1,251 \$1,307	\$418 \$660 \$1,143 \$1,380 \$1,423	\$237 \$369 \$634 \$763 \$812	\$249 \$390 \$673 \$812 \$866	\$298 \$468 \$808 \$974 \$1,041	\$345 \$541 \$934 \$1,126 \$1,194	\$379 \$598 \$1,036 \$1,251 \$1,307
ay only for other electric:	15% 20%	\$171 \$237	\$178 \$249	\$214 \$298	\$247 \$345	\$270 \$379	\$298 \$418	\$171 \$237	\$178 \$249	\$214 \$298	\$247 \$345	\$270
Maximum rents when tenants pay only for	Number of 10% Bedrooms	\$106	1 \$108	2 \$129	3 \$149	4 \$161	5 \$178	\$106	1 \$108	2 \$129	3 \$149	\$161

### CITY OF CHICAGO MAXIMUM AFFORDABLE MONTHLY RENTS 2010

Utility allowances per CHA schedule for:	Other electric only (not cooking or heat)	\$26	\$33	\$40	\$46	\$57	\$63	\$26	\$33	\$40	\$46	\$57	\$63	Part of the last o
	Electric cooking & other electric (not heat)	\$32	\$41	\$51	\$59	\$74	\$82	\$32	\$41	\$51	\$59	\$74	\$82	
	Gas heat, cooking gas & other electric	\$68	\$84	66\$	\$115	\$137	\$152	\$72	\$88	\$105	\$121	\$145	\$161	
	Electric heat, cooking gas & other electric	\$55	\$73	\$91	\$110	\$137	\$156	\$59	\$79	\$66	\$119	\$149	\$169	
	Cooking gas & other electric (not heat)	\$29	\$37	\$45	\$53	\$65	\$73	\$29	\$37	\$45	\$53	\$65	\$73	
	Number of Bedrooms	0	1	2	3	4	5	0	1	2	3	4	5	
ľ		Pattents Pattents Pattent					house/Duplex/							
		8.6	& esiЯ rlgiH\notovel∃						Semi-Detached/Row					

NOTE: Gross rent limits for 50% and 65% AMI and the Fair Market Rent are published by HUD. All other rent limits are calculated assuming 1.5 occupants per bedroom and 1 occupant for an apartment with no bedrooms.

\* For HOME-funded developments, rents are the "lesser of" the FMR for the unit size or 30% of the adjusted income of a family whos income equals 65% of the area median. This is known as the "High HOME Rent." In HOME-funded developments with 5 or more units, 20% of the HOME-assisted units must be occupied by very-low income families whose rents do not exceed 30% of the annual income of a family whose income equals 50% of the area median. This is known as the "Low HOME Rent."